

RCA Pre-approved HPMV Routes

Manawatu District

Overview

Legend

× Bridges Not Permitted To Cross

High productivity motor vehicles (HPI/W) Routes

----- Local Road

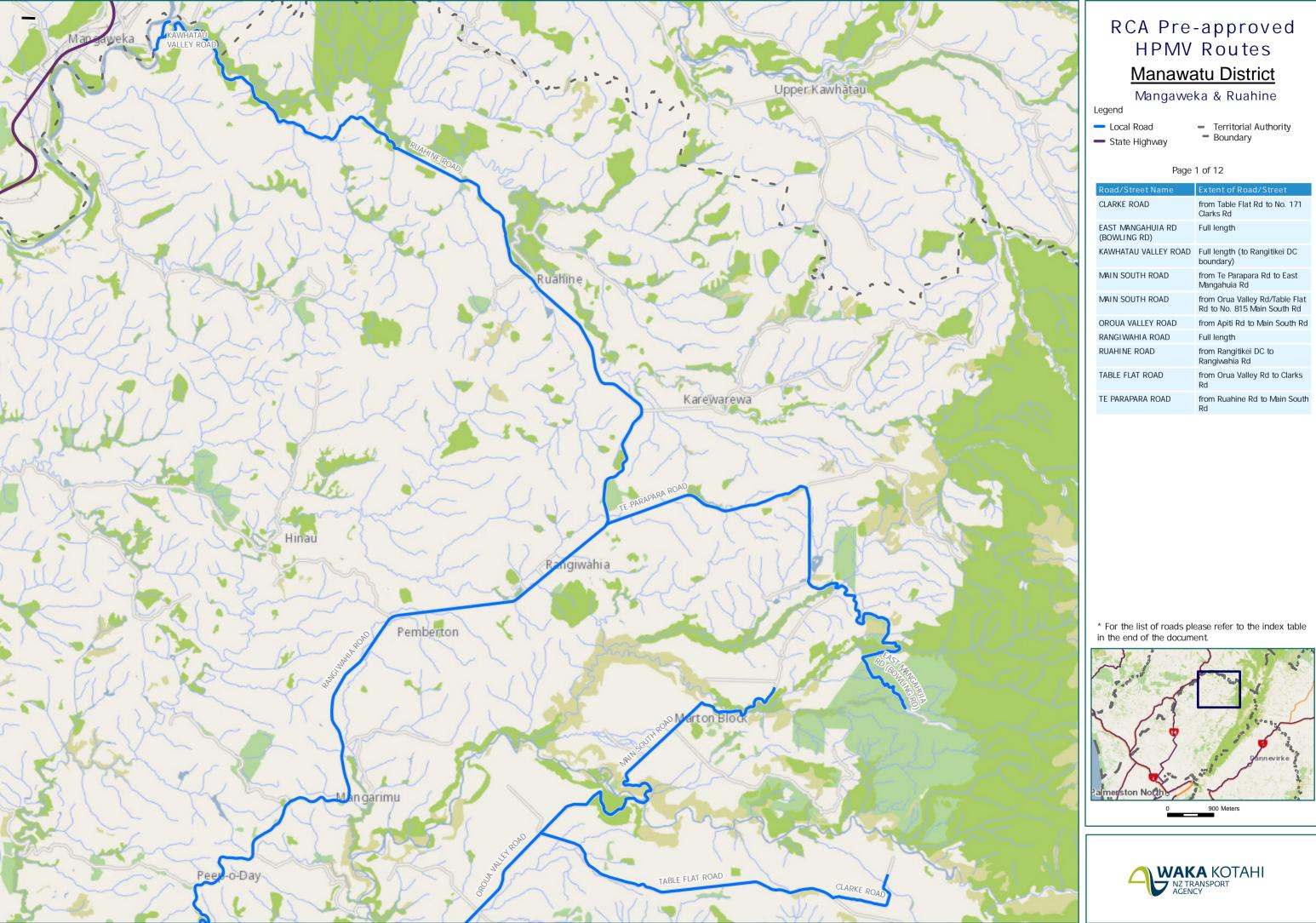
Full High Productivity Motor Vehicle Routes (SH)

- State Highway

Territorial Authority Boundary

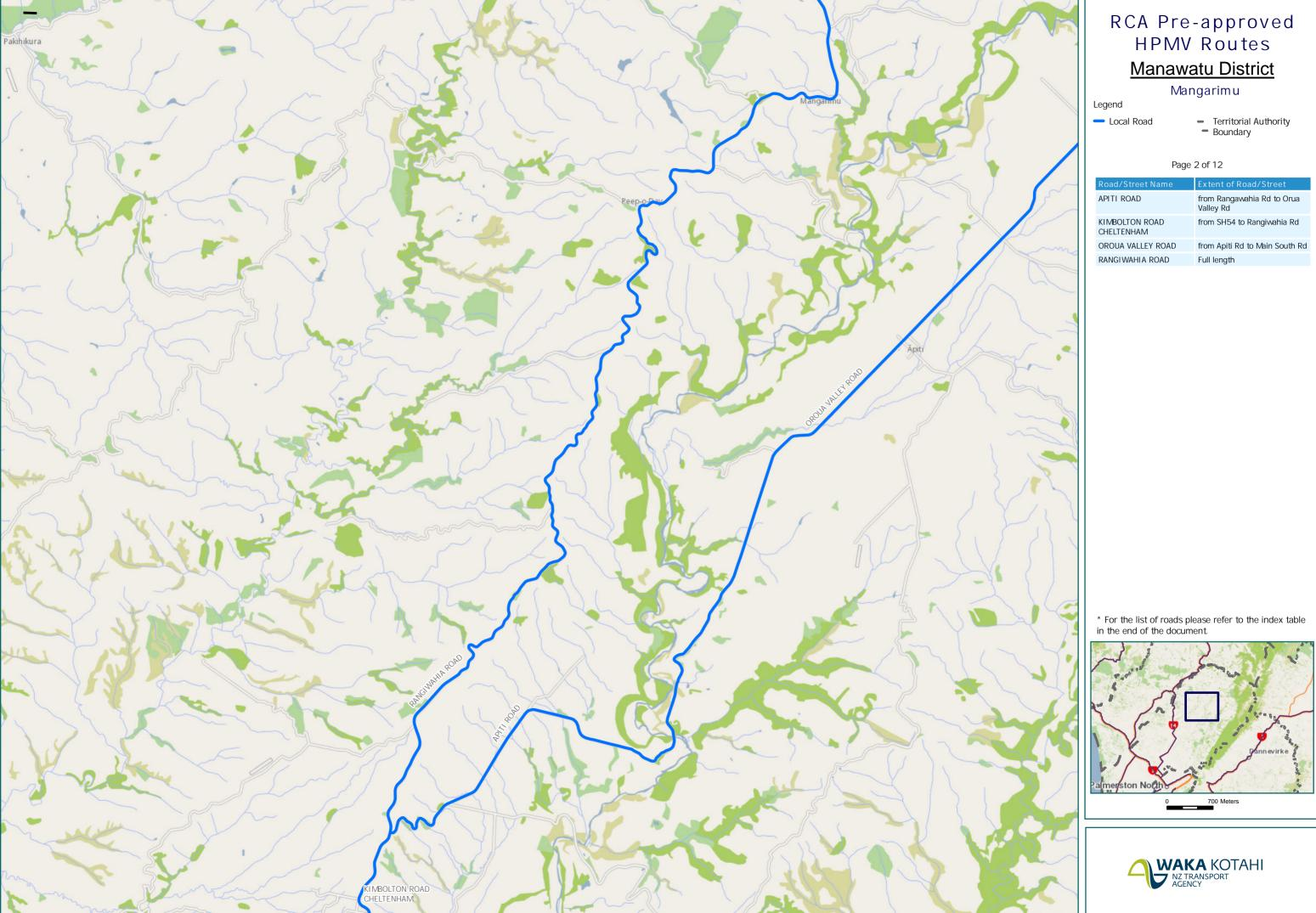




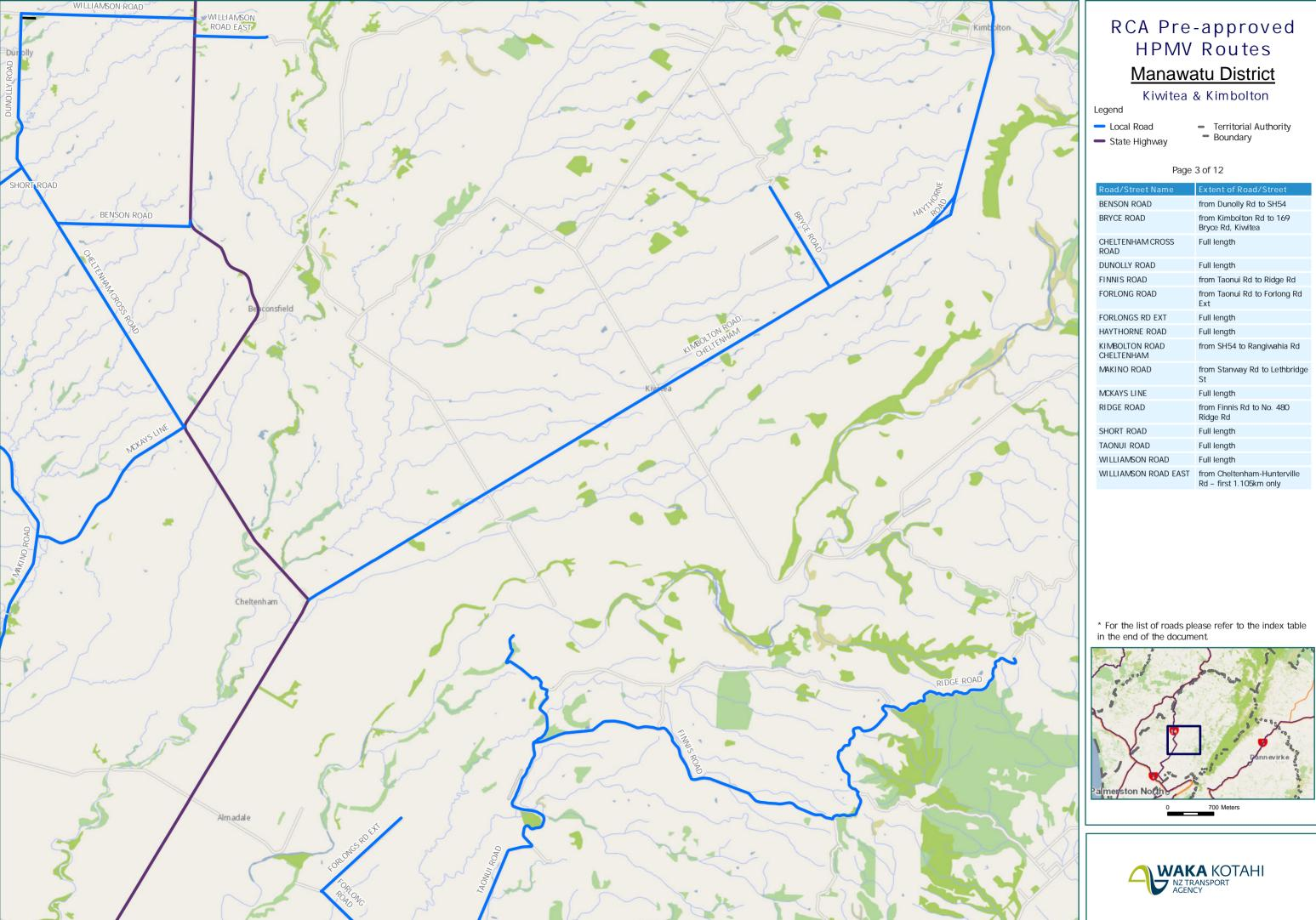


Legend	
-	Local Road
-	State Highway

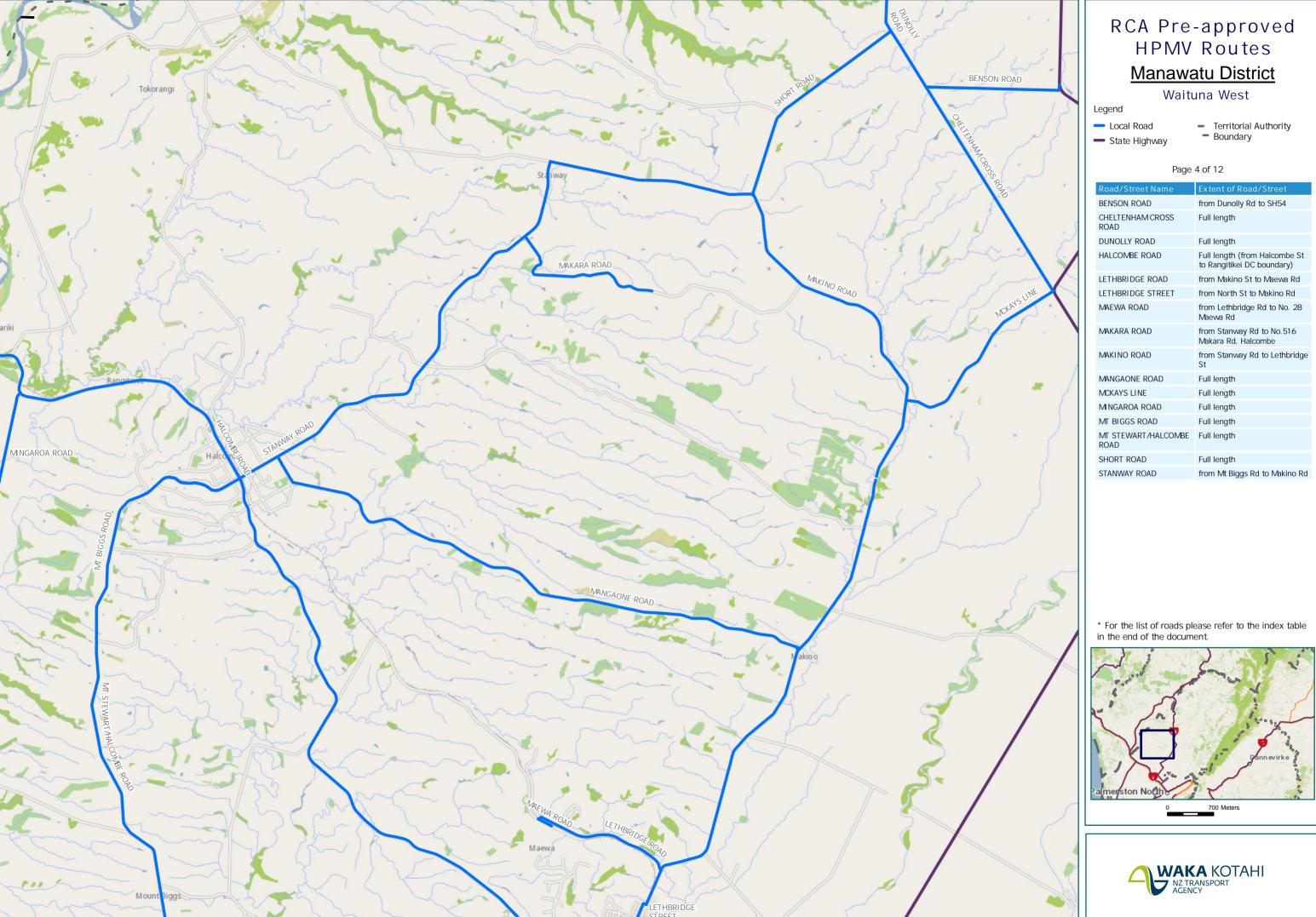
Road/Street Name	Extent of Road/Street
CLARKE ROAD	from Table Flat Rd to No. 171 Clarks Rd
EAST MANGAHUIA RD (BOWLING RD)	Full length
KAWHATAU VALLEY ROAD	Full length (to Rangitikei DC boundary)
MAIN SOUTH ROAD	from Te Parapara Rd to East Mangahuia Rd
MAIN SOUTH ROAD	from Orua Valley Rd/Table Flat Rd to No. 815 Main South Rd
OROUA VALLEY ROAD	from Apiti Rd to Main South Rd
RANGI WAHI A ROAD	Full length
RUAHINE ROAD	from Rangitikei DC to Rangiwahia Rd
TABLE FLAT ROAD	from Orua Valley Rd to Clarks Rd
TE PARAPARA ROAD	from Ruahine Rd to Main South Rd



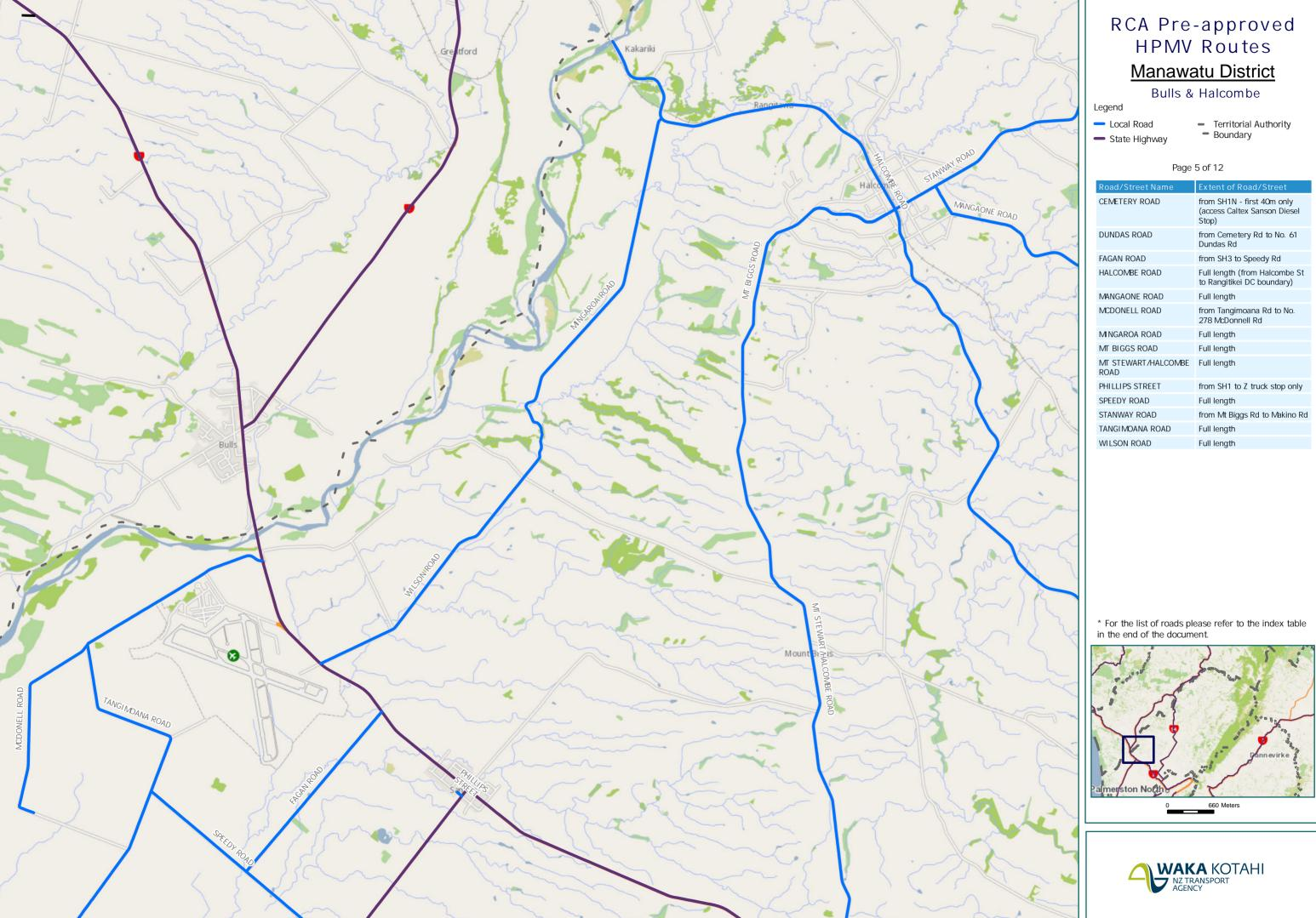
Road/Street Name	Extent of Road/Street
APITI ROAD	from Rangawahia Rd to Orua Valley Rd
KIMBOLTON ROAD CHELTENHAM	from SH54 to Rangiwahia Rd
OROUA VALLEY ROAD	from Apiti Rd to Main South Rd
RANGI WAHI A ROAD	Full length



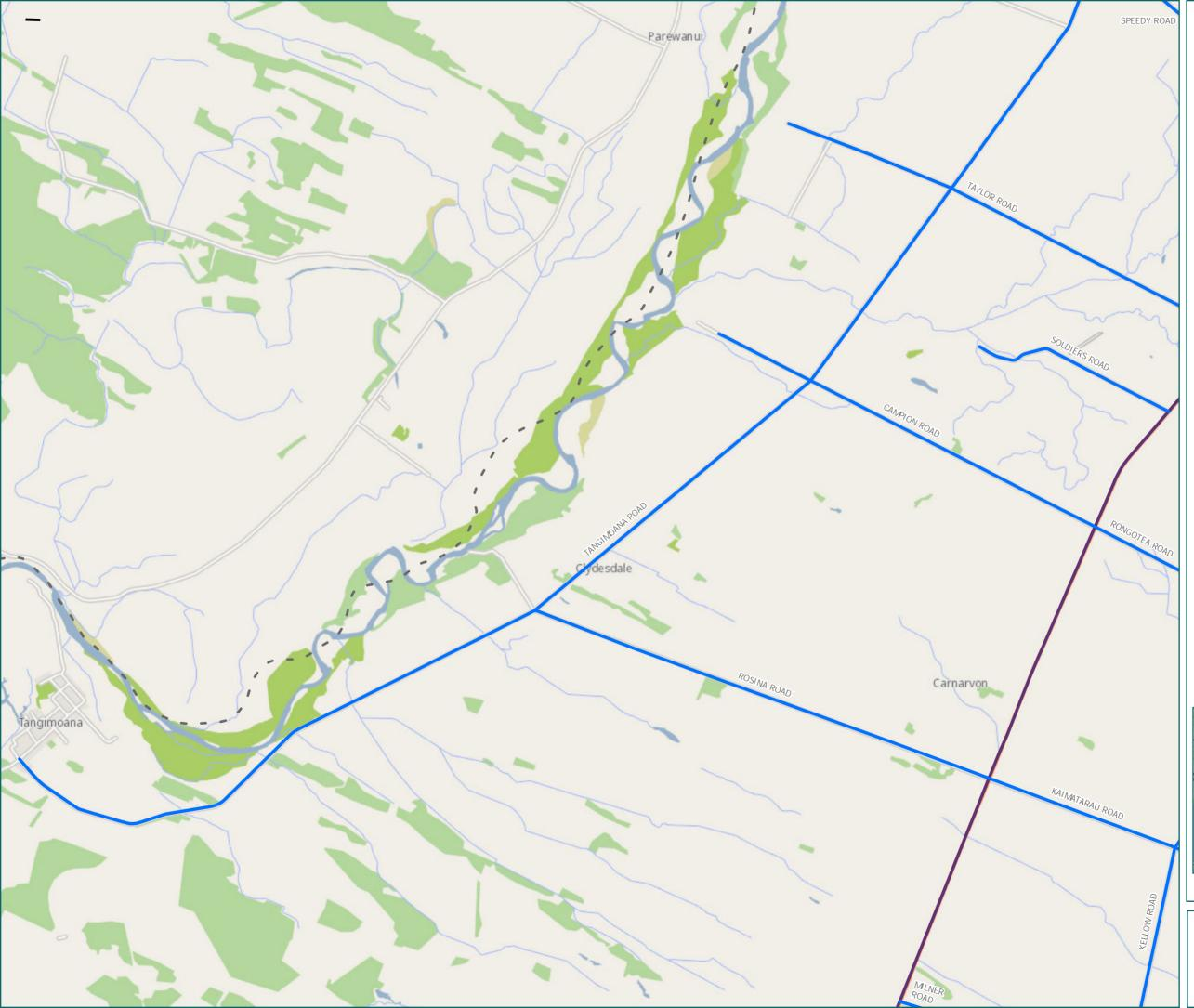
Road/Street Name	Extent of Road/Street
BENSON ROAD	from Dunolly Rd to SH54
BRYCE ROAD	from Kimbolton Rd to 169 Bryce Rd, Kiwitea
CHELTENHAM CROSS ROAD	Full length
DUNOLLY ROAD	Full length
FINNIS ROAD	from Taonui Rd to Ridge Rd
FORLONG ROAD	from Taonui Rd to Forlong Rd Ext
FORLONGS RD EXT	Full length
HAYTHORNE ROAD	Full length
KIMBOLTON ROAD CHELTENHAM	from SH54 to Rangiwahia Rd
MAKINO ROAD	from Stanway Rd to Lethbridge St
MCKAYS LINE	Full length
RIDGE ROAD	from Finnis Rd to No. 480 Ridge Rd
SHORT ROAD	Full length
TAONUI ROAD	Full length
WILLIAN/SON ROAD	Full length
WILLIAMSON ROAD EAST	from Cheltenham-Hunterville Rd – first 1.105km only



Road/Street Name	Extent of Road/Street
BENSON ROAD	from Dunolly Rd to SH54
CHELTENHAM CROSS ROAD	Full length
DUNOLLY ROAD	Full length
HALCOMBE ROAD	Full length (from Halcombe St to Rangitikei DC boundary)
LETHBRIDGE ROAD	from Makino St to Maewa Rd
LETHBRIDGE STREET	from North St to Makino Rd
MAEWA ROAD	from Lethbridge Rd to No. 28 Maewa Rd
Makara Road	from Stanway Rd to No.516 Makara Rd, Halcombe
MAKINO ROAD	from Stanway Rd to Lethbridge St
Mangaone Road	Full length
MCKAYS LINE	Full length
MINGAROA ROAD	Full length
MT BIGGS ROAD	Full length
MT STEWART/HALCOMBE ROAD	Full length
SHORT ROAD	Full length
STANWAY ROAD	from Mt Biggs Rd to Makino Rd



Extent of Road/Street
from SH1N - first 40m only (access Caltex Sanson Diesel Stop)
from Cemetery Rd to No. 61 Dundas Rd
from SH3 to Speedy Rd
Full length (from Halcombe St to Rangitikei DC boundary)
Full length
from Tangimoana Rd to No. 278 McDonnell Rd
Full length
Full length
Full length
from SH1 to Z truck stop only
Full length
from Mt Biggs Rd to Makino Rd
Full length
Full length



RCA Pre-approved HPMV Routes <u>Manawatu District</u>

Tangimoana & Clydesdale

Legend		
-	Local Road	
-	State Highway	

Territorial AuthorityBoundary

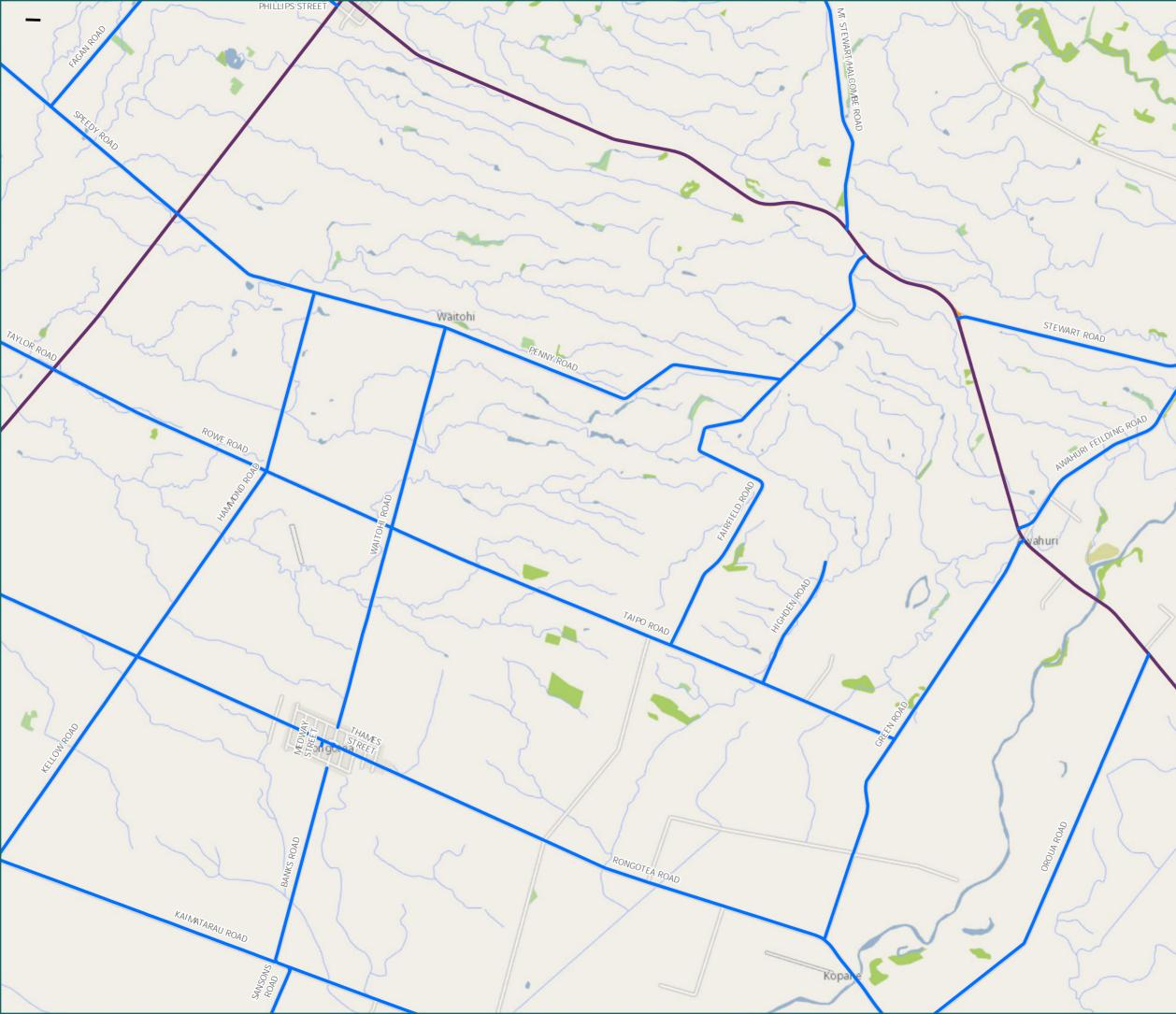
Page 6 of 12

Road/Street Name	Extent of Road/Street
CAMPION ROAD	from SH1N to No. 436 Campion Rd (Rangitikei Aggregates)
KAIMATARAU ROAD	Full length
KELLOW ROAD	Full length
MILNER ROAD	Full length
RONGOTEA ROAD	Full length
ROSINA ROAD	Full length
SOLDIERS ROAD	Full length
SPEEDY ROAD	Full length
TANGI MOANA ROAD	Full length
TAYLOR ROAD	Full length

 * For the list of roads please refer to the index table in the end of the document.









Sanson & Waitohi & Mt Stewart Legend

- Local RoadState Highway
- Territorial Authority
 Boundary

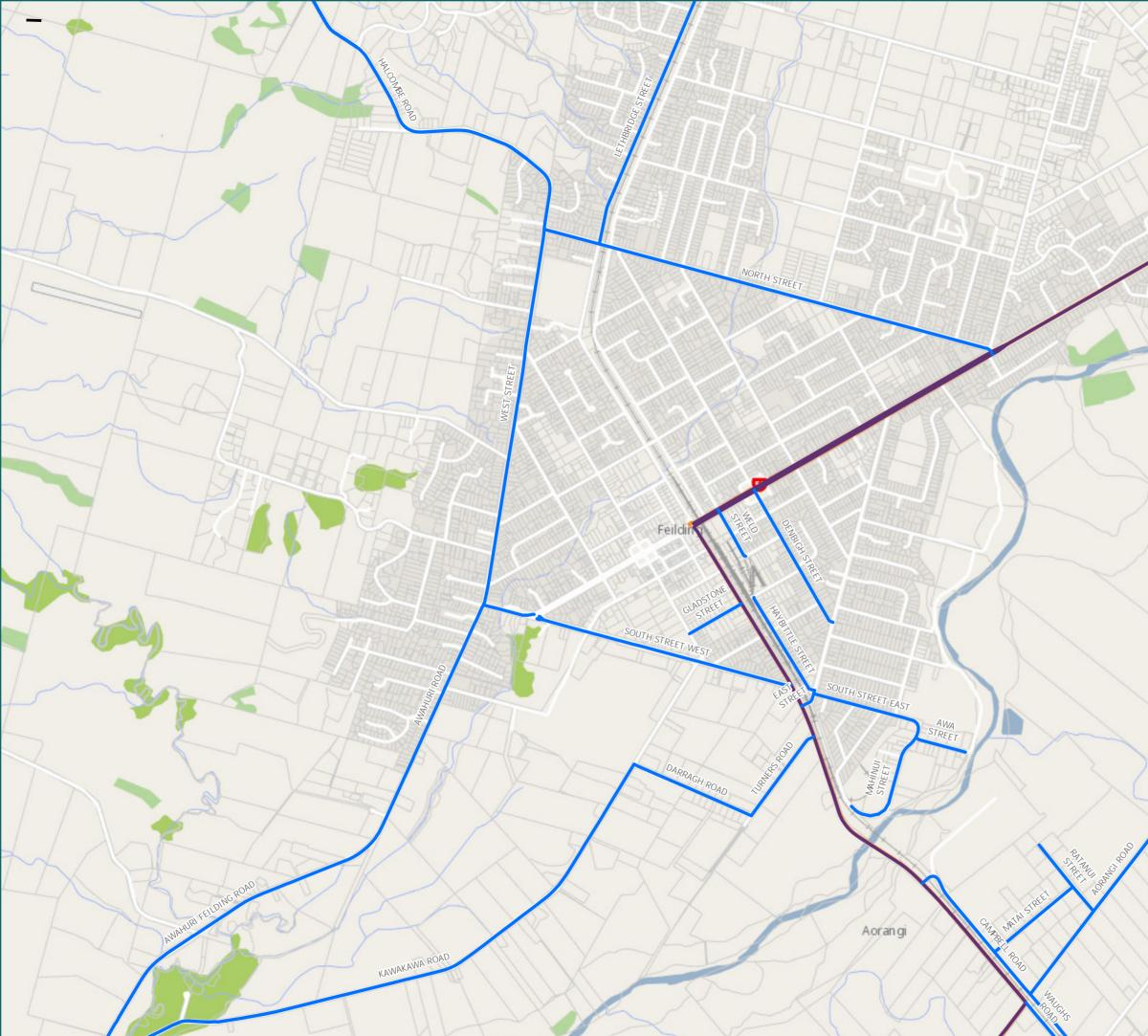
Page 7 of 12


Road/Street Name	Extent of Road/Street
AWAHURI FEILDING ROAD	Full length
BANKS ROAD	Full length
FAGAN ROAD	from SH3 to Speedy Rd
FAIRFIELD ROAD	Full length
GREEN ROAD	from Rongotea Rd to SH3
Hamvond Road	Full length
HIGHDEN ROAD	Full length
Kaimatarau Road	Full length
KELLOW ROAD	Full length
MEDWAY STREET	from Thames St to Ravensdown Rongotea
MT STEWART/HALCOMBE ROAD	Full length
OROUA ROAD	Full length
PENNY ROAD	Full length
PHILLIPS STREET	from SH1 to Z truck stop only
RONGOTEA ROAD	Full length
ROWE ROAD	Full length
SANSONS ROAD	Full length
SPEEDY ROAD	Full length
STEWART ROAD	Full length
TAIPO ROAD	Full length
TAYLOR ROAD	Full length
THAMES STREET	from Rongotea Rd to Rongotea Rd
WAITOHI ROAD	Full length

* For the list of roads please refer to the index table in the end of the document.









RCA Pre-approved HPMV Routes <u>Manawatu District</u>

Feilding

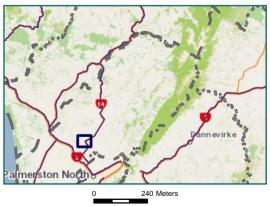
Legend

- Local RoadState Highway
- Territorial Authority
 Boundary

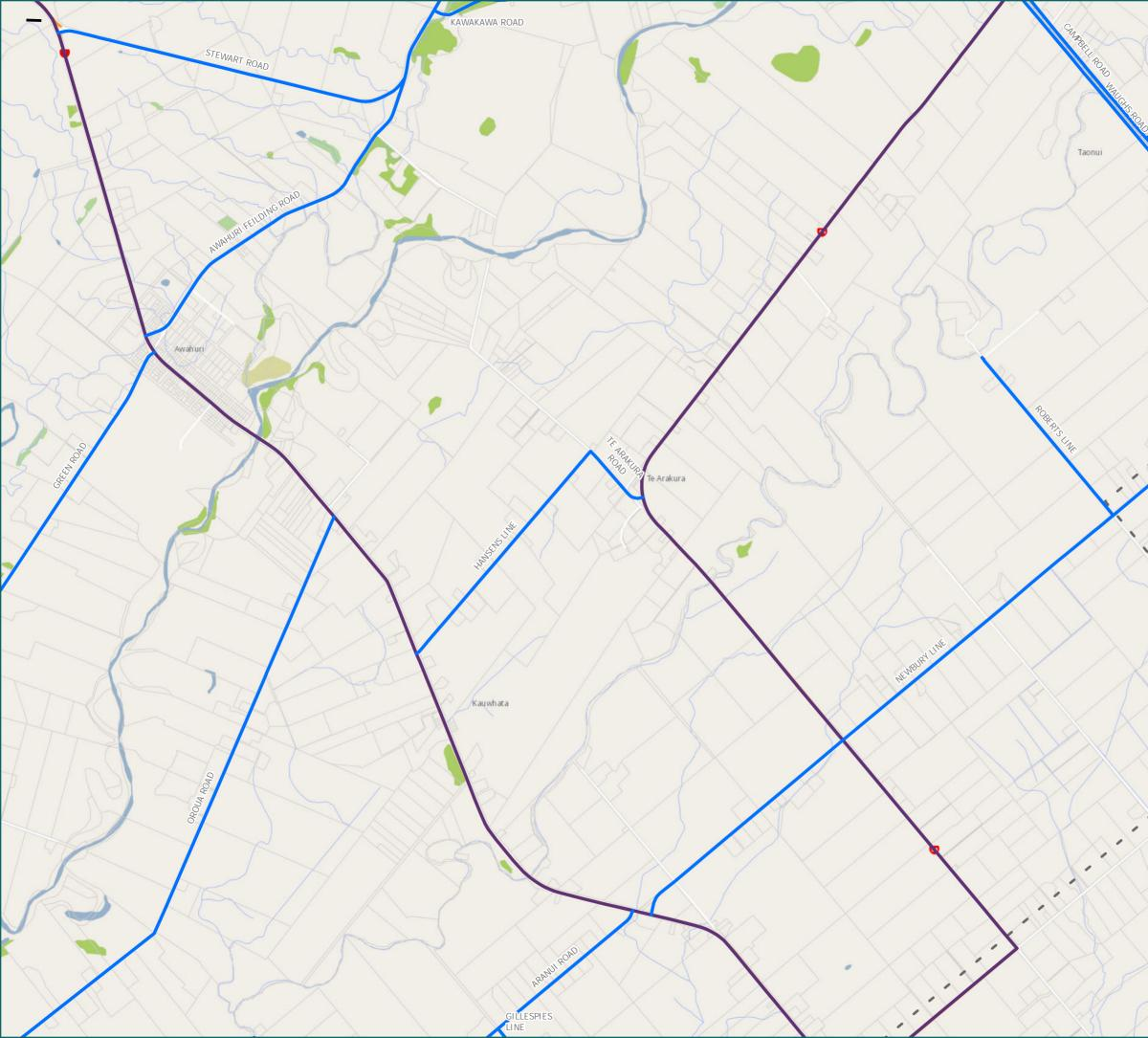
Page 8 of 12

5	
Road/Street Name	Extent of Road/Street
AORANGI ROAD	Full length
AWA STREET	Full length
AWAHURI FEILDING ROAD	Full length
AWAHURI ROAD	Full length
CAMPBELL ROAD	from SH54 to Nannestad Line (Palmerston North CC boundary) - (Do not enter PNCC region via Campbell Road)
DARRAGH ROAD	Full length
DENBIGH STREET	from SH54 to East St
EAST STREET	from SH54 to Haybittle St
GLADSTONE STREET	Full length
HALCOMBE ROAD	Full length (from Halcombe St to Rangitikei DC boundary)
HAYBITTLE STREET	from East St to Gladstone St
KAWAKAWA ROAD	from Awahuri Feilding Rd to Darragh Rd
LETHBRIDGE STREET	from North St to Makino Rd
MAHINUI STREET	from South St to Ravensdown Feilding
MATAI STREET	Full length
NORTH STREET	from West St (Feilding) to SH54
RATANUI STREET	Full length
SOUTH STREET EAST	Full length
SOUTH STREET WEST	Full length
TURNERS ROAD	Full length
WAUGHS ROAD	from SH54 to Newbury Line (Palmerston North CC boundary)
WELD STREET	from SH54 to Eyre St
WEST STREET	Full length

* For the list of roads please refer to the index table in the end of the document.









RCA Pre-approved HPMV Routes <u>Manawatu District</u>

Aorangi & Te Arakura

Legend Local Road State Highway

Territorial Authority
 Boundary

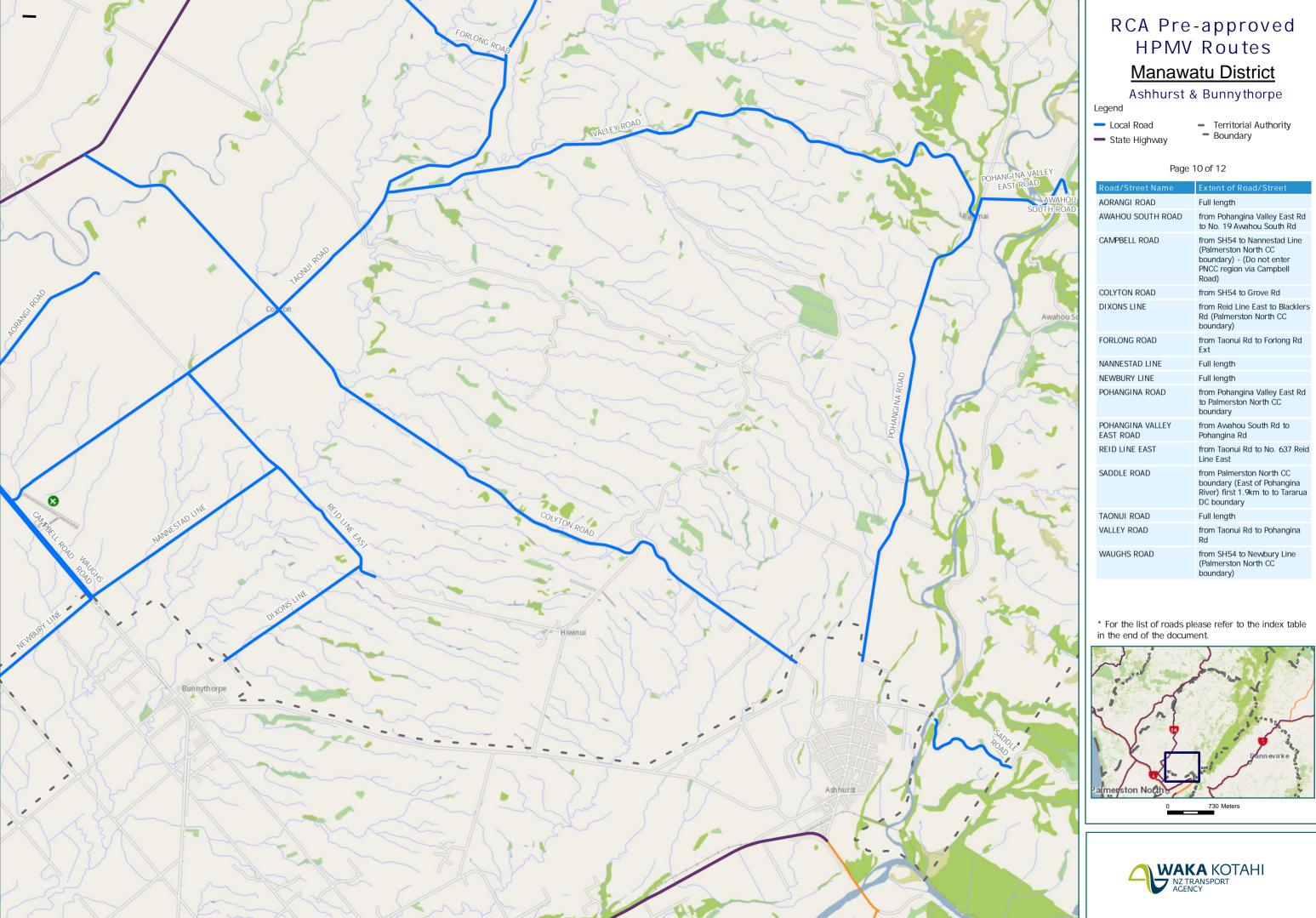
Page 9 of 12

Road/Street Name	Extent of Road/Street
ARANUI ROAD	Full length (from SH3 to Longburn Rongotea Rd)
AWAHURI FEILDING ROAD	Full length
CAMPBELL ROAD	from SH54 to Nannestad Line (Palmerston North CC boundary) - (Do not enter PNCC region via Campbell Road)
GILLESPIES LINE	from Aranui Rd to Palmerston North CC boundary - first 2 kms
GREEN ROAD	from Rongotea Rd to SH3
HANSENS LINE	Full length
KAWAKAWA ROAD	from Awahuri Feilding Rd to Darragh Rd
MCKENZIE SETTLEMENT ROAD	Full length
NEWBURY LINE	Full length
OROUA ROAD	Full length
ROBERTS LINE	from Newbury Line to Roberts Line
STEWART ROAD	Full length
TAONUI ROAD	Full length
TE ARAKURA ROAD	from Hansens Line to SH54
WAUGHS ROAD	from SH54 to Newbury Line (Palmerston North CC boundary)

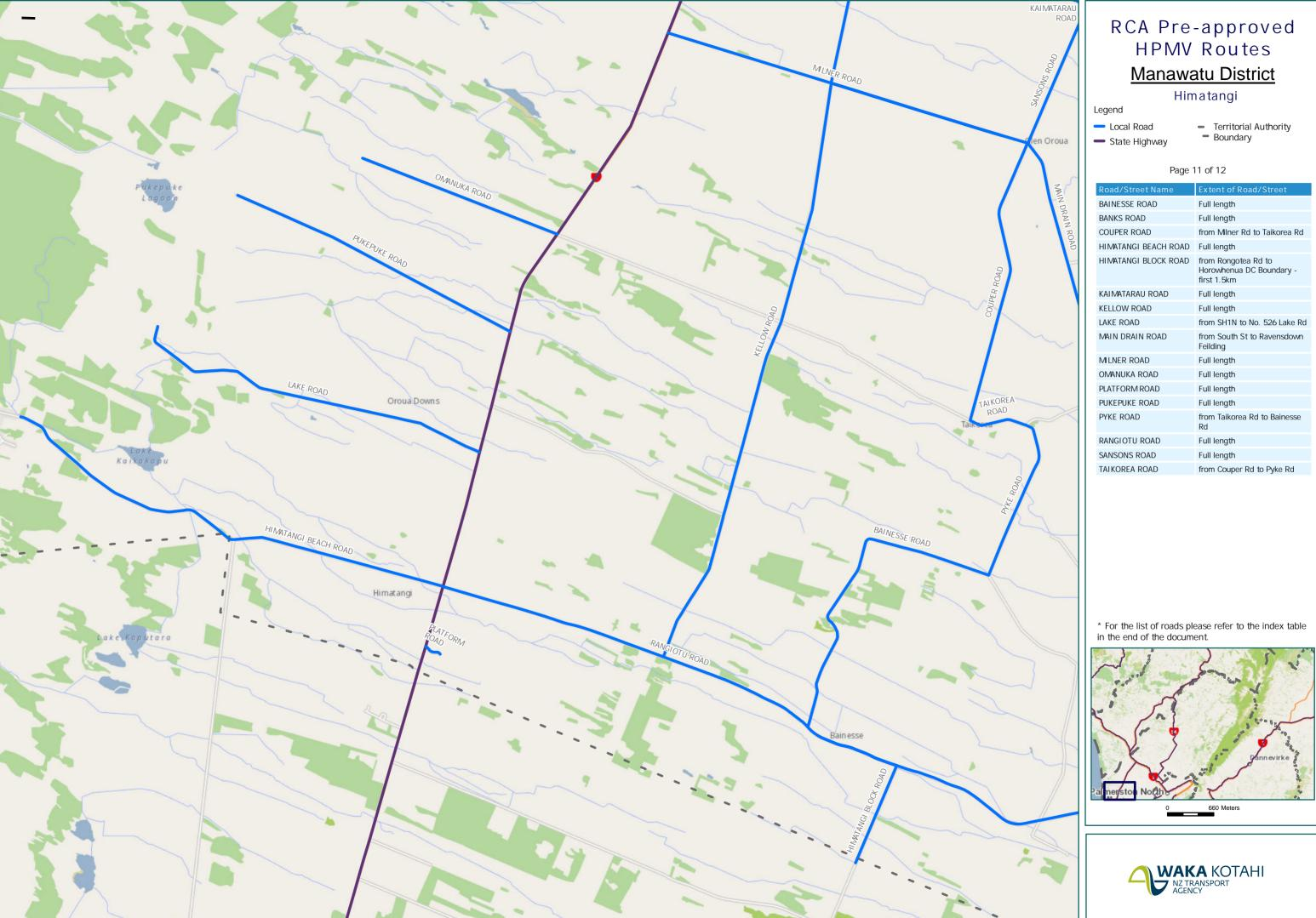
* For the list of roads please refer to the index table in the end of the document.





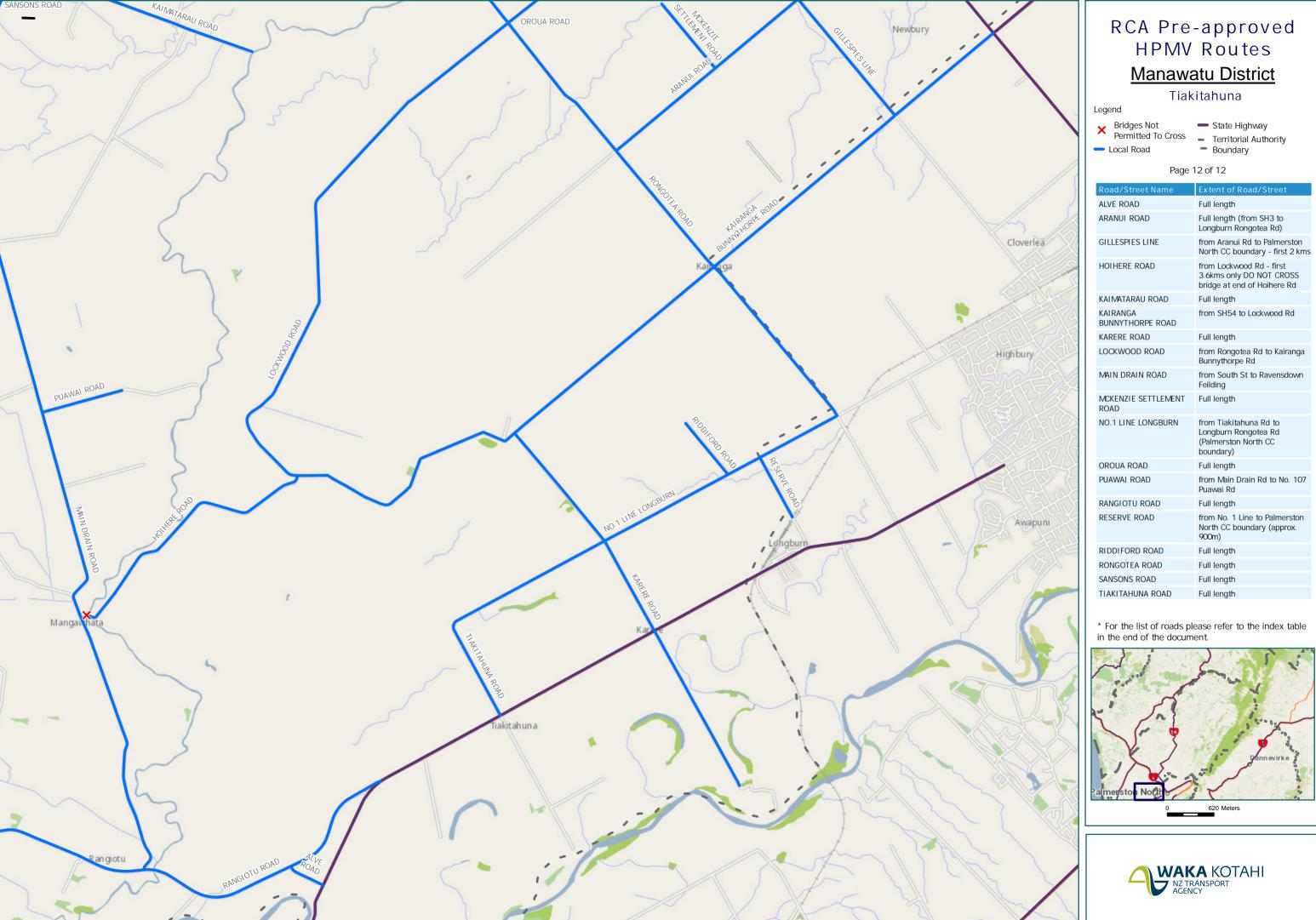


Road/Street Name	Extent of Road/Street
AORANGI ROAD	Full length
AWAHOU SOUTH ROAD	from Pohangina Valley East Rd to No. 19 Awahou South Rd
CAMPBELL ROAD	from SH54 to Nannestad Line (Palmerston North CC boundary) - (Do not enter PNCC region via Campbell Road)
COLYTON ROAD	from SH54 to Grove Rd
DIXONS LINE	from Reid Line East to Blacklers Rd (Palmerston North CC boundary)
FORLONG ROAD	from Taonui Rd to Forlong Rd Ext
NANNESTAD LINE	Full length
NEWBURY LINE	Full length
POHANGINA ROAD	from Pohangina Valley East Rd to Palmerston North CC boundary
POHANGINA VALLEY EAST ROAD	from Awahou South Rd to Pohangina Rd
REID LINE EAST	from Taonui Rd to No. 637 Reid Line East
SADDLE ROAD	from Palmerston North CC boundary (East of Pohangina River) first 1.9km to to Tararua DC boundary
TAONUI ROAD	Full length
VALLEY ROAD	from Taonui Rd to Pohangina Rd
WAUGHS ROAD	from SH54 to Newbury Line (Palmerston North CC boundary)



Leg	ena	
-	Local	Road
_	State	Highway

Road/Street Name	Extent of Road/Street	
BAINESSE ROAD	Full length	
BANKS ROAD	Full length	
COUPER ROAD	from Milner Rd to Taikorea Rd	
HIMATANGI BEACH ROAD	Full length	
HIMATANGI BLOCK ROAD	from Rongotea Rd to Horowhenua DC Boundary - first 1.5km	
KAIMATARAU ROAD	Full length	
KELLOW ROAD	Full length	
LAKE ROAD	from SH1N to No. 526 Lake Rd	
MAIN DRAIN ROAD	from South St to Ravensdown Feilding	
MILNER ROAD	Full length	
omanuka road	Full length	
PLATFORM ROAD	Full length	
PUKEPUKE ROAD	Full length	
PYKE ROAD	from Taikorea Rd to Bainesse Rd	
RANGIOTU ROAD	Full length	
SANSONS ROAD	Full length	
TAIKOREA ROAD	from Couper Rd to Pyke Rd	



Road/Street Name	Extent of Road/Street			
ALVE ROAD	Full length			
ARANUI ROAD	Full length (from SH3 to Longburn Rongotea Rd)			
GILLESPIES LINE	from Aranui Rd to Palmerston North CC boundary - first 2 kms			
HOIHERE ROAD	from Lockwood Rd - first 3.6kms only DO NOT CROSS bridge at end of Hoihere Rd			
Kaimatarau Road	Full length			
KAIRANGA BUNNYTHORPE ROAD	from SH54 to Lockwood Rd			
KARERE ROAD	Full length			
LOCKWOOD ROAD	from Rongotea Rd to Kairanga Bunnythorpe Rd			
MAIN DRAIN ROAD	from South St to Ravensdown Feilding			
MCKENZIE SETTLEMENT ROAD	Full length			
NO.1 LINE LONGBURN	from Tiakitahuna Rd to Longburn Rongotea Rd (Palmerston North CC boundary)			
OROUA ROAD	Full length			
PUAWAI ROAD	from Main Drain Rd to No. 107 Puawai Rd			
RANGIOTU ROAD	Full length			
RESERVE ROAD	from No. 1 Line to Palmerston North CC boundary (approx. 900m)			
RIDDIFORD ROAD	Full length			
RONGOTEA ROAD	Full length			
SANSONS ROAD	Full length			
TIAKITAHUNA ROAD	Full length			

Route Name	Page
ALVE ROAD (Full length)	12
AORANGI ROAD (Full length)	6
APITI ROAD from Rangawahia Rd to Orua Valley Rd	2
ARANUI ROAD Full length (from SH3 to Longburn Rongotea Rd)	8
AWA STREET (Full length)	6
AWAHOU SOUTH ROAD from Pohangina Valley East Rd to No. 19 Awahou South Rd	5
AWAHURI FEILDING ROAD (Full length)	6
AWAHURI ROAD (Full length)	6
BAINESSE ROAD (Full length)	14
BANKS ROAD (Full length)	10
BENSON ROAD from Dunolly Rd to SH54	4
BRYCE ROAD from Kimbolton Rd to 169 Bryce Rd, Kiwitea	3
CAMPBELL ROAD from SH54 to Nannestad Line (Palmerston North CC boundary) - (Do not enter PNCC region via Campbell Road)	7
CAMPION ROAD from SH1N to No. 436 Campion Rd (Rangitikei Aggregates)	13
CEMETERY ROAD from SH1N - first 40m only (access Caltex Sanson Diesel Stop)	9
CHELTENHAM CROSS ROAD (Full length)	4
CHELTENHAM CROSS ROAD from Dunolly Rd to Benson Rd	4
CLARKE ROAD from Table Flat Rd to No. 171 Clarks Rd	1
COLYTON ROAD from SH54 to Grove Rd	5
COUPER ROAD from Milner Rd to Taikorea Rd	13
DARRAGH ROAD (Full length)	6
DENBIGH STREET from SH54 to East St	6
DIXONS LINE from Reid Line East to Blacklers Rd (Palmerston North CC boundary)	5
DUNDAS ROAD from Cemetery Rd to No. 61 Dundas Rd	9
DUNOLLY ROAD (Full length)	4
EAST MANGAHUIA RD (BOWLING RD) (Full length)	1
EAST STREET from SH54 to Haybittle St	6
FAGAN ROAD from SH3 to Speedy Rd	9
FINNIS ROAD from Taonui Rd to Ridge Rd	3
FORLONG ROAD from Taonui Rd to Forlong Rd Ext	3
FORLONGS RD EXT (Full length)	3
- GILLESPIES LINE from Aranui Rd to Palmerston North CC boundary - first 2 kms	8

Route Name	Page
GLADSTONE STREET (Full length)	6
GREEN ROAD from Rongotea Rd to SH3	10
HALCOMBE ROAD Full length (from Halcombe St to Rangitikei DC boundary)	6
HAMMOND ROAD (Full length)	10
HANSENS LINE (Full length)	7
HAYBITTLE STREET from East St to Gladstone St	6
HAYTHORNE ROAD (Full length)	3
HIGHDEN ROAD (Full length)	10
HIMATANGI BEACH ROAD (Full length)	14
HIMATANGI BLOCK ROAD from Rongotea Rd to Horowhenua DC Boundary - first 1.5km	14
HOIHERE ROAD from Lockwood Rd - first 3.6kms only DO NOT CROSS bridge at end of Hoihere Rd	11
KAIMATARAU ROAD (Full length)	11
KAIRANGA BUNNYTHORPE ROAD from SH54 to Lockwood Rd	8
KARERE ROAD (Full length)	11
KAWAKAWA ROAD from Awahuri Feilding Rd to Darragh Rd	6
KAWHATAU VALLEY ROAD Full length (to Rangitikei DC boundary)	1
KELLOW ROAD (Full length)	13
KIMBOLTON ROAD CHELTENHAM from SH54 to Rangiwahia Rd	2
LAKE ROAD from SH1N to No. 526 Lake Rd	14
LETHBRIDGE STREET from North St to Makino Rd	6
LOCKWOOD ROAD from Rongotea Rd to Kairanga Bunnythorpe Rd	11
MAEWA ROAD from Lethbridge Rd to No. 28 Maewa Rd	6
MAHINUI STREET from South St to Ravensdown Feilding	6
MAIN DRAIN ROAD from South St to Ravensdown Feilding	11
MAIN SOUTH ROAD from Orua Valley Rd/Table Flat Rd to No. 815 Main South Rd	1
MAIN SOUTH ROAD from Te Parapara Rd to East Mangahuia Rd	1
MAKARA ROAD from Stanway Rd to No.516 Makara Rd, Halcombe	4
MAKINO ROAD from Lethbridge St to Maewa Rd	6
MAKINO ROAD from Stanway Rd to Makino Rd	4
MANGAONE ROAD (Full length)	9
MATAI STREET (Full length)	7
MCDONELL ROAD from Tangimoana Rd to No. 278 McDonnell Rd	9
MCKAYS LINE (Full length)	4

Route Name	Page
MCKENZIE SETTLEMENT ROAD (Full length)	11
MEDWAY STREET from Thames St to Ravensdown Rongotea	10
MILNER ROAD (Full length)	13
MINGAROA ROAD (Full length)	9
MT BIGGS ROAD (Full length)	9
MT STEWART/HALCOMBE ROAD (Full length)	9
NANNESTAD LINE (Full length)	5
NEWBURY LINE (Full length)	7
NO.1 LINE LONGBURN from Tiakitahuna Rd to Longburn Rongotea Rd (Palmerston North CC boundary)	11
NORTH STREET from West St (Feilding) to SH54	6
OMANUKA ROAD (Full length)	13
OROUA ROAD (Full length)	10
OROUA VALLEY ROAD from Apiti Rd to Main South Rd	1
PENNY ROAD (Full length)	10
PHILLIPS STREET from SH1 to Z truck stop only	9
PLATFORM ROAD (Full length)	14
POHANGINA ROAD from Pohangina Valley East Rd to Palmerston North CC boundary	5
POHANGINA VALLEY EAST ROAD from Awahou South Rd to Pohangina Rd	5
PUAWAI ROAD from Main Drain Rd to No. 107 Puawai Rd	11
PUKEPUKE ROAD (Full length)	14
PYKE ROAD from Taikorea Rd to Bainesse Rd	14
RANGIOTU ROAD (Full length)	12
RANGIWAHIA ROAD (Full length)	1
RATANUI STREET (Full length)	7
REID LINE EAST from Taonui Rd to No. 637 Reid Line East	5
RESERVE ROAD from No. 1 Line to Palmerston North CC boundary (approx. 900m)	11
RIDDIFORD ROAD (Full length)	11
RIDGE ROAD from Finnis Rd to No. 480 Ridge Rd	3
ROBERTS LINE from Newbury Line to Roberts Line	7
RONGOTEA ROAD (Full length)	10
ROSINA ROAD (Full length)	13
ROWE ROAD (Full length)	10
RUAHINE ROAD from Rangitikei DC to Rangiwahia Rd	1

Route Name	Page
SADDLE ROAD from Palmerston North CC boundary (East of Pohangina River) first 1.9km to to Tararua DC boundary	5
SANSONS ROAD (Full length)	11
SHORT ROAD (Full length)	4
SOLDIERS ROAD (Full length)	13
SOUTH STREET EAST (Full length)	6
SOUTH STREET WEST (Full length)	6
SPEEDY ROAD (Full length)	9
STANWAY ROAD from Mt Biggs Rd to Makino Rd	4
STEWART ROAD (Full length)	10
TABLE FLAT ROAD from Orua Valley Rd to Clarks Rd	1
TAIKOREA ROAD from Couper Rd to Pyke Rd	14
TAIPO ROAD (Full length)	10
TANGIMOANA ROAD (Full length)	9
TAONUI ROAD (Full length)	3
TAYLOR ROAD (Full length)	13
TE ARAKURA ROAD from Hansens Line to SH54	7
TE PARAPARA ROAD from Ruahine Rd to Main South Rd	1
THAMES STREET from Rongotea Rd to Rongotea Rd	10
TIAKITAHUNA ROAD (Full length)	12
TURNERS ROAD (Full length)	6
VALLEY ROAD from Taonui Rd to Pohangina Rd	5
WAITOHI ROAD (Full length)	10
WAUGHS ROAD from SH54 to Newbury Line (Palmerston North CC boundary)	7
WELD STREET from SH54 to Eyre St	6
WEST STREET (Full length)	6
WILLIAMSON ROAD (Full length)	4
WILLIAMSON ROAD EAST from Cheltenham-Hunterville Rd – first 1.105km only	3
WILSON ROAD (Full length)	9