

Te Rou

Local Road

Territorial AuthorityBoundary

State Highway

Page 1 of 28

oad/Street Name	Extent of Road/Street
ORTHBANK ROAD NORTHBANK)	from SH6 exit to the end of legal road – to Mt Patriarch gate
ARSONS ROAD	to end of MDC maintained road 1.272km only.





Wairau

Local Road

Territorial AuthorityBoundary

State Highway

Page 2 of 28

Road/Street Name	Extent of Road/Street
BARTLETTS ROAD	to the end of legal road on Bartletts Road (2.42km from start of road)
FABIANS VALLEY ROAD	As far as Bartletts Road intersection
FAREHAM LANE	from SH63 to No. 137 Fareham Lane
GUERNSEY ROAD	Full length
NORTHBANK ROAD (NORTHBANK)	from SH6 exit to the end of legal road - to Mt Patriarch gate
WAIHOPAI VALLEY ROAD	As far as the dam ONLY (approx. 27km)





RCA Pre-approved HPMV Routes

Marlborough District Onamalutu, North Bank

& Okaramio

Local Road

Territorial AuthorityBoundary

State Highway

Page 3 of 28

Road/Street Name	Extent of Road/Street
ESLIES ROAD	Full length
NORTHBANK ROAD NORTHBANK)	from SH6 exit to the end of legal road – to Mt Patriarch gate
DNAMALUTU ROAD	Full length





Legend State Highway

RCA Pre-approved HPMV Routes Marlborough District

Okaramio

Local Road

Territorial AuthorityBoundary

Page 4 of 28

Road/Street Name	Extent of Road/Street	
KENNINGTONS ROAD	Approval for the section of road that Council maintain only – 1740m from the SH6 intersection	
MT RILEY ROAD	to cross McLeans Bridge only GPS N5416384.50 E16629145.25	





CONDERS ROAD OLD RENWICK ROAD

RCA Pre-approved HPMV Routes Marlborough District

Kaituna

Local Road

State Highway

Territorial AuthorityBoundary

Page 5 of 28

Road/Street Name	Extent of Road/Street
CONDERS BEND ROAD	to Dashwood Treated Timber & Posts Ltd
KAITUNA-TUAMARINA ROAD	from Bush Road to the MDC river road entrance. Trucks must use the section of MDC river road from 51 Kaituna-Tuamarina Road to 444 Kaituna-Tuamarina Road. Travel is then permitted on Kaituna-Tuamarina Road to Waikakaho Road. Travel is also permitted on Kaituna-Tuamarina Road from SH6 as far as Waikakaho Road exit.
MAHERS ROAD	from SH6 to No. 8 Mahers Rd (Mahers Vineyard)
NORTHBANK ROAD (NORTHBANK)	from SH6 exit to the end of legal road - to Mt Patriarch gate
OLD RENWICK ROAD	Full length
PAK LIMS ROAD	to end of legal road (0.76km) ONLY. Access across bridge & remainder of road is to be sought from Fulton Hogan.
PAULS ROAD	Full length
VINTAGE LANE	to end of legal road (0.93km) ONLY. Access to the remainder of the road is to be sought from Fulton Hogan.





OLD RENWICK ROAD Farnh am Mayfield

RCA Pre-approved HPMV Routes Marlborough District

Rapaura

Local Road

Territorial AuthorityBoundary

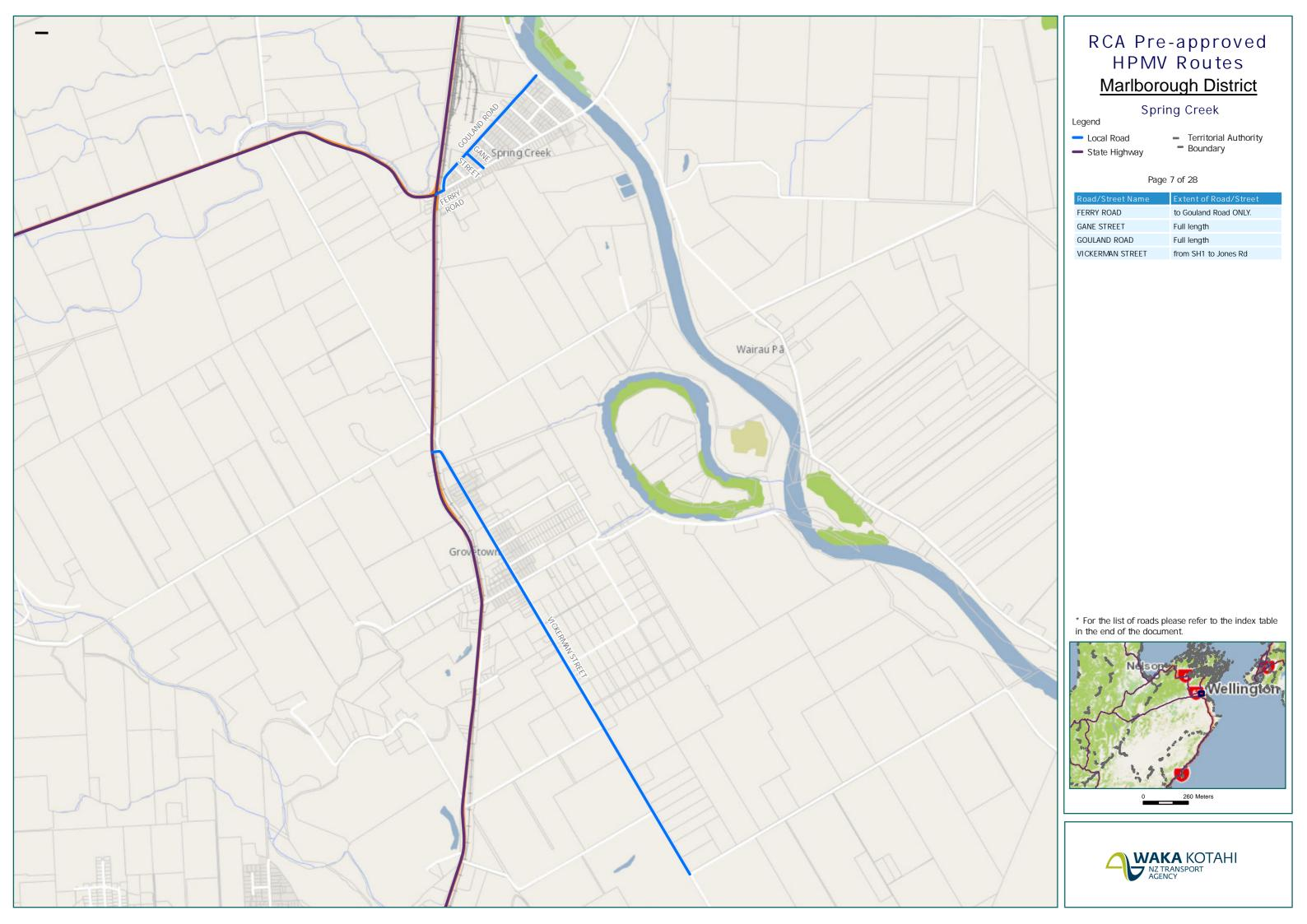
State Highway

Page 6 of 28

Road/Street Name	Extent of Road/Street
DODSON STREET	Full length
FARMAR STREET	from SH1 – Herbert Street to BP Truckstop – exit onto SH1
HAMMERICHS ROAD	Full length
JACKSONS ROAD	Full length
KAITUNA-TUAMARINA ROAD	from Bush Road to the MDC river road entrance. Trucks must use the section of MDC river road from 51 Kaituna-Tuamarina Road to 444 Kaituna-Tuamarina Road. Travel is then permitted on Kaituna-Tuamarina Road to Waikakaho Road. Travel is also permitted on Kaituna-Tuamarina Road from SH6 as far as Waikakaho Road exit.
LANSDOWNE STREET	Full length
MURPHYS ROAD	Full length
OLD RENWICK ROAD	Full length
RENE STREET	Full length
SELMES ROAD	Full length
ST LEONARDS ROAD	Full length
WRATTS ROAD	Full length









West Tuamarina

Bridges Not
 Permitted To Cross
 Territorial Authority
 Boundary

Local Road

Page 8 of 28

Road/Street Name	Extent of Road/Street
KAITUNA-TUAMARINA ROAD	from Bush Road to the MDC river road entrance. Trucks must use the section of MDC river road from 51 Kaituna-Tuamarina Road to 444 Kaituna-Tuamarina Road. Travel is then permitted on Kaituna-Tuamarina Road to Waikakaho Road. Travel is also permitted on Kaituna-Tuamarina Road from SH6 as far as Waikakaho Road exit.
SELMES ROAD	Full length
WAIKAKAHO ROAD	No travel beyond 895 Waikakaho Road – Do Not Cross Cullens Bridge (RP 9.585). 30km/hr speed limit on road must be adhered to. Should deterioration of the Otta Seal occur Marlborough District Council reserves the right to revoke all HPMV permits.





Pipitea HUNTER ROAD FLAXMILL DRIVE Marshlands

RCA Pre-approved HPMV Routes Marlborough District

Tuamarina

Local Road

Territorial AuthorityBoundary

State Highway

Page 9 of 28

Road/Street Name	Extent of Road/Street
BLIND CREEK ROAD	to Fonterra ONLY.
BUSH ROAD	Full length
FLAXMILL DRIVE	from Neal Rd to No. 101 Flaxmill Dr
HUNTER ROAD	from SH1 to Tarrants Road ONLY.
KAITUNA-TUAMARINA ROAD	from Bush Road to the MDC river road entrance. Trucks must use the section of MDC river road from 51 Kaituna-Tuamarina Road to 444 Kaituna-Tuamarina Road. Travel is then permitted on Kaituna-Tuamarina Road to Waikakaho Road. Travel is also permitted on Kaituna-Tuamarina Road from SH6 as far as Waikakaho Road exit
NEAL ROAD	from Pembers Rd to Flaxmill Dr
PARKES ROAD	Full length
PEMBERS ROAD	from Hunter Rd to Neal Rd
TARRANTS ROAD	Full length

* For the list of roads please refer to the index table in the end of the document.



WAKA KOTAHI NZ TRANSPORT AGENCY

Renwick Woodbourne Territorial AuthorityBoundary Local Road State Highway Page 10 of 28 LAKE TIMARA ROAD WEST NEW RENWICK ROAD

RCA Pre-approved HPMV Routes Marlborough District

Road/Street Name	Extent of Road/Street
ALMA STREET	from SH6 to No. 31 Alma St (Access BF Enterprises)
ANGLESEA STREET	Full length
BOYCE STREET (RENWICK)	from SH62 to No. 22 Boyces Rd (Access Huia)
HAWKESBURY ROAD	from SH63 to No. 72 Hawkesbury Rd
LAKE TIMARA ROAD WEST	Full length
NEW RENWICK ROAD	Full length of New Renwick Road.
OLD RENWICK ROAD	Full length
PAK LIMS ROAD	to end of legal road (0.76km) ONLY. Access across bridge & remainder of road is to be sought from Fulton Hogan.
UXBRIDGE STREET	from SH6 to GAS Renwick site
WAIHOPAI VALLEY ROAD	As far as the dam ONLY (approx. 27km)





Roselands Local Road State Highway Yelverto WATERS AVENUE Burleigh NEW RENWICK ROAD Fairh all

RCA Pre-approved HPMV Routes Marlborough District

Springlands

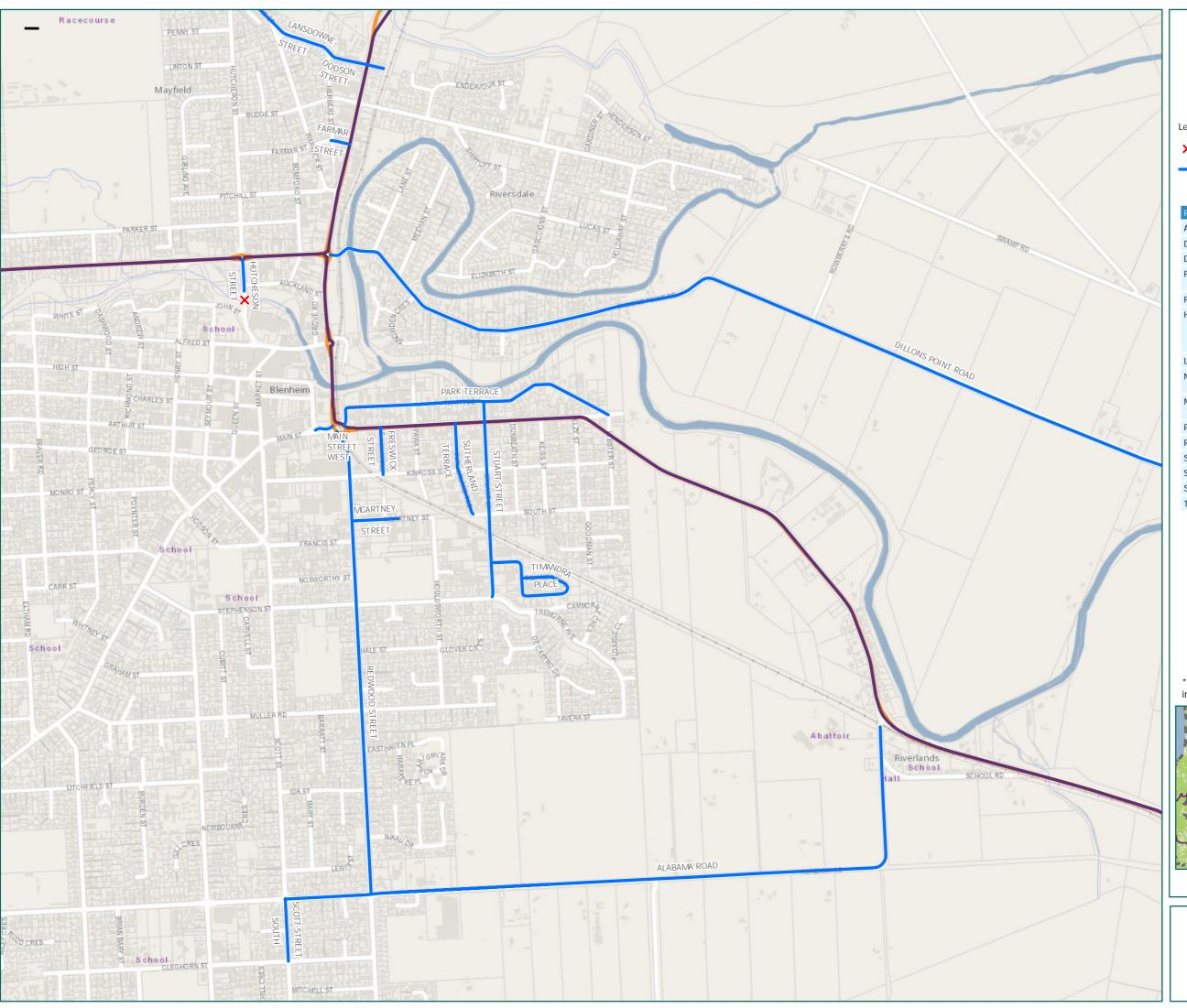
Territorial AuthorityBoundary

Page 11 of 28

Road/Street Name	Extent of Road/Street
AERODROME ROAD	Full length
BATTYS ROAD	Full length
JACKSONS ROAD	Full length
MAXWELL ROAD	Alabama Road to Hospital Road
MURPHYS ROAD	Full length
NEW RENWICK ROAD	Full length of New Renwick Road.
RENE STREET	Full length
ST LEONARDS ROAD	Full length
TAYLOR PASS ROAD	Full length
WATERS AVENUE	Important Note: When accessing Flight Timber entry must be made from Waters Ave and then exit onto New Renwick Road to Battys Road between the hours of 7am to 5.30pm. Entry into Flight Timber outside of this timeframe must be made through the New Renwick Road entrance in accordance with Flight Timber's resource consent.
WESTWOOD AVENUE	Full length
WITHER ROAD	West of Taylor Pass Road
WOODMOR DRIVE	Full length







Riversdale & Blenheim

Legend

X Bridges Not Permitted To Cross

State Highway

rmitted To Cross

- Territorial Authority
- Boundary

Page 12 of 28

- 9 -	
Road/Street Name	Extent of Road/Street
ALABAMA ROAD	from SH1 to Scott Street
DILLONS POINT ROAD	Full length
DODSON STREET	Full length
FARMAR STREET	from SH1 – Herbert Street to BP Truckstop – exit onto SH1
FRESWICK STREET	Full length
HUTCHESON STREET	Nelson Street roundabout to Hutcheson Street North ONLY. Do Not Cross Hutcheson Street Bridge.
LANSDOWNE STREET	Full length
MAIN STREET WEST	from SH1 to No.14 (BP site entrance)
MCARTNEY STREET	from Redwood Street to Fulton Hogan yard
PARK TERRACE	Full length
REDWOOD STREET	from SH1 to Alabama Road
SCOTT STREET SOUTH	to Z Redwood
STUART STREET	Full length
SUTHERLAND TERRACE	Full length
TIMANDRA PLACE	Full length





State Highway

RCA Pre-approved HPMV Routes Marlborough District

Riverlands

Local Road

Territorial AuthorityBoundary

Page 13 of 28

Road/Street Name	Extent of Road/Street
BRISTOL STREET	Full length
DILLONS POINT ROAD	Full length
KENDRICK ROAD	Full length
LIVERPOOL STREET	Full length
MALTHOUSE ROAD	Full length
MANCHESTER STREET	Full length
ROADHOUSE DRIVE	to Sale Yards
SHEFFIELD STREET	Full length
VERNON STREET	Full length





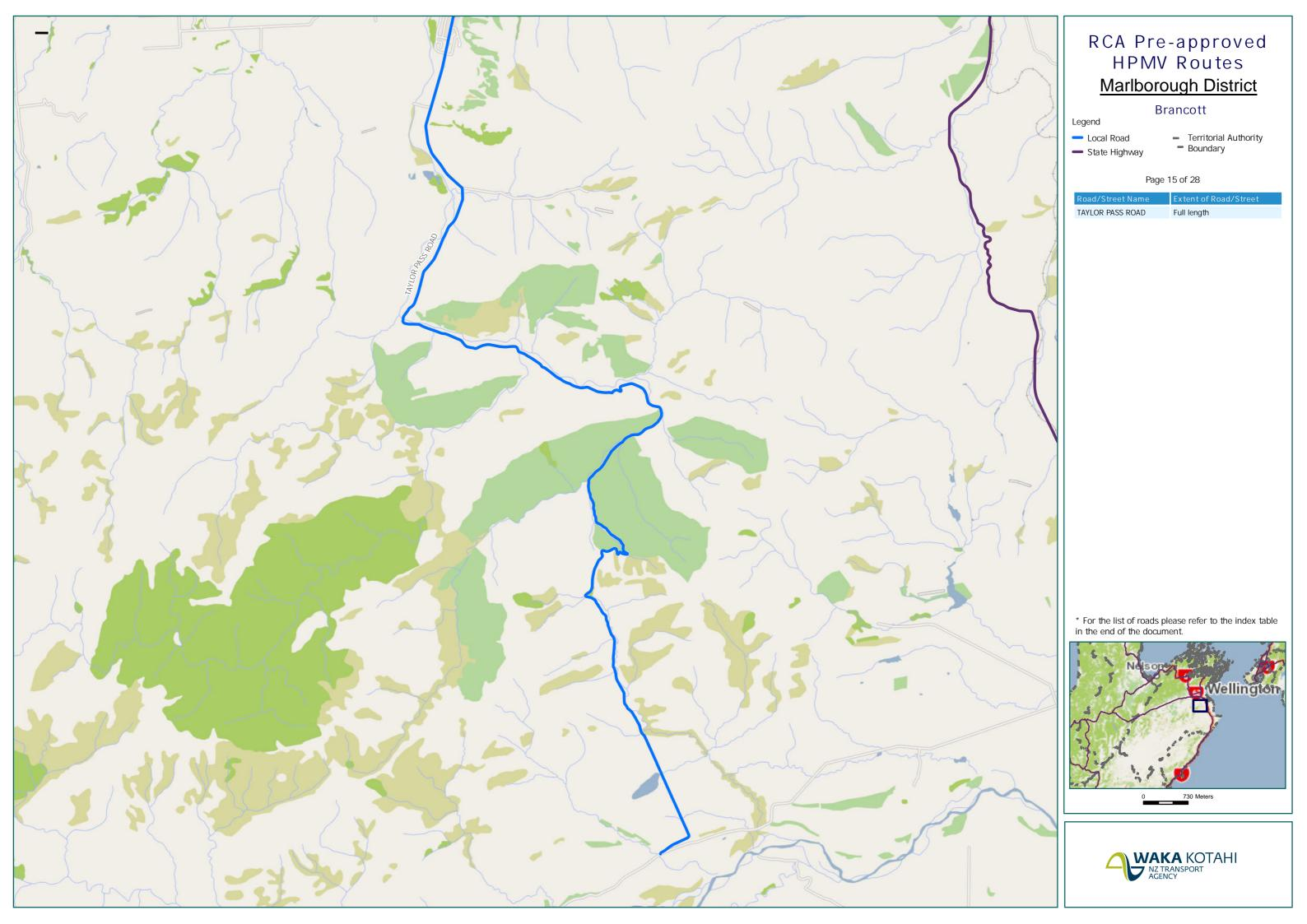
South Riverands Legend Territorial AuthorityBoundary Local Road State Highway Page 14 of 28

RCA Pre-approved HPMV Routes Marlborough District

Road/Street Name	Extent of Road/Street
CHANDLER CLOSE	Full length
CLOUDY BAY DRIVE	Full length
FIELDER CLOSE	Full length
ROADHOUSE DRIVE	to Sale Yards
SEAFAIR CLOSE	Full length
WINEFAIR CLOSE	Full length







Dashwood

RCA Pre-approved HPMV Routes Marlborough District

Seddon

Legeno

Local Road

Territorial AuthorityBoundary

State HighwayBound

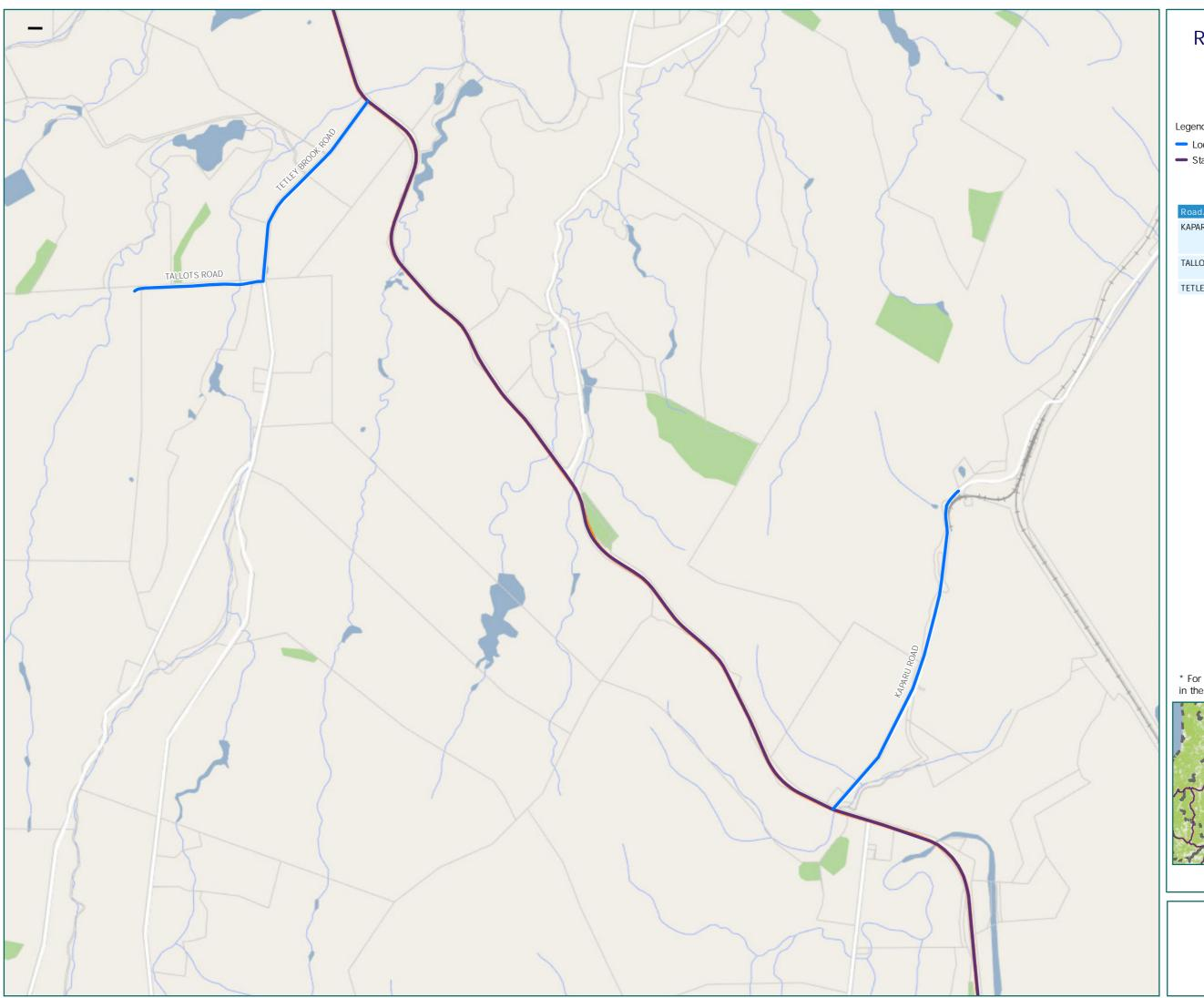
Page 16 of 28

Road/Street Name	Extent of Road/Street
BLIND RIVER LOOP ROAD	from SH1 to No. 76 Blind Rover Loop
MARAMA ROAD	from SH1 to No. 737 Marama Rd (Marathon Downs)
OLD FORD ROAD	from Marama Rd to No. 25 Old Ford Rd (Trelawne Farm)
REDWOOD PASS ROAD	from State Highway 1 Dashwood to Renners Road
SEAVIEW ROAD	to Yealands Estate ONLY.
UGBROOKE ROAD	Full length
WAKEFIELD STREET (SEDDON)	Full length

 * For the list of roads please refer to the index table in the end of the document.



WAKA KOTAHI NZ TRANSPORT AGENCY



Lake Grassmere

Local Road

Territorial AuthorityBoundary

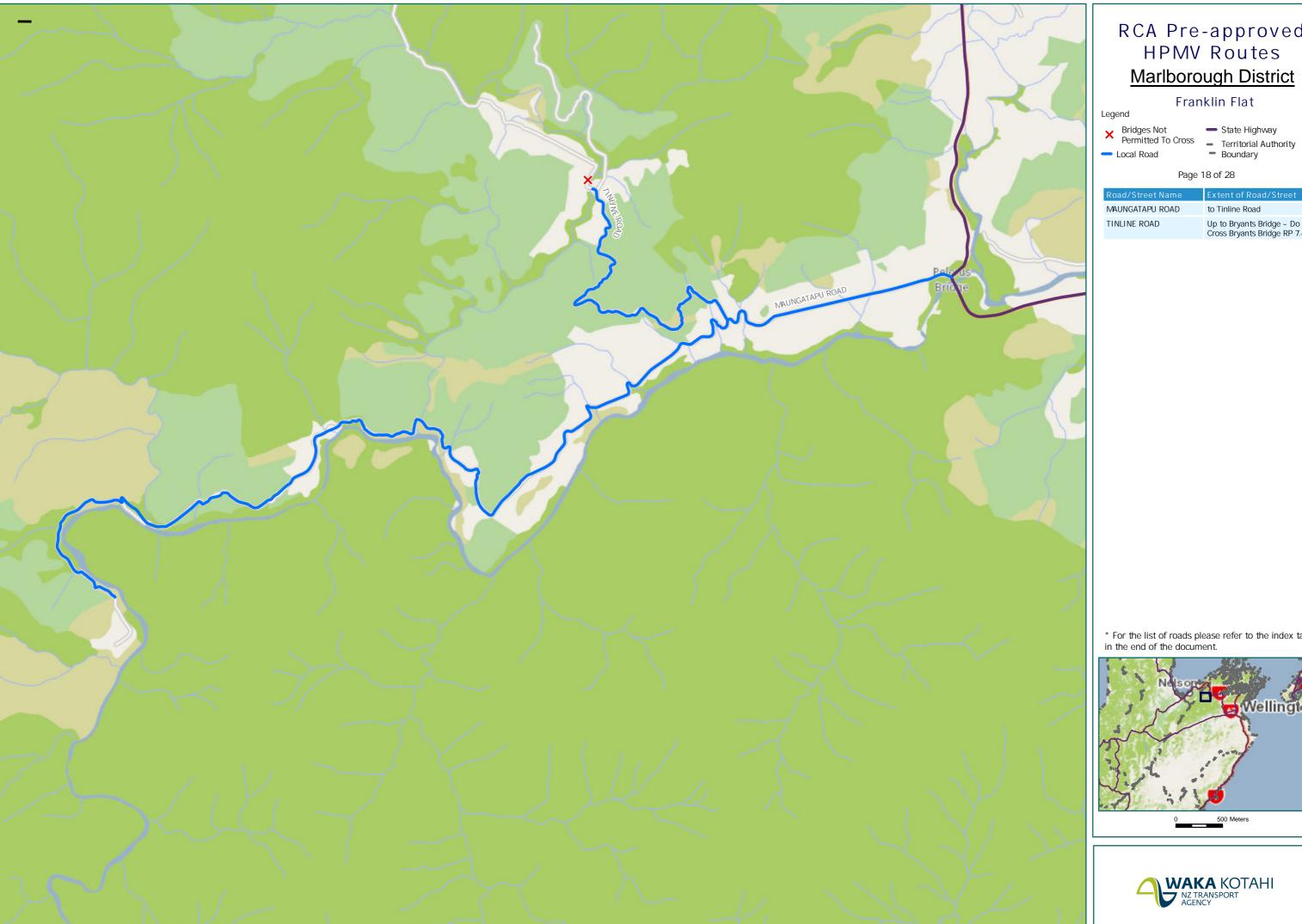
State Highway

Page 17 of 28

Road/Street Name	Extent of Road/Street
KAPARU ROAD	Exit SH1S onto Kaparu Road as far as Dominion Salt Works No further travel beyond
TALLOTS ROAD	from Tetley Brook Rd to No. 165 Tallots Rd
TETLEY BROOK ROAD	from SH1 to Tallots Rd



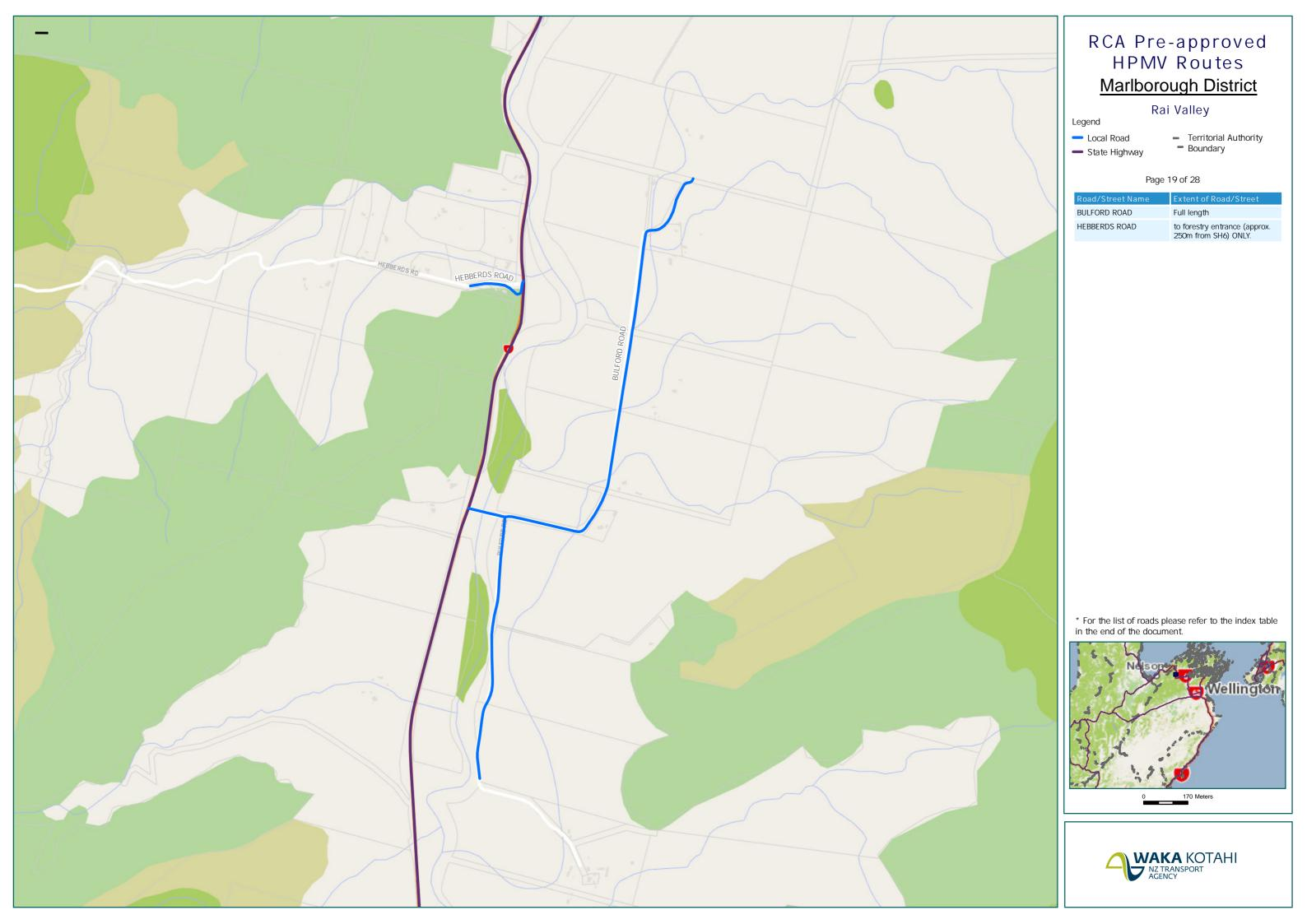


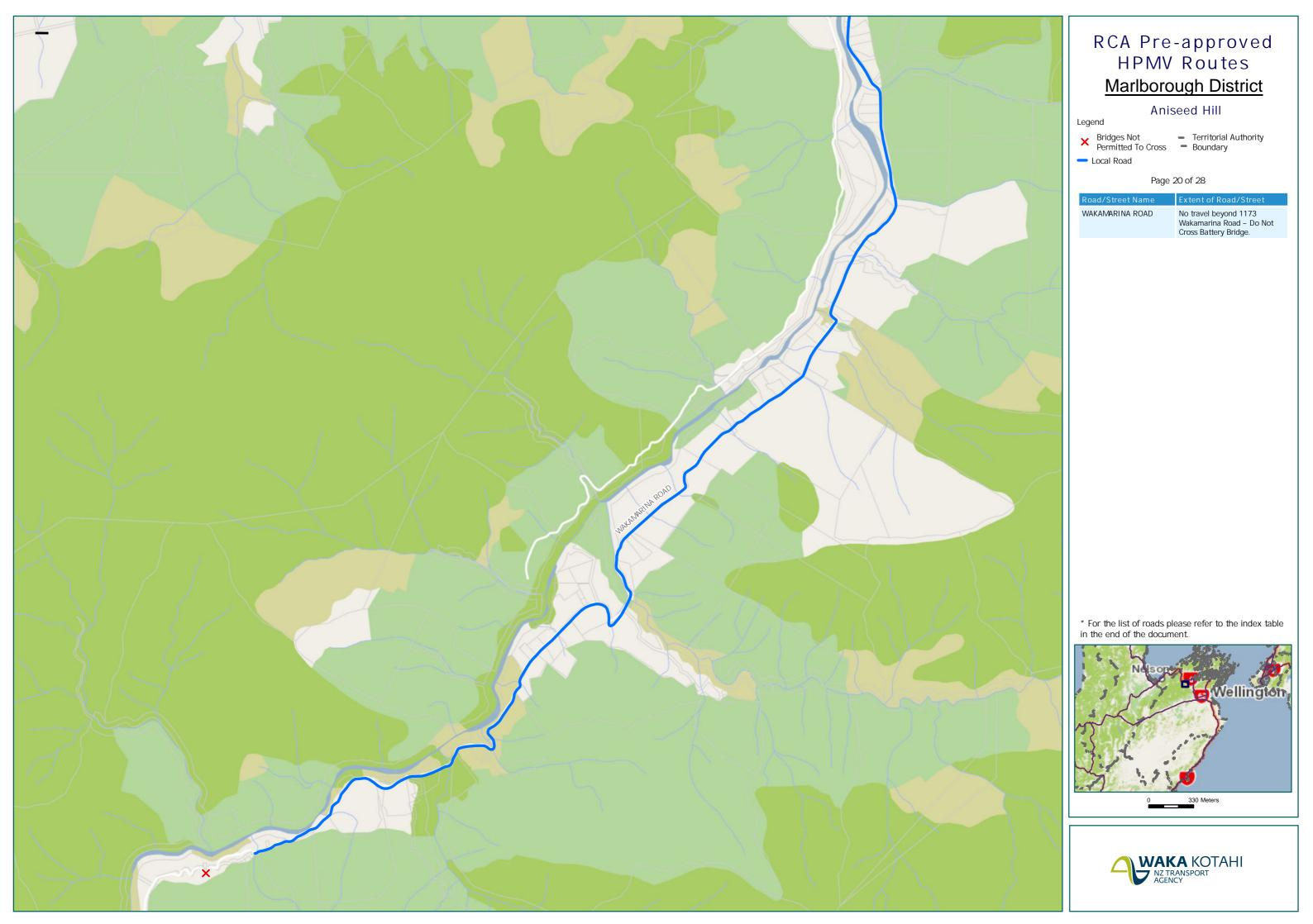


Road/Street Name	Extent of Road/Street
MAUNGATAPU ROAD	to Tinline Road
TINLINE ROAD	Up to Bryants Bridge - Do Not Cross Bryants Bridge RP 7.656









GREIG LANE

RCA Pre-approved HPMV Routes Marlborough District

Aniseed Hill

Local Road

Territorial AuthorityBoundary

State Highway

Page 21 of 28

Road/Street Name	Extent of Road/Street
DALTONS ROAD	Full length
TAPPS ROAD	Special Conditions: A 50km/h speed limit must be adhered to. Marlborough District Council only maintain 1.775km of Tapps Road from SH6. Travel beyond this point is on private property and permission must be sought from the appropriate parties.
WAKAMARINA ROAD	No travel beyond 1173 Wakamarina Road - Do Not Cross Battery Bridge.





Haveloo

RCA Pre-approved HPMV Routes <u>Marlborough District</u>

Havelock

Legend

X Bridges Not Permitted To Cross

State Highway

Local Poad

Territorial AuthorityBoundary

Page 22 of 28

Road/Street Name	Extent of Road/Street
COOK STREET	Full length
INGLIS STREET EAST	Entry to Port Marlborough must be sought separately from Marlborough Roads.
KAIUMA BAY ROAD	from Te Hoiere Road to forestry block east ONLY - DO NOT CROSS Brooklyn Bridge
TE HOIERE ROAD	Full length

* For the list of roads please refer to the index table in the end of the document.



WAKA KOTAHI NZ TRANSPORT ACENCY

Waikawa Legend

RCA Pre-approved HPMV Routes Marlborough District

Picton

Local Road

Territorial AuthorityBoundary

State Highway

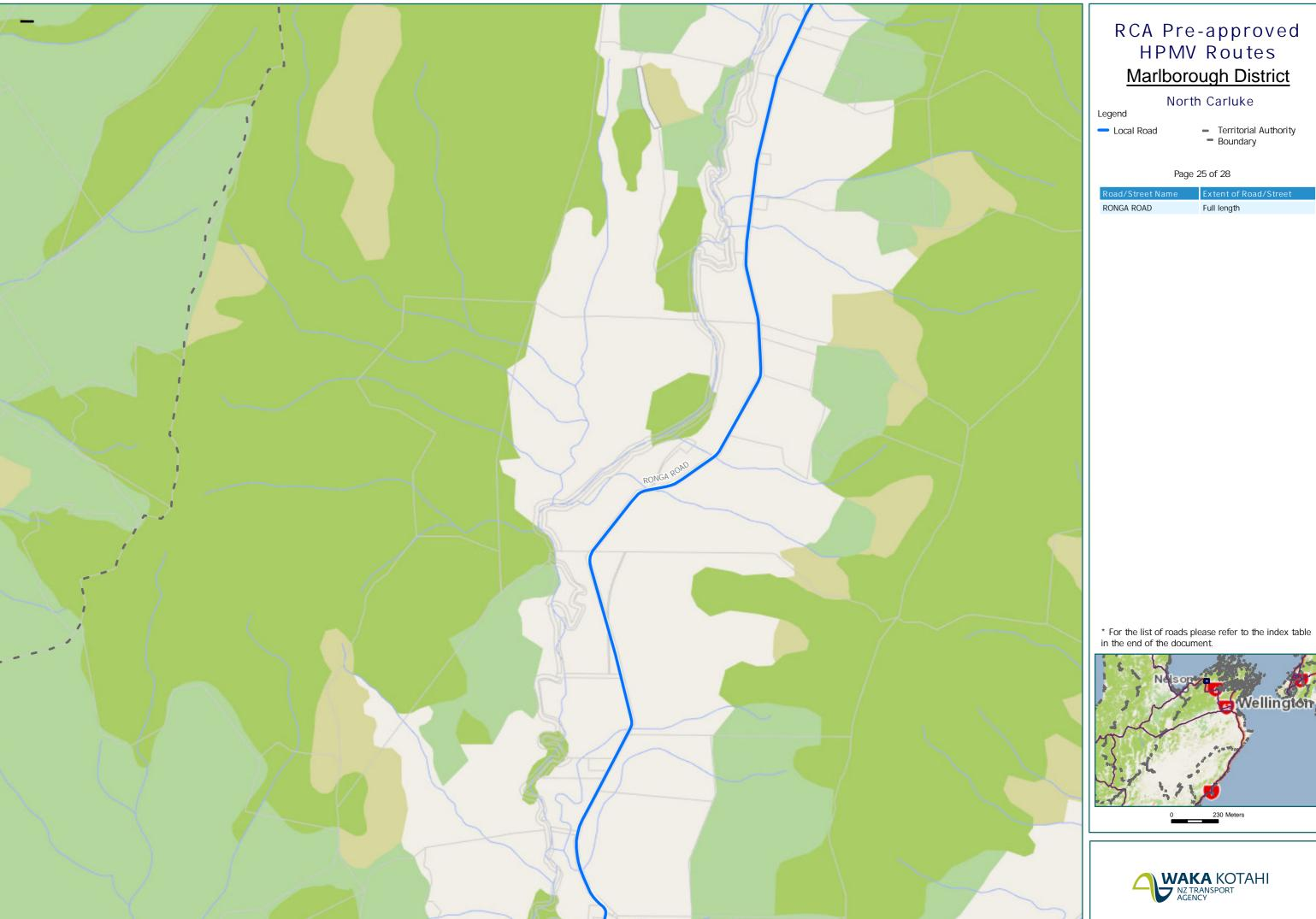
Page 23 of 28

Road/Street Name	Extent of Road/Street
BEACH ROAD	from Waikawa Road to Marina Drive
BROADWAY	from SH1 (Wairau Road) to High Street (No access to Kent Street)
COOK STREET	Full length
DUBLIN STREET	SH1 to Hgh Street
HIGH STREET (PICTON)	from Broadway to No. 101 High St (Z Picton)
KENT STREET	to Lagoon Road
LAGOON ROAD	to Shakespeare Bay
WAIKAWA ROAD	High Street to Beach Road, Waikawa





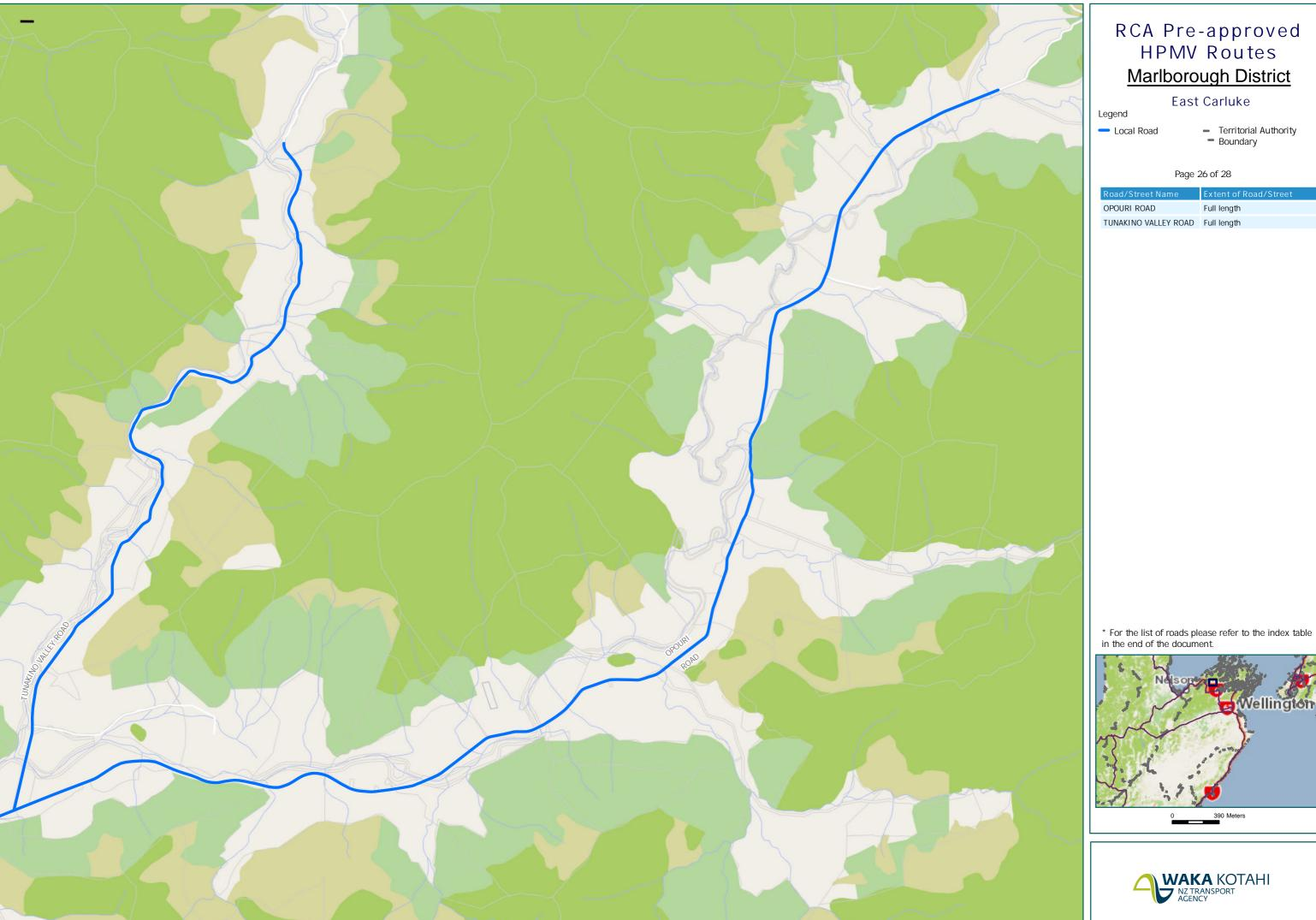
RCA Pre-approved HPMV Routes Marlborough District Carluke Legend Territorial AuthorityBoundary Local Road State Highway Page 24 of 28 CARLUKE ROAD OPOURI ROAD Full length Full length RIMU GULLY ROAD RONGA ROAD Full length * For the list of roads please refer to the index table in the end of the document. RIMU GULLY ROAD Wellington WAKA KOTAHI NZ TRANSPORT AGENCY



Marlborough District







Marlborough District





Okiwi Bay

Legen

Local Road

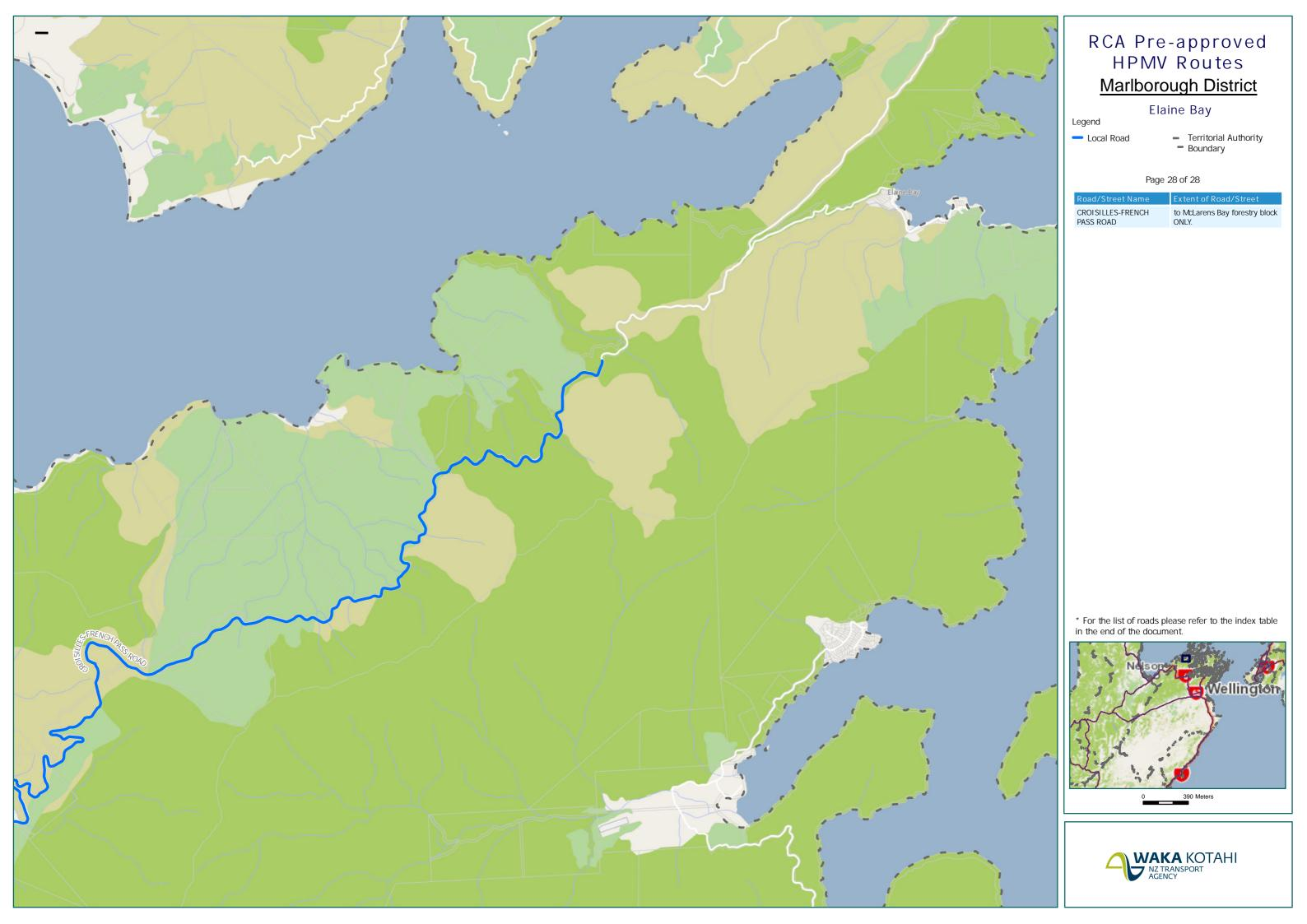
Territorial AuthorityBoundary

Page 27 of 28

Road/Street Name	Extent of Road/Street
CROISILLES-FRENCH PASS ROAD	to McLarens Bay forestry block ONLY.
CROISILLES ROAD	to Hope Drive
ESPLANADE	to Okiwi Crescent
HOPE DRIVE (OKIWI)	to Renata Road
OKIWI CRESCENT	to Croisilles-French Pass Road
RENATA ROAD	to Esplanade
RONGA ROAD	Full length







Marlborough District Map Index Page

Route Name	Page
AERODROME ROAD (Full length)	11
ALABAMA ROAD from SH1 to Scott Street	12
ALMA STREET from SH6 to No. 31 Alma St (Access BF Enterprises)	10
ANGLESEA STREET (Full length)	10
BARTLETTS ROAD to the end of legal road on Bartletts Road (2.42km from start of road)	2
BATTYS ROAD (Full length)	11
BEACH ROAD from Waikawa Road to Marina Drive	23
BLIND CREEK ROAD to Fonterra ONLY.	9
BLIND RIVER LOOP ROAD from SH1 to No. 76 Blind Rover Loop	16
BOYCE STREET (RENWICK) from SH62 to No. 22 Boyces Rd (Access Huia)	10
BRISTOL STREET (Full length)	13
BROADWAY from SH1 (Wairau Road) to High Street (No access to Kent Street)	23
BULFORD ROAD (Full length)	19
BUSH ROAD (Full length)	9
CARLUKE ROAD (Full length)	24
CHANDLER CLOSE (Full length)	14
CLOUDY BAY DRIVE (Full length)	14
CONDERS BEND ROAD to Dashwood Treated Timber & Posts Ltd	5
COOK STREET (Full length)	22
CROISILLES-FRENCH PASS ROAD to McLarens Bay forestry block ONLY.	27
CROISILLES ROAD to Hope Drive	27
DALTONS ROAD (Full length)	21
DILLONS POINT ROAD (Full length)	12
DODSON STREET (Full length)	6
DUBLIN STREET SH1 to Hgh Street	23
ESPLANADE to Okiwi Crescent	27
FABIANS VALLEY ROAD As far as Bartletts Road intersection	2
FAREHAM LANE from SH63 to No. 137 Fareham Lane	2
FARMAR STREET from SH1 - Herbert Street to BP Truckstop - exit onto SH1	12
FERRY ROAD to Gouland Road ONLY.	7
FIELDER CLOSE (Full length)	14
FLAXMILL DRIVE from Neal Rd to No. 101 Flaxmill Dr	9

Route Name	Page
FRESWICK STREET (Full length)	12
GANE STREET (Full length)	7
GOULAND ROAD (Full length)	7
GUERNSEY ROAD (Full length)	2
HAMMERICHS ROAD (Full length)	6
HAWKESBURY ROAD from SH63 to No. 72 Hawkesbury Rd	10
HEBBERDS ROAD to forestry entrance (approx. 250m from SH6) ONLY.	19
HIGH STREET (PICTON) from Broadway to No. 101 High St (Z Picton)	23
HOPE DRIVE (OKIWI) to Renata Road	27
HUNTER ROAD from SH1 to Tarrants Road ONLY.	9
HUTCHESON STREET Nelson Street roundabout to Hutcheson Street North ONLY. Do Not Cross Hutcheson Street Bridge.	12
INGLIS STREET EAST Entry to Port Marlborough must be sought separately from Marlborough Roads.	22
JACKSONS ROAD (Full length)	6
KAITUNA-TUAMARINA ROAD from Bush Road to the MDC river road entrance. Trucks must use the section of MDC river road from 51 Kaituna-Tuamarina Road to 444 Kaituna-Tuamarina Road. Travel is then permitt	5
KAIUMA BAY ROAD from Te Hoiere Road to forestry block east ONLY - DO NOT CROSS Brooklyn Bridge	22
KAPARU ROAD Exit SH1S onto Kaparu Road as far as Dominion Salt Works No further travel beyond	17
KENDRICK ROAD (Full length)	13
KENNINGTONS ROAD Approval for the section of road that Council maintain only - 1740m from the SH6 intersection	4
KENT STREET to Lagoon Road	23
LAGOON ROAD to Shakespeare Bay	23
LAKE TIMARA ROAD WEST (Full length)	10
LANSDOWNE STREET (Full length)	6
LESLIES ROAD (Full length)	3
LIVERPOOL STREET (Full length)	13
MAHERS ROAD from SH6 to No. 8 Mahers Rd (Mahers Vineyard)	5
MAIN STREET WEST from SH1 to No.14 (BP site entrance)	12
MALTHOUSE ROAD (Full length)	13
MANCHESTER STREET (Full length)	13
MARAMA ROAD from SH1 to No. 737 Marama Rd (Marathon Downs)	16
MAUNGATAPU ROAD to Tinline Road	18
MAXWELL ROAD Alabama Road to Hospital Road	11
MCARTNEY STREET from Redwood Street to Fulton Hogan yard	12
MT RILEY ROAD to cross McLeans Bridge only GPS N5416384.50 E16629145.25	4

Route Name	Page
MURPHYS ROAD (Full length)	6
NEAL ROAD from Pembers Rd to Flaxmill Dr	9
NEW RENWICK ROAD Full length of New Renwick Road.	10
NORTHBANK ROAD from SH6 exit to the end of legal road - to Mt Patriarch gate	1
OKIWI CRESCENT to Croisilles-French Pass Road	27
OLD FORD ROAD from Marama Rd to No. 25 Old Ford Rd (Trelawne Farm)	16
OLD RENWICK ROAD (Full length)	5
ONAMALUTU ROAD (Full length)	3
OPOURI ROAD (Full length)	24
PAK LIMS ROAD to end of legal road (0.76km) ONLY. Access across bridge & remainder of road is to be sought from Fulton Hogan.	5
PARK TERRACE (Full length)	12
PARKES ROAD (Full length)	9
PARSONS ROAD to end of MDC maintained road 1.272km only.	1
PAULS ROAD (Full length)	5
PEMBERS ROAD from Hunter Rd to Neal Rd	9
REDWOOD PASS ROAD from State Highway 1 Dashwood to Renners Road	16
REDWOOD STREET from SH1 to Alabama Road	12
RENATA ROAD to Esplanade	27
RENE STREET (Full length)	6
RIMU GULLY ROAD (Full length)	24
ROADHOUSE DRIVE to Sale Yards	14
RONGA ROAD (Full length)	24
SCOTT STREET SOUTH to Z Redwood	12
SEAFAIR CLOSE (Full length)	14
SEAVIEW ROAD to Yealands Estate ONLY.	16
SELMES ROAD (Full length)	6
SHEFFIELD STREET (Full length)	13
ST LEONARDS ROAD (Full length)	6
STUART STREET (Full length)	12
SUTHERLAND TERRACE (Full length)	12
TALLOTS ROAD from Tetley Brook Rd to No. 165 Tallots Rd	17
TAPPS ROAD Special Conditions:	21
TARRANTS ROAD (Full length)	9

Route Name	Page
AYLOR PASS ROAD (Full length)	11
E HOIERE ROAD (Full length)	22
ETLEY BROOK ROAD from SH1 to Tallots Rd	17
IMANDRA PLACE (Full length)	12
INLINE ROAD Up to Bryants Bridge – Do Not Cross Bryants Bridge RP 7.656	18
o end of legal road (0.93km) ONLY. Access to the remainder of the road is to be sought from Fulton Hogan.	5
UNAKINO VALLEY ROAD (Full length)	26
IGBROOKE ROAD (Full length)	16
IXBRIDGE STREET from SH6 to GAS Renwick site	10
ERNON STREET (Full length)	13
TICKERMAN STREET from SH1 to Jones Rd	7
VAIHOPAI VALLEY ROAD As far as the dam ONLY (approx. 27km)	2
VAIKAKAHO ROAD No travel beyond 895 Waikakaho Road - Do Not Cross Cullens Bridge (RP 9.585). 30km/hr speed limit	8
VAIKAWA ROAD High Street to Beach Road, Waikawa	23
VAKAMARINA ROAD No travel beyond 1173 Wakamarina Road - Do Not Cross Battery Bridge.	20
VAKEFIELD STREET (SEDDON) (Full length)	16
VATERS AVENUE Important Note: When accessing Flight Timber entry must be made from Waters Ave and then exit onto New Renwick Road to Battys Road between the hours of 7am to 5.30pm. Entry into Flight T	11
VESTWOOD AVENUE (Full length)	11
VINEFAIR CLOSE (Full length)	14
/ITHER ROAD West of Taylor Pass Road	11
VOODMOR DRIVE (Full length)	11
VRATTS ROAD (Full length)	6