

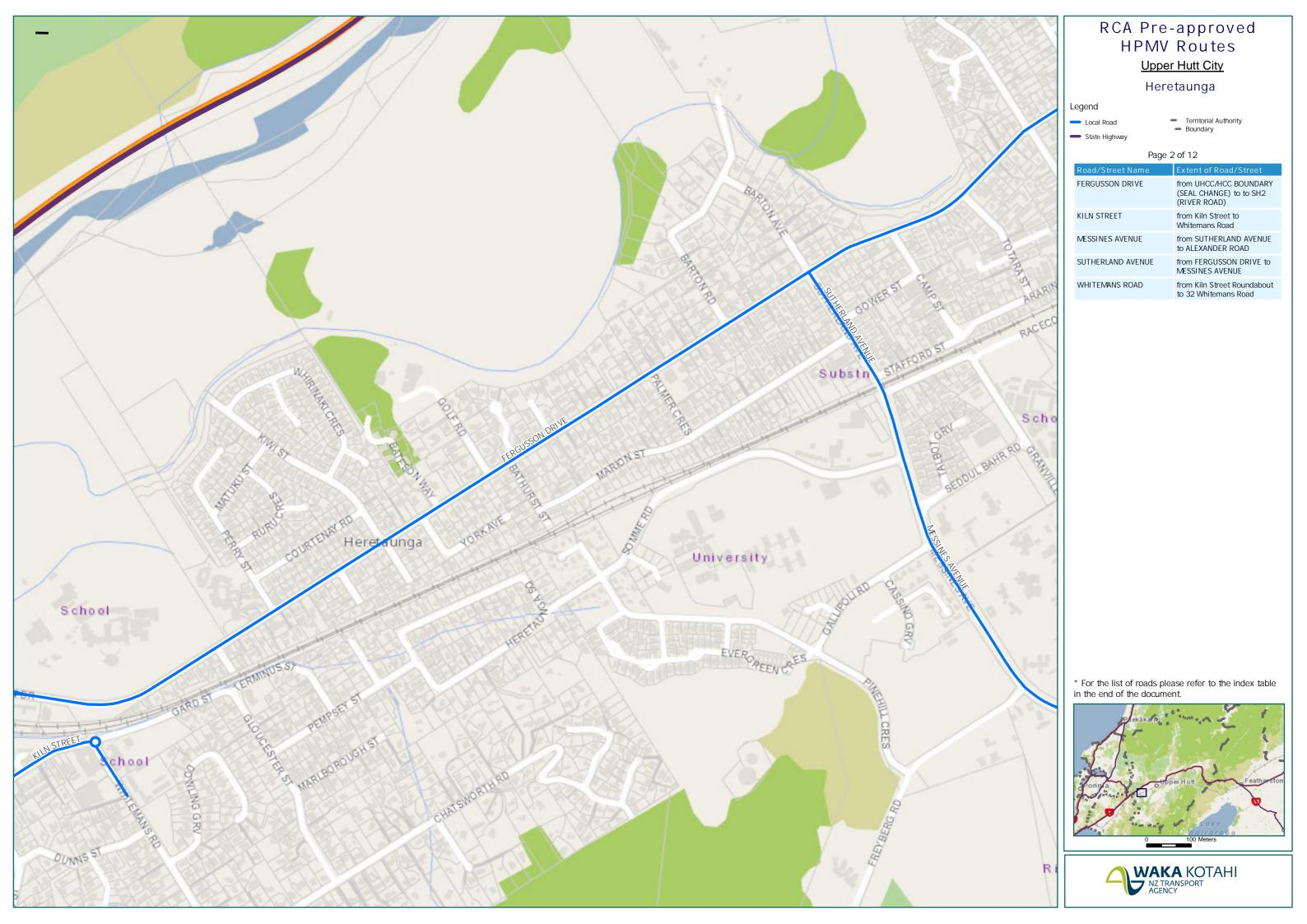
Upper Hutt City Silverstream Legend Territorial AuthorityBoundary Local Road State Highway Page 1 of 12 Railway museum Silverstream

RCA Pre-approved HPMV Routes

. 3	
Road/Street Name	Extent of Road/Street
Barley Mow Lane	Full Length
EASTERN HUTT ROAD	from UHCC/HCC BOUNDARY (SEAL CHANGE) to EASTERN HUTT/FERGUSSON ROUNDABOUT
FERGUSSON DRIVE	from UHCC/HCC BOUNDARY (SEAL CHANGE) to to SH2 (RIVER ROAD)
FIELD STREET	from FERGUSSON DRIVE RDBT to KILN STREET
KILN ST/SYLVAN WAY ROUNDABOUT	Full Length
KILN STREET	from Kiln Street to Whitemans Road







Elderslea & Wallaceville Legend Local Road State Highway ORURODGRI ROBERTSONST MCCURDY ST OF TYMAT GRV MARY CRES GOLDERS RD BRUNSHANDEN BOHNIE CLYMA ST School COMESKEYGR FRASER CRES REDWOOD ST SHAKESPEARE AVE JOSEPH HILDRETHST SHERIDAN CRES MARTIN ST School PALFREY SI WOOD ST KELLOW ST School School MACLEANST School Wallaceville WILFORD ST

RCA Pre-approved **HPMV** Routes **Upper Hutt City**

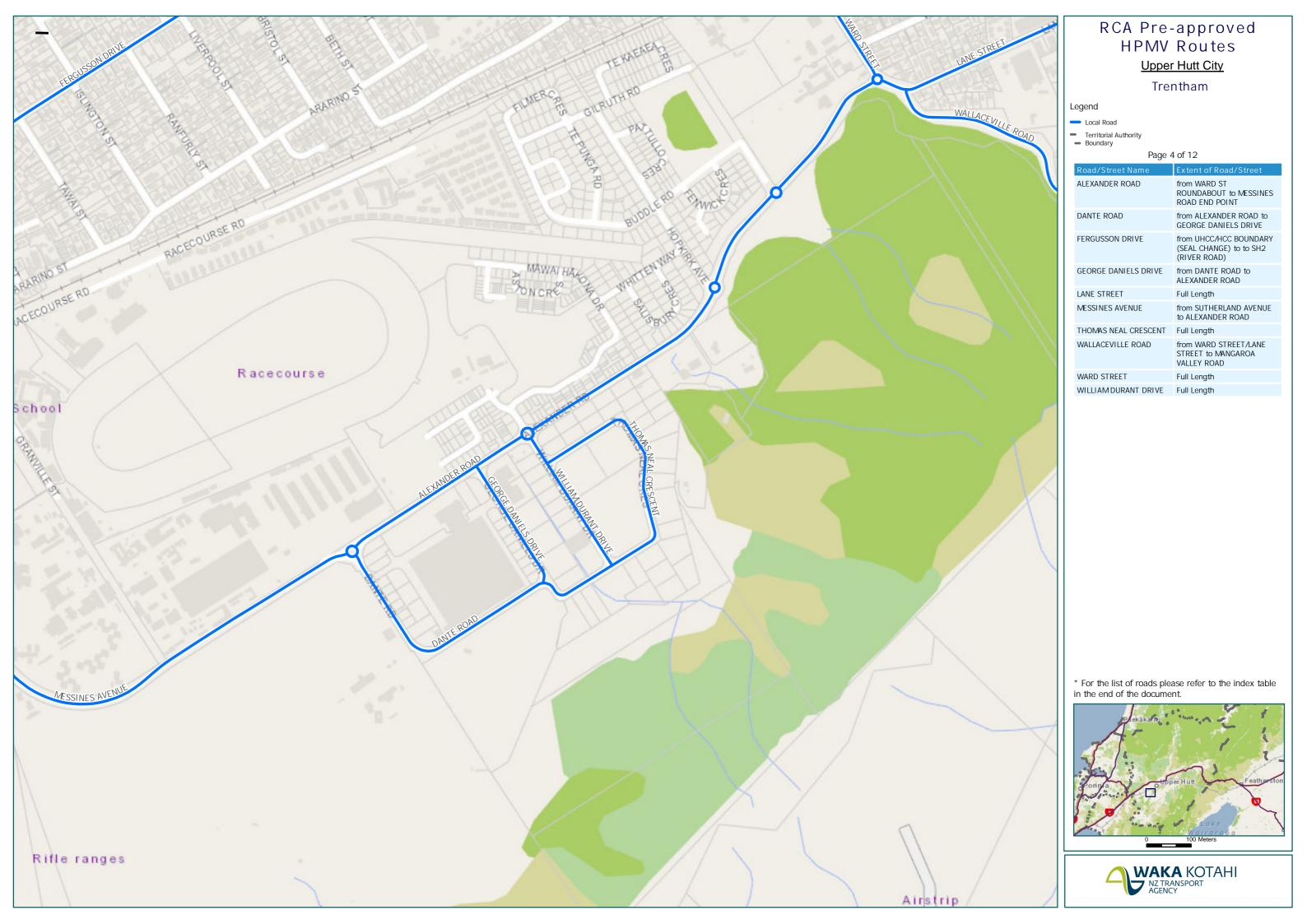
 Territorial Authority Boundary

Page 3 of 12

Road/Street Name	Extent of Road/Street
FERGUSSON DRIVE	from UHCC/HCC BOUNDARY (SEAL CHANGE) to to SH2 (RIVER ROAD)
JUPITER GROVE	Full Length
LANE STREET	Full Length
MASEFIELD STREET	Full Length
MOONSHINE ROAD	Full Length
NI COLAUS STREET	Full Length
REFRESHMENT PLACE	Full Length
WARD STREET	Full Length
WHAKATIKI STREET	Full Length







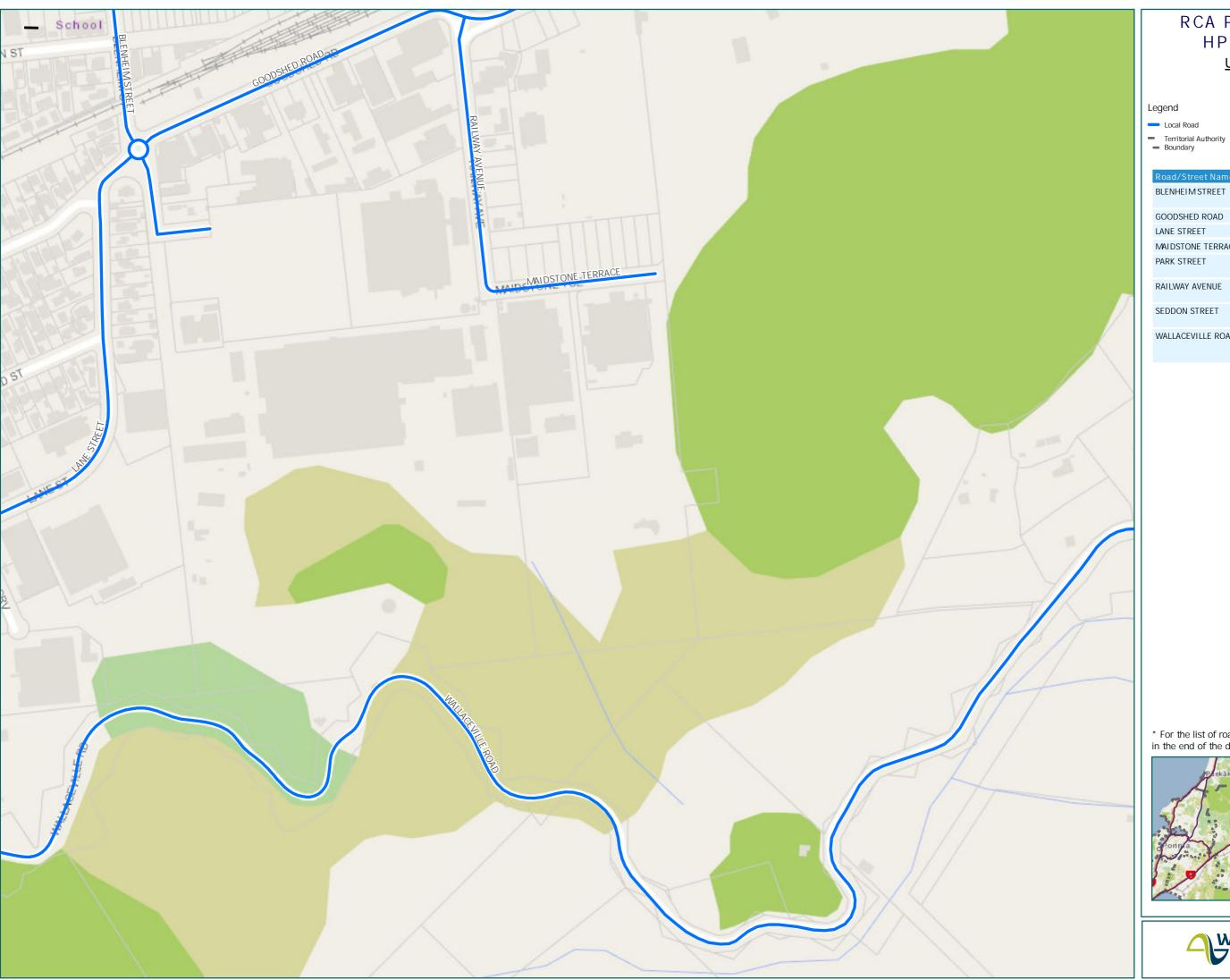
RCA Pre-approved Upper Hutt City Ebdentown Legend Territorial AuthorityBoundary Local Road State Highway Page 5 of 12 -RIVERBANK STREET HUDSON AVE HAZEL ST ELMST VICTORIA ST School CECIL ST OAK ST KOWHAI ST HAY ST MCPARLAND ST SINCLAIR ST CAIRO ST School QUEEN STREET Upper Hutt PRINCE STREET MAIN ST

HPMV Routes

Road/Street Name	Extent of Road/Street
FERGUSSON DRIVE	from UHCC/HCC BOUNDARY (SEAL CHANGE) to to SH2 (RIVER ROAD)
GEANGE STREET	Full length
GIBBONS STREET	from SH2 to MAIN ST ROUNDABOUT
MAIN STREET	Full Length
MUMBY SERVICE LANE	Full length
PARK STREET	from KING CHARLES DRIVE to RAILWAY AVENUE
PINE AVE	Full length
PRINCES STREET	Full length
QUEEN STREET	from Pine Ave to Gibbs Lane
RIVERBANK STREET	Full length
SAVAGE CRESCENT	from Pine Ave to 15 Savage Cres
THOMPSON SERVICE LANE	Full length
WAKEFIELD STREET	Full length







RCA Pre-approved HPMV Routes Upper Hutt City

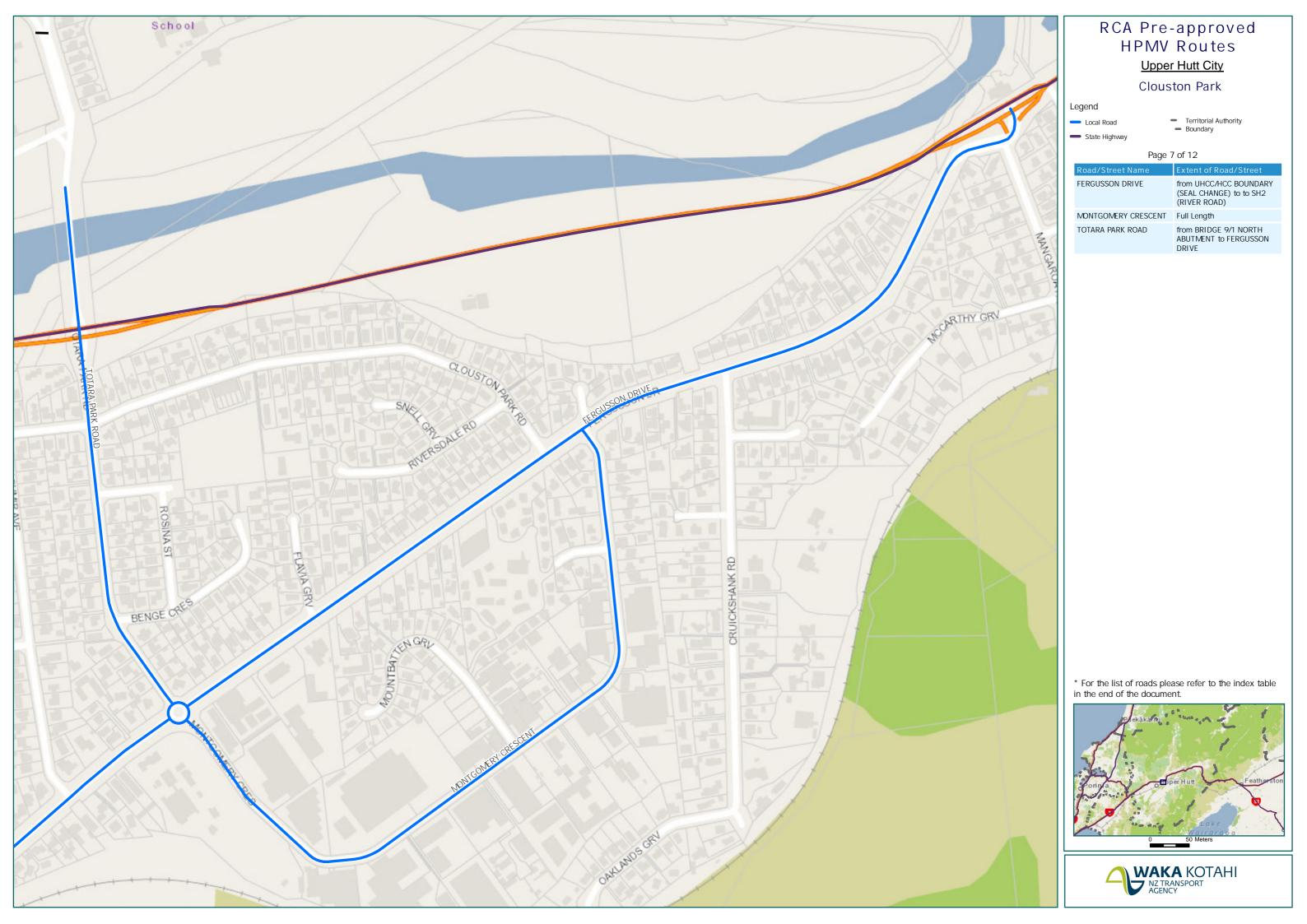
Maidstone

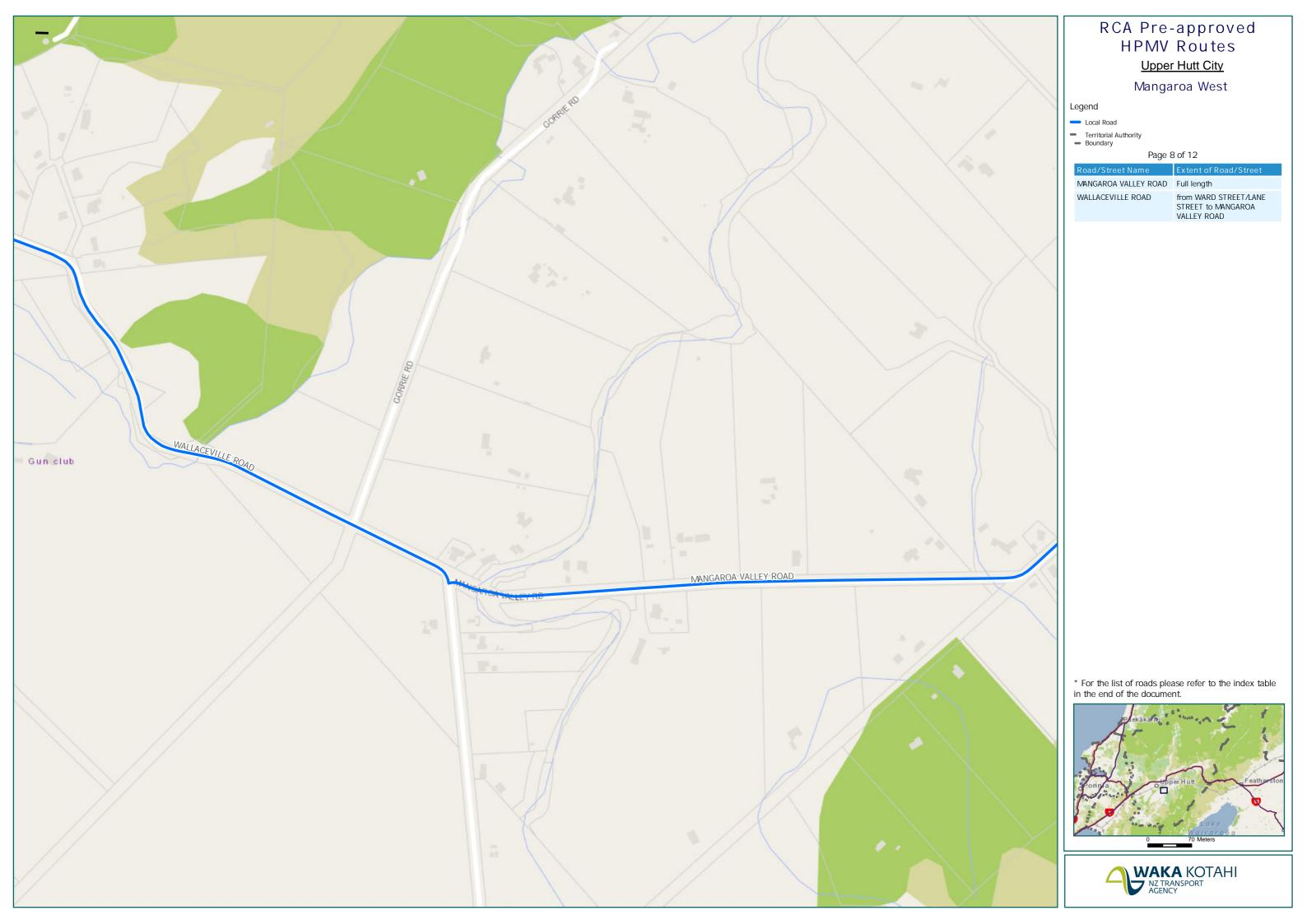
Page 6 of 12

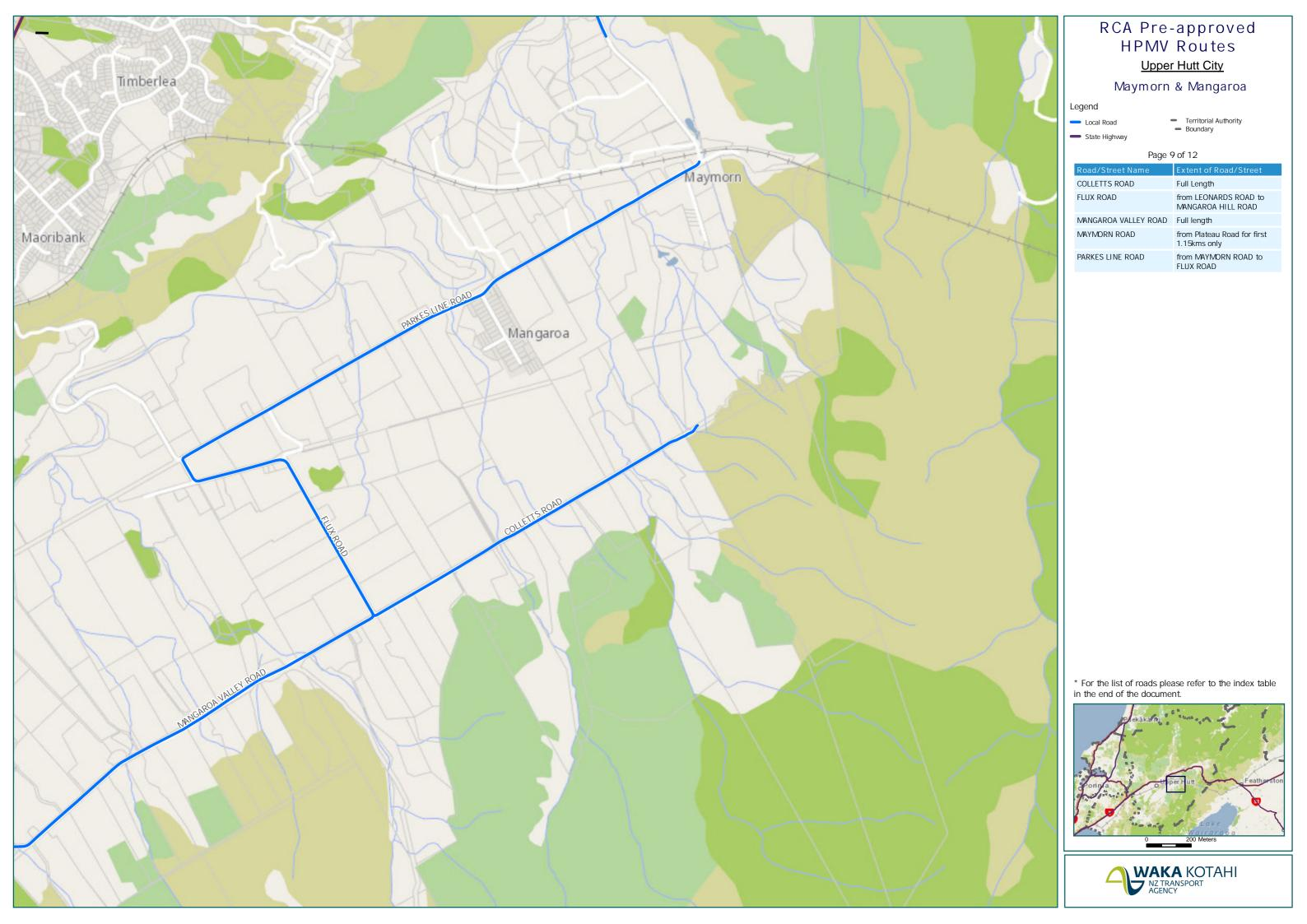
1 age 0 01 12		
Extent of Road/Street		
from FERGUSSON DRIVE to END OF ROAD (GATE)		
Full Length		
Full Length		
Full Length		
from KING CHARLES DRIVE to RAILWAY AVENUE		
from GOODSHED ROAD to MAIDSTONE TERRACE		
from LANE STREET to ROUNDABOUT		
from Ward Street/Lane Street to Mangaroa Valley road		

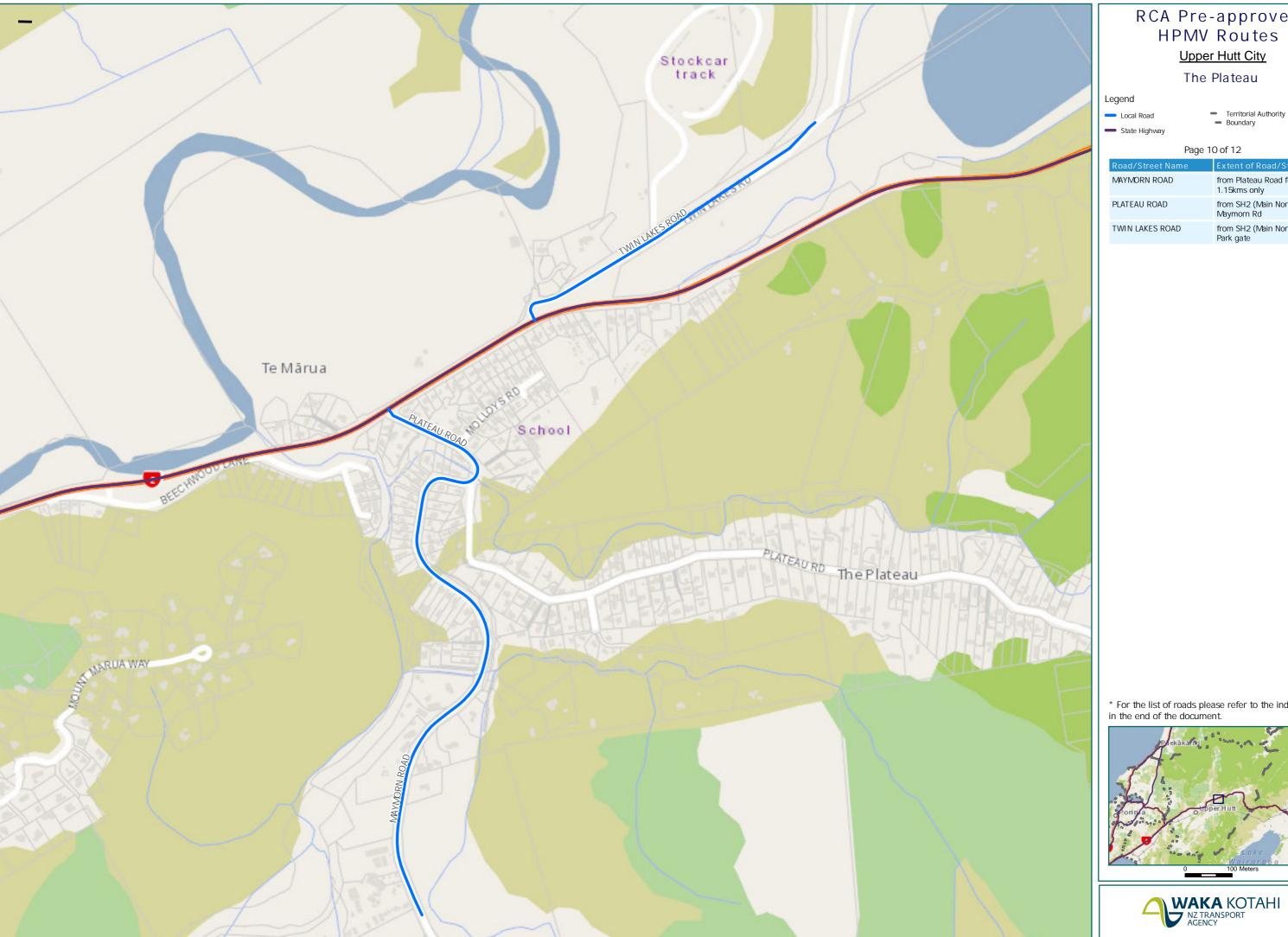










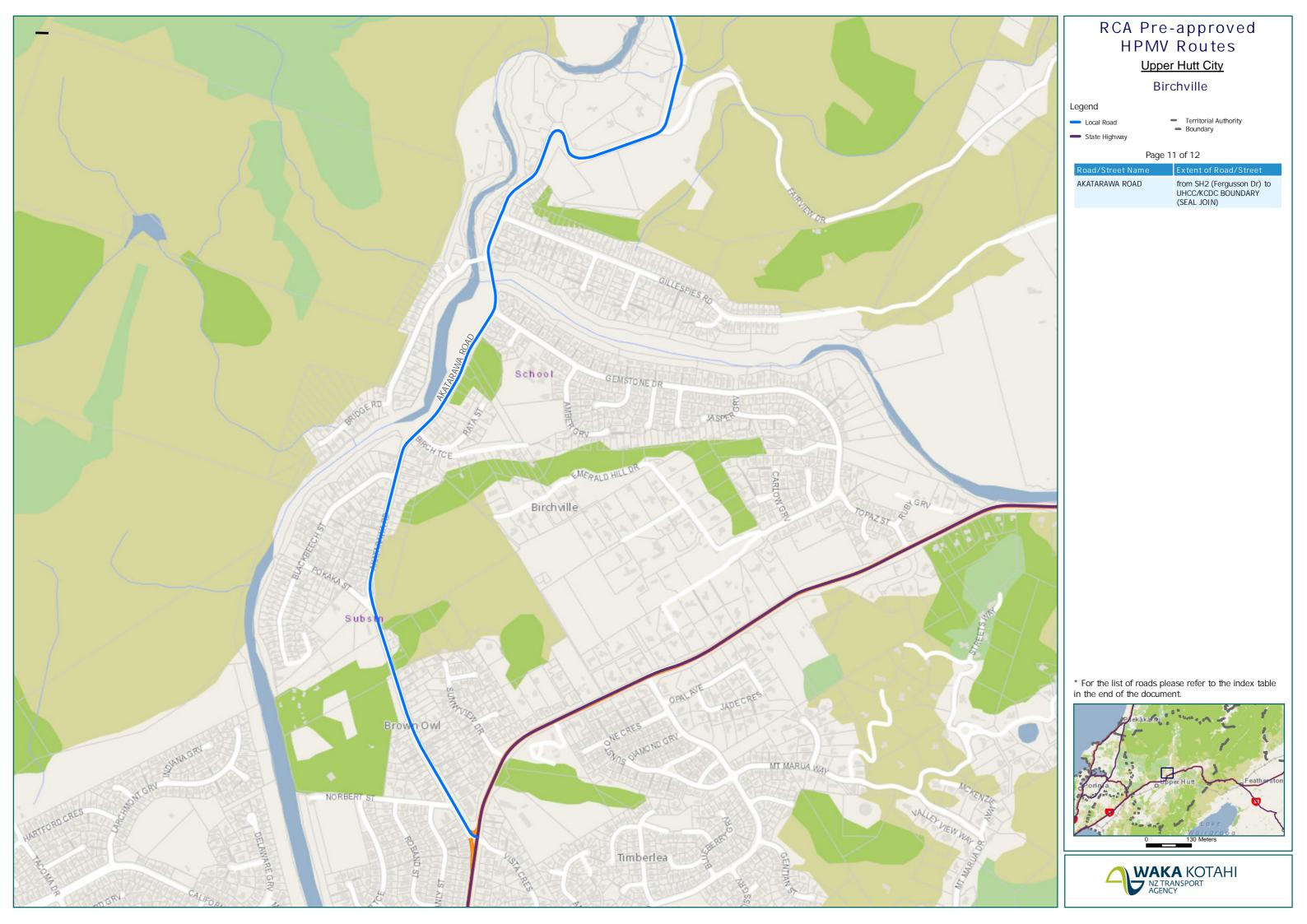


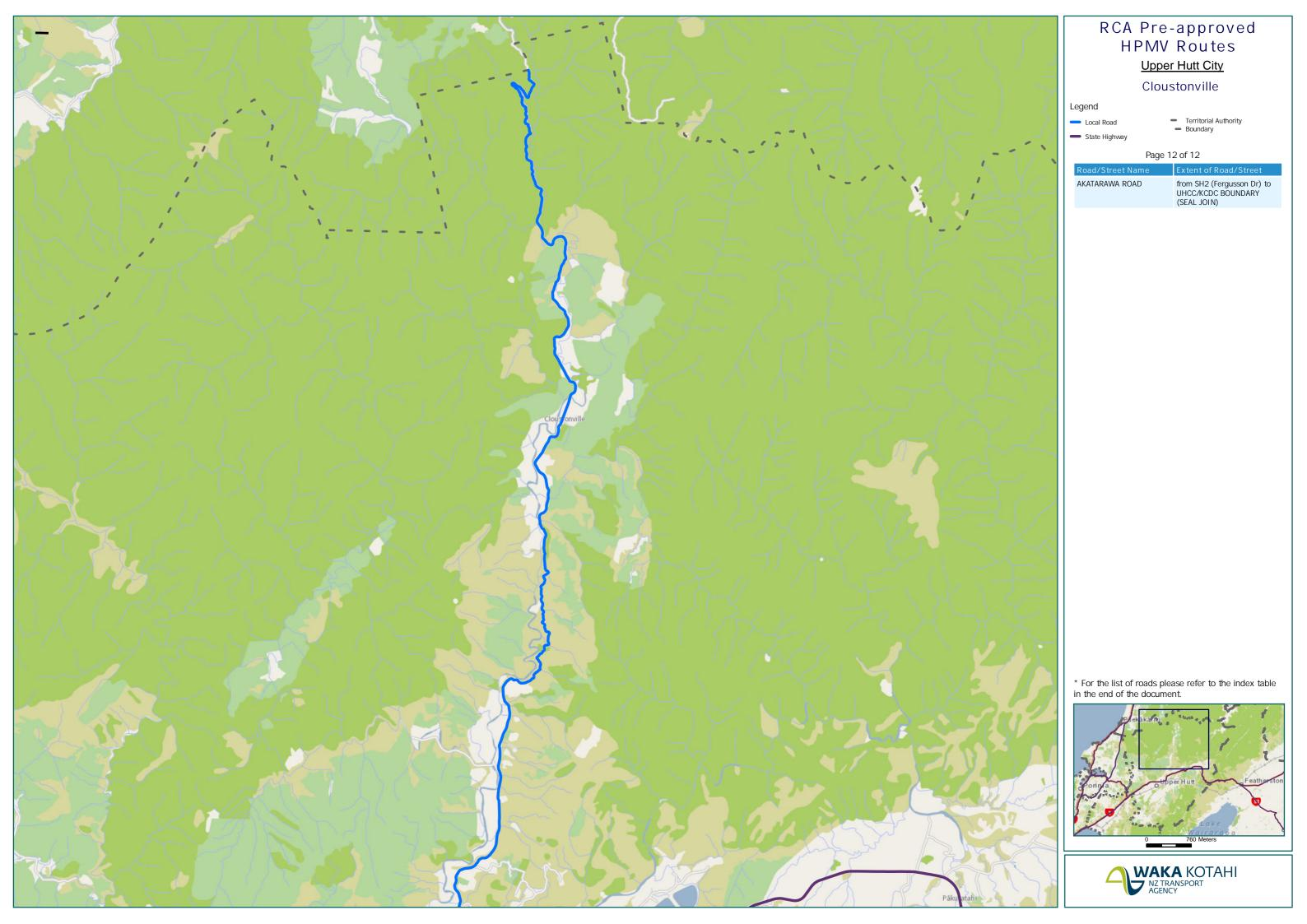
RCA Pre-approved HPMV Routes

Road/Street Name	Extent of Road/Street
MAYMORN ROAD	from Plateau Road for first 1.15kms only
PLATEAU ROAD	from SH2 (Main North Rd) to Maymorn Rd
TWIN LAKES ROAD	from SH2 (Main North Rd) to Park gate









Upper Hutt City Map Index Page

apper mate only map mack rage	
Route Name	Page
AKATARAWA ROAD from SH2 (Fergusson Dr) to UHCC/KCDC BOUNDARY (SEAL JOIN)	11
ALEXANDER ROAD from WARD ST ROUNDABOUT to MESSINES ROAD END POINT	4
BARLEY MOW LANE (Full length)	1
BLENHEIM STREET from FERGUSSON DRIVE to END OF ROAD (GATE)	5
COLLETTS ROAD (Full length)	9
DANTE ROAD from ALEXANDER ROAD to GEORGE DANIELS DRIVE	4
EASTERN HUTT ROAD from UHCC/HCC BOUNDARY (SEAL CHANGE) to EASTERN HUTT/FERGUSSON ROUNDABOUT	1
FERGUSSON DRIVE from UHCC/HCC BOUNDARY (SEAL CHANGE) to to SH2 (RIVER ROAD)	1
FIELD STREET from FERGUSSON DRIVE RDBT to KILN STREET	1
FLUX ROAD from LEONARDS ROAD to MANGAROA HILL ROAD	9
GEANGE STREET (Full length)	5
GEORGE DANIELS DRIVE from DANTE ROAD to ALEXANDER ROAD	4
GIBBONS STREET from SH2 to MAIN ST ROUNDABOUT	5
GOODSHED ROAD (Full length)	6
JUPITER GROVE (Full length)	3
KILN ST/SYLVAN WAY ROUNDABOUT (Full length)	1
KILN STREET from Kiln Street to Whitemans Road	1
LANE STREET (Full length)	4
MAIDSTONE TERRACE (Full length)	6
MAIN STREET (Full length)	5
MANGAROA VALLEY ROAD (Full length)	8
MASEFIELD STREET (Full length)	3
MAYMORN ROAD from Plateau Road for first 1.15kms only	10
MESSINES AVENUE from SUTHERLAND AVENUE to ALEXANDER ROAD	2
MONTGOMERY CRESCENT (Full length)	7
MOONSHINE ROAD (Full length)	3
MUMBY SERVICE LANE (Full length)	5
NICOLAUS STREET (Full length)	3
PARK STREET from KING CHARLES DRIVE to RAILWAY AVENUE	5
PARKES LINE ROAD from MAYMORN ROAD to FLUX ROAD	9
PINE AVE (Full length)	5
PLATEAU ROAD from SH2 (Main North Rd) to Maymorn Rd	10

Route Name	Page
PRINCES STREET (Full length)	5
QUEEN STREET from Pine Ave to Gibbs Lane	5
RAILWAY AVENUE from GOODSHED ROAD to MAIDSTONE TERRACE	6
REFRESHMENT PLACE (Full length)	3
RIVERBANK STREET (Full length)	5
SAVAGE CRESCENT from Pine Ave to 15 Savage Cres	5
SEDDON STREET from LANE STREET to ROUNDABOUT	6
SUTHERLAND AVENUE from FERGUSSON DRIVE to MESSINES AVENUE	2
THOMAS NEAL CRESCENT (Full length)	4
THOMPSON SERVICE LANE (Full length)	5
TOTARA PARK ROAD from BRIDGE 9/1 NORTH ABUTMENT to FERGUSSON DRIVE	7
TWIN LAKES ROAD from SH2 (Main North Rd) to Park gate	10
WAKEFIELD STREET (Full length)	5
WALLACEVILLE ROAD from WARD STREET/LANE STREET to MANGAROA VALLEY ROAD	4
WARD STREET (Full length)	3
WHAKATIKI STREET (Full length)	3
WHITEMANS ROAD from Kiln Street Roundabout to 32 Whitemans Road	2
WILLIAM DURANT DRIVE (Full length)	4