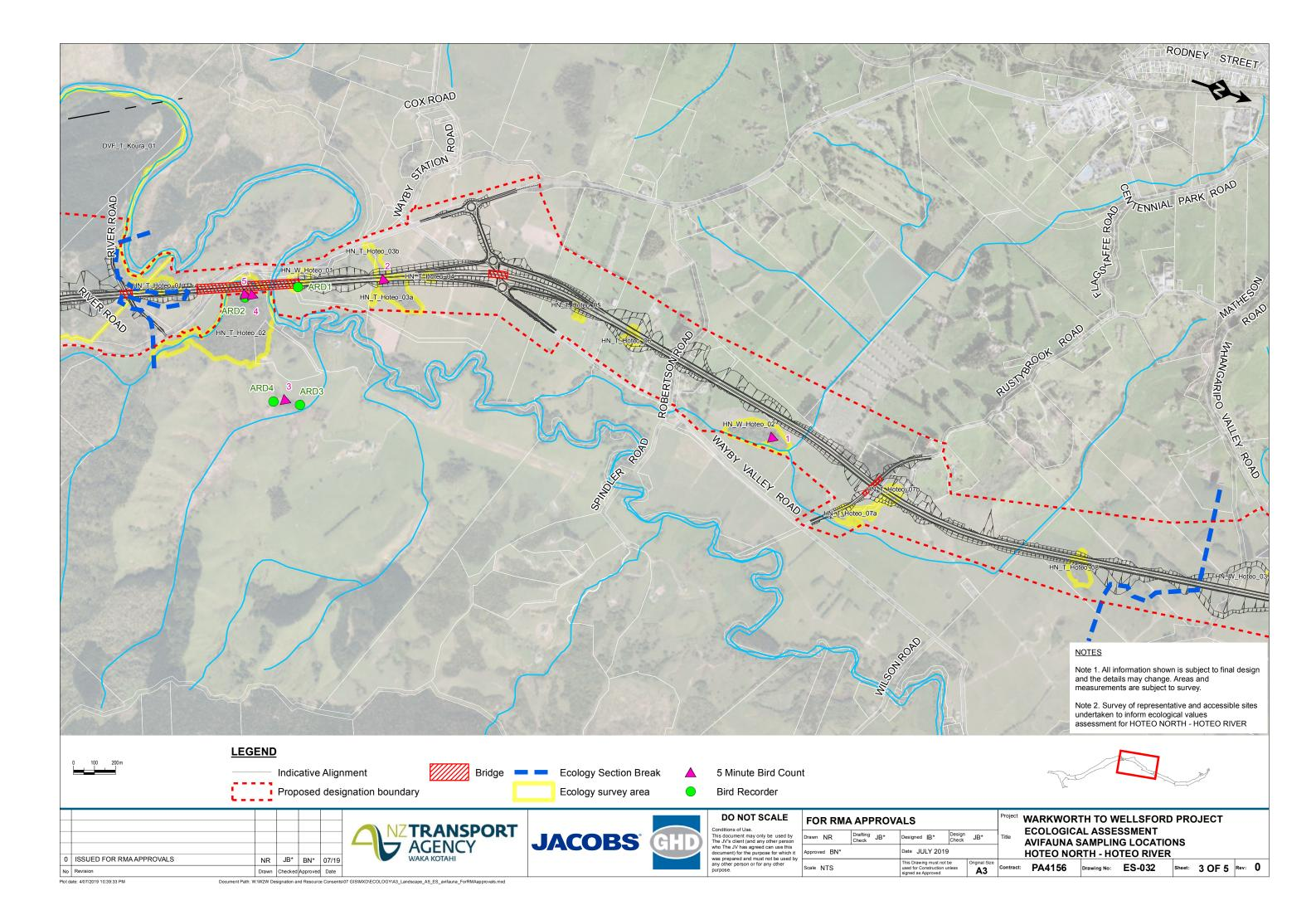
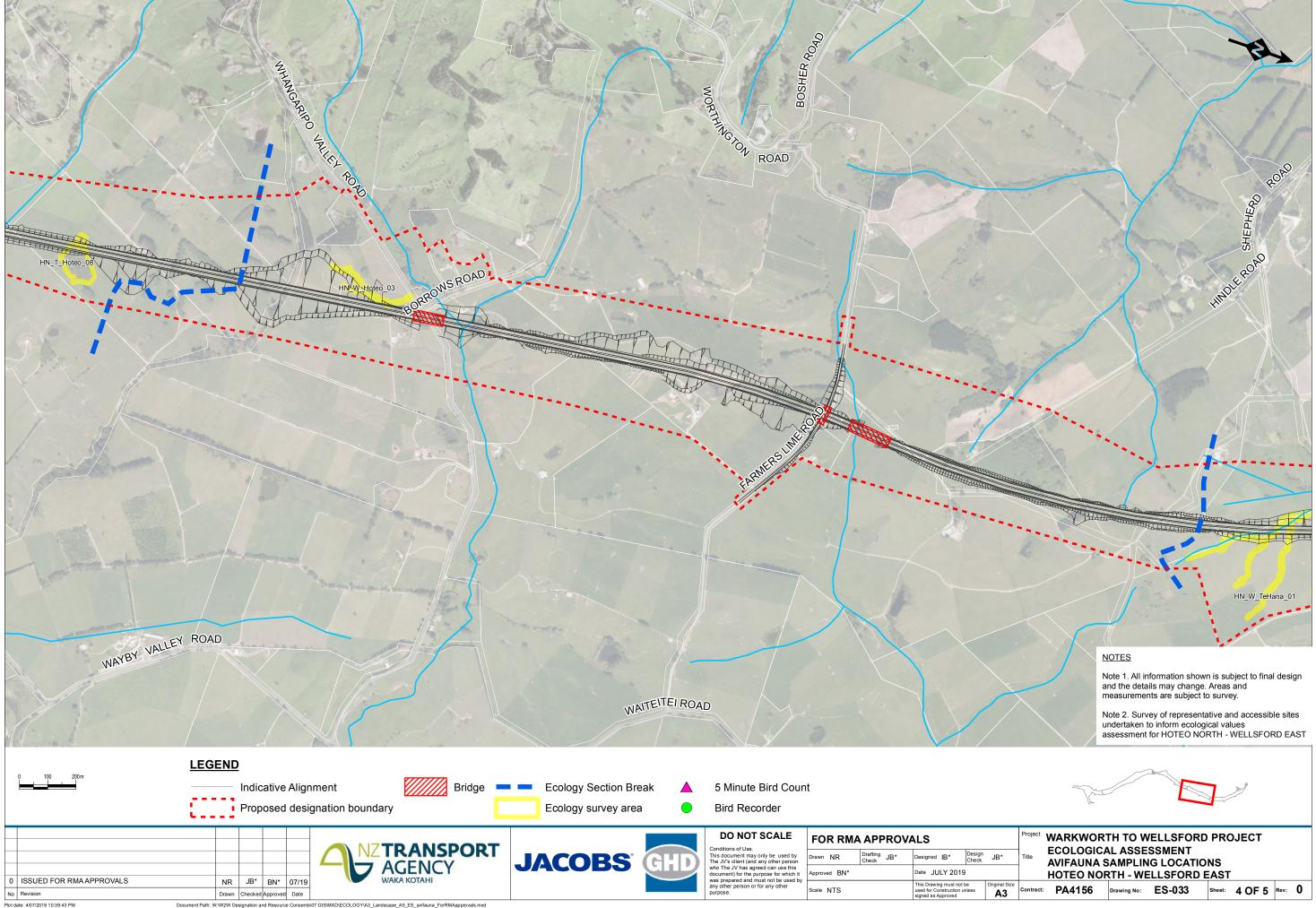
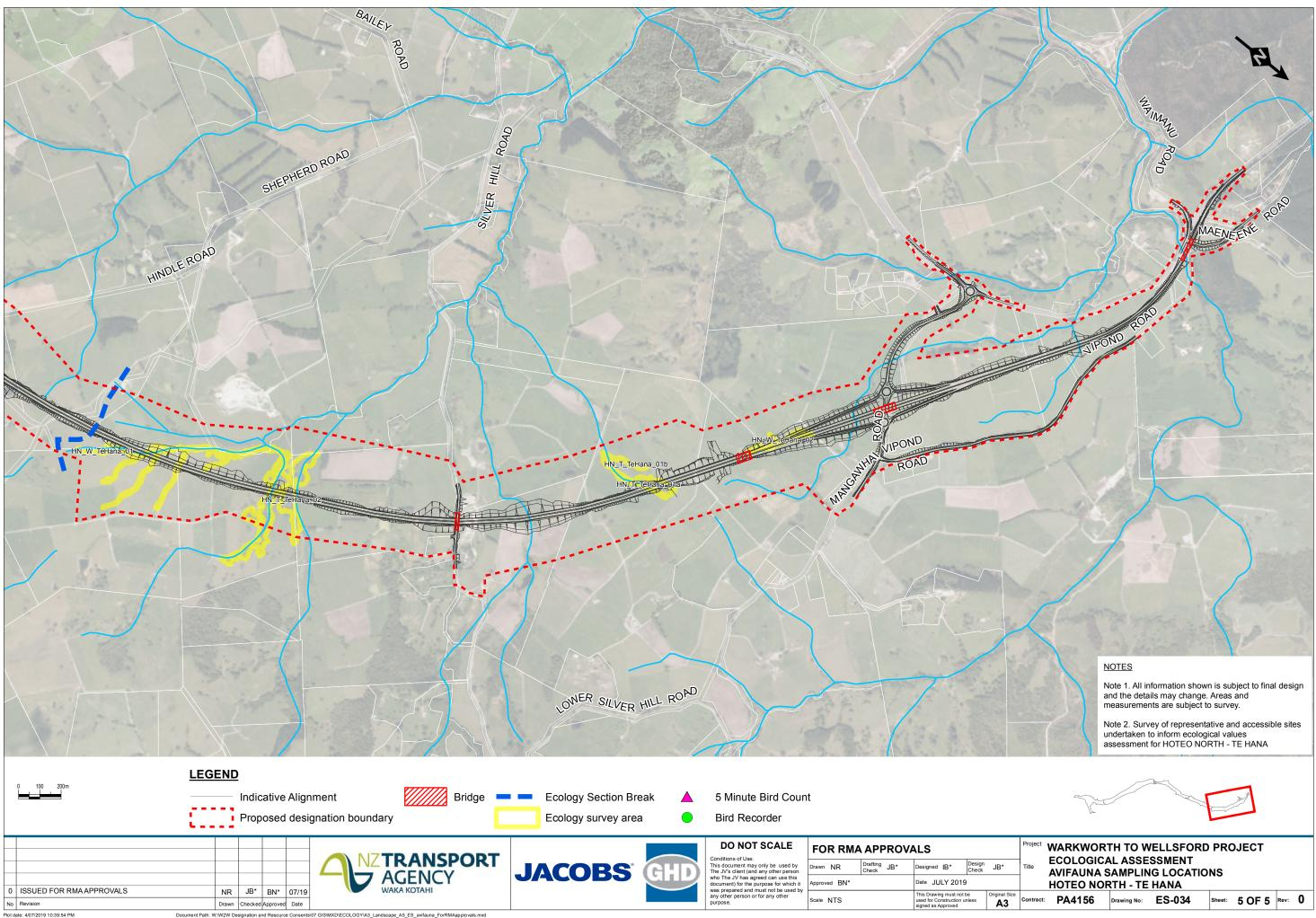


Plot date: 4/07/2019 10:39:21 PM Document Path: W:\W2W Designation and Resource Consents\07 GIS\MXD\ECOLOGY\A3\_Landscape\_A5\_ES\_avifauna\_ForRMAapprovals.mxc







	Project WARKWORTH TO WELLSFORD PROJECT ECOLOGICAL ASSESSMENT AVIFAUNA SAMPLING LOCATIONS HOTEO NORTH - TE HANA							
e	Contract:	PA4156	Drawing No:	ES-034	Sheet:	5 OF 5	Rev:	0