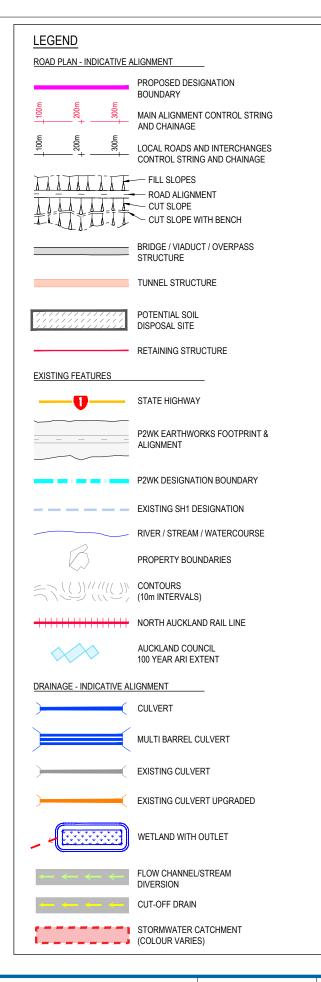

DRAWING NUMBER	DRAWING TITLE
	STORMWATER DRAWINGS
SW-001	OPERATIONAL WATER MANAGEMENT NOTES AND LEGEND - SHEET 1 OF 1
SW-011	OPERATIONAL WATER MANAGEMENT - WATER MANAGEMENT PLAN - SHEET 1 OF 23
SW-012	OPERATIONAL WATER MANAGEMENT - WATER MANAGEMENT PLAN - SHEET 2 OF 23
SW-013	OPERATIONAL WATER MANAGEMENT - WATER MANAGEMENT PLAN - SHEET 3 OF 23
SW-014	OPERATIONAL WATER MANAGEMENT - WATER MANAGEMENT PLAN - SHEET 4 OF 23
SW-015	OPERATIONAL WATER MANAGEMENT - WATER MANAGEMENT PLAN - SHEET 5 OF 23
SW-016	OPERATIONAL WATER MANAGEMENT - WATER MANAGEMENT PLAN - SHEET 6 OF 23
SW-017	OPERATIONAL WATER MANAGEMENT - WATER MANAGEMENT PLAN - SHEET 7 OF 23
SW-018	OPERATIONAL WATER MANAGEMENT - WATER MANAGEMENT PLAN - SHEET 8 OF 23
SW-019	OPERATIONAL WATER MANAGEMENT - WATER MANAGEMENT PLAN - SHEET 9 OF 23
SW-020	OPERATIONAL WATER MANAGEMENT - WATER MANAGEMENT PLAN - SHEET 10 OF 23
SW-021	OPERATIONAL WATER MANAGEMENT - WATER MANAGEMENT PLAN - SHEET 11 OF 23
SW-022	OPERATIONAL WATER MANAGEMENT - WATER MANAGEMENT PLAN - SHEET 12 OF 23
SW-023	OPERATIONAL WATER MANAGEMENT - WATER MANAGEMENT PLAN - SHEET 13 OF 23
SW-024	OPERATIONAL WATER MANAGEMENT - WATER MANAGEMENT PLAN - SHEET 14 OF 23
SW-025	OPERATIONAL WATER MANAGEMENT - WATER MANAGEMENT PLAN - SHEET 15 OF 23
SW-026	OPERATIONAL WATER MANAGEMENT - WATER MANAGEMENT PLAN - SHEET 16 OF 23
SW-027	OPERATIONAL WATER MANAGEMENT - WATER MANAGEMENT PLAN - SHEET 17 OF 23
SW-028	OPERATIONAL WATER MANAGEMENT - WATER MANAGEMENT PLAN - SHEET 18 OF 23
SW-029	OPERATIONAL WATER MANAGEMENT - WATER MANAGEMENT PLAN - SHEET 19 OF 23
SW-030	OPERATIONAL WATER MANAGEMENT - WATER MANAGEMENT PLAN - SHEET 20 OF 23
SW-031	OPERATIONAL WATER MANAGEMENT - WATER MANAGEMENT PLAN - SHEET 21 OF 23
SW-032	OPERATIONAL WATER MANAGEMENT - WATER MANAGEMENT PLAN - SHEET 22 OF 23
SW-033	OPERATIONAL WATER MANAGEMENT - WATER MANAGEMENT PLAN - SHEET 23 OF 23





- 1. THE ALIGNMENT IS INDICATIVE ONLY.
- ALL MEASUREMENTS ARE IN METRES UNLESS OTHERWISE STATED.
- ALL NAMED ROADS ARE ASSUMED TO BE PUBLIC UNLESS STATED OTHERWISE.
- AERIAL IMAGE FROM AUCKLAND COUNCIL AERIAL SURVEY, 2012.
- DIGITAL TERRAIN MODEL IS COMBINED FROM AERIAL SURVEY (AUG 2010) & AUCKLAND COUNCIL
- EXISTING PROPERTY BOUNDARIES SOURCED FROM LINZ, MAY 2019 UPDATE.
- ALL STREAMS WILL BE BRIDGED, CULVERTED AND/OR DIVERTED.
- ALL SOIL DISPOSAL SITE LOCATIONS AND SHAPES ARE INDICATIVE ONLY. ALL SOIL DISPOSAL SITE WORKS ARE TO OCCUR OUTSIDE OF ANY STREAM CHANNEL.

## OPERATIONAL WATER MANAGEMENT NOTES

- SOME EXISTING CULVERTS BENEATH STATE HIGHWAY 1 ARE SHOWN, WHERE INDICATIVE DESIGN PROPOSES UPGRADES TO THESE CULVERTS. OTHER EXISTING CULVERTS BENEATH STATE HIGHWAY 1
- 100 YEAR ARI HEADWATER EXTENTS ARE NOT SHOWN AT SOIL DISPOSAL SITES, AS THE FINAL SURFACE PROFILE IS SUBJECT TO DETAILED DESIGN.
- 100 YEAR ARI FLOOD EXTENTS SHOWN ARE BASED ON AUCKLAND COUNCIL GIS LAYER, JULY 2013, AND THEREFORE ARE WITHOUT THE PROJECT IN PLACE.
- WATER MANAGEMENT IS NOT SHOWN FOR ACCESS TRACKS, SUCH AS THOSE PROVIDING ACCESS TO THE INDICATIVE ALIGNMENT WITHIN THE FORESTRY AREA. CROSS DRAINAGE IS TO BE MANAGED BY CULVERTING. LONGITUDINAL DRAINAGE IS TO BE MANAGED BY VEGETATED ROADSIDE DRAINS.
- NO CULVERTS LONGER THAN 30m WILL BE LOCATED IN A SIGNIFICANT ECOLOGICAL AREA (SEA) AS IDENTIFIED IN THE AUCKLAND UNITARY PLAN. CULVERTS LOCATIONS ARE INDICATIVE ONLY.
- 6. CULVERT INFORMATION REFER TO CULVERT SUMMARY TABLE IN STORMWATER REPORT.
- WETLAND SHAPE IS INDICATIVE ONLY TO PRESENT PROPOSED LOCATION AND SIZING. SHAPING TO CONTOURS IS SUBJECT TO DETAILED DESIGN
- STREAM DIVERSIONS AND CUT OFF DRAINS ARE BASED OFF EXISTING CONTOURS, WHERE A SOIL DISPOSAL SITE IS TO BE USED, THE STREAM DIVERSION OR CUT OFF DRAIN SHALL BE AMENDED TO

0	ISSUED FOR RMA APPROVALS	WAS	FCW*	BN*	07/19
No	Revision Note: * indicates signatures on original issue of drawing or last revision of drawing	Drawn	Checked	Approved	Date





DO NOT SCALE

Conditions of Use.

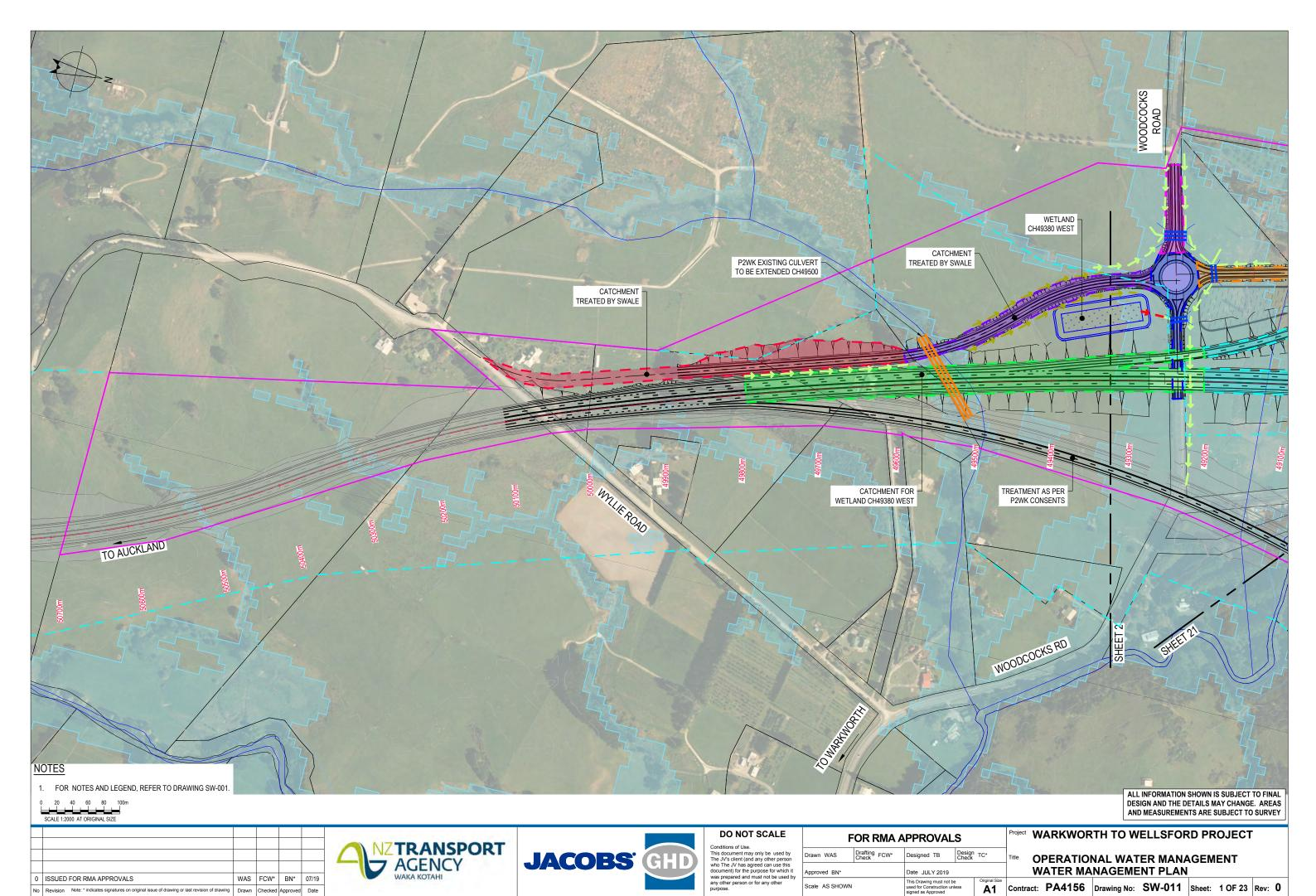
This document may only be used by
The JV's client (and any other person
who The JV has agreed can use this
document) for the purpose for which it
was prepared and must not be used by
any other person or for any other

FOR RMA APPROVALS										
wn WAS	Drafting FCW*	Designed TB	Design Check	TC						
roved BN*		Date JULY 2019								

roject WARKWORTH TO WELLSFORD PROJECT

**OPERATIONAL WATER MANAGEMENT NOTES AND LEGEND** 

Contract: PA4156 Drawing No: SW-001 Sheet: 1 OF 1 Rev: 0



Plot Date: 3 July 2019 - 2:00 PM

