NOTES

- DESIGN SHOWN IS A CONCEPT FOR PURPOSES OF ASSESSING ACTUAL AND POTENTIAL EFFECTS ON THE ENVIRONMENT. ALL INFORMATION SHOWN IS SUBJECT TO FURTHER DESIGN AND THE DETAILS MAY CHANGE WITHIN THE PARAMETERS OF ANY RMA APPROVALS. AREAS AND MEASUREMENTS SUBJECT TO SURVEY.
- 2. SHARED USE PATH (SUP) DETAILING, CONNECTION POINTS AND CROSSING DETAILS ARE TO BE ADDED AS DESIGNS PROGRESS.
- 3. INDICATIVE SEAL WIDENING IS SHOWN ON SOME HORIZONTAL CURVES WITH ALLOCATION TO MEDIAN OR SHOULDERS TO BE CONFIRMED IN LATER STAGES.
- PLAN SET DOES NOT SHOW ALL HEADLIGHT SCREEN REQUIREMENTS BETWEEN ADJACENT ROAD SECTIONS.
- 5. ROAD MARKINGS ARE INDICATIVE ONLY.
- BRIDGES ARE SHOWN INDICATIVELY ONLY. REFER TO BRIDGE DRAWING SERIES FOR FURTHER DETAILS.
- 7. BRIDGE ABUTMENT LOCATIONS, SKEWS AND WINGWALLS ARE INDICATIVE ONLY (INDIVIDUAL BRIDGE PLAN SET TAKES PRECEDENCE).
- 8. SPOIL SITE EXTENTS ARE SHOWN INDICATIVELY AND WILL BE DESIGNED TO BLEND INTO TOPOGRAPHY / PROJECT OUTCOMES AND INTEGRATED WITH LANDSCAPE AND NOISE MITIGATION DESIGN.
- PROPERTY ACCESS SYMBOLS SHOWN ONLY WHERE PROJECT AFFECTS EXISTING ACCESS PROVISIONS.

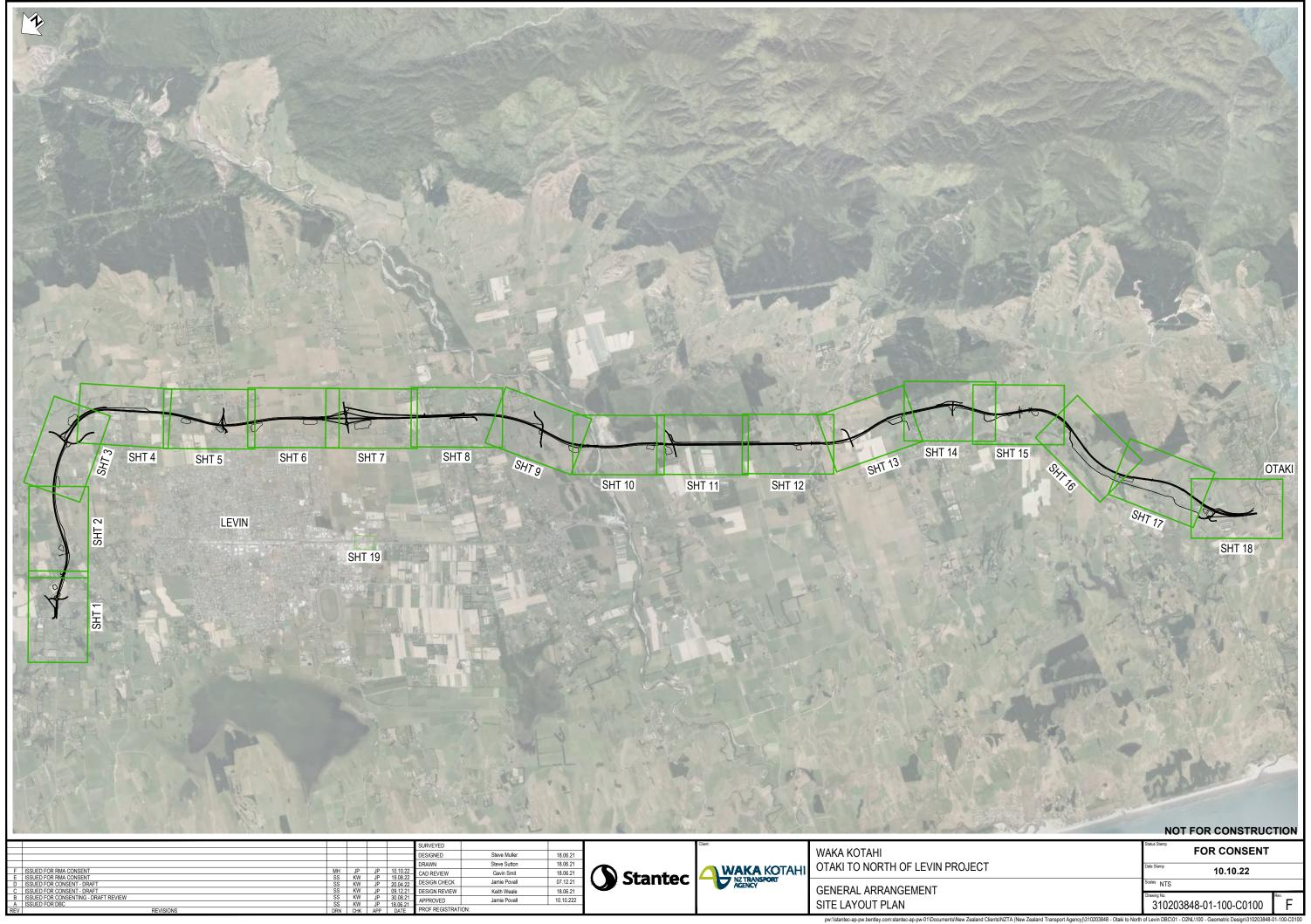
NOT FOR CONSTRUCTION

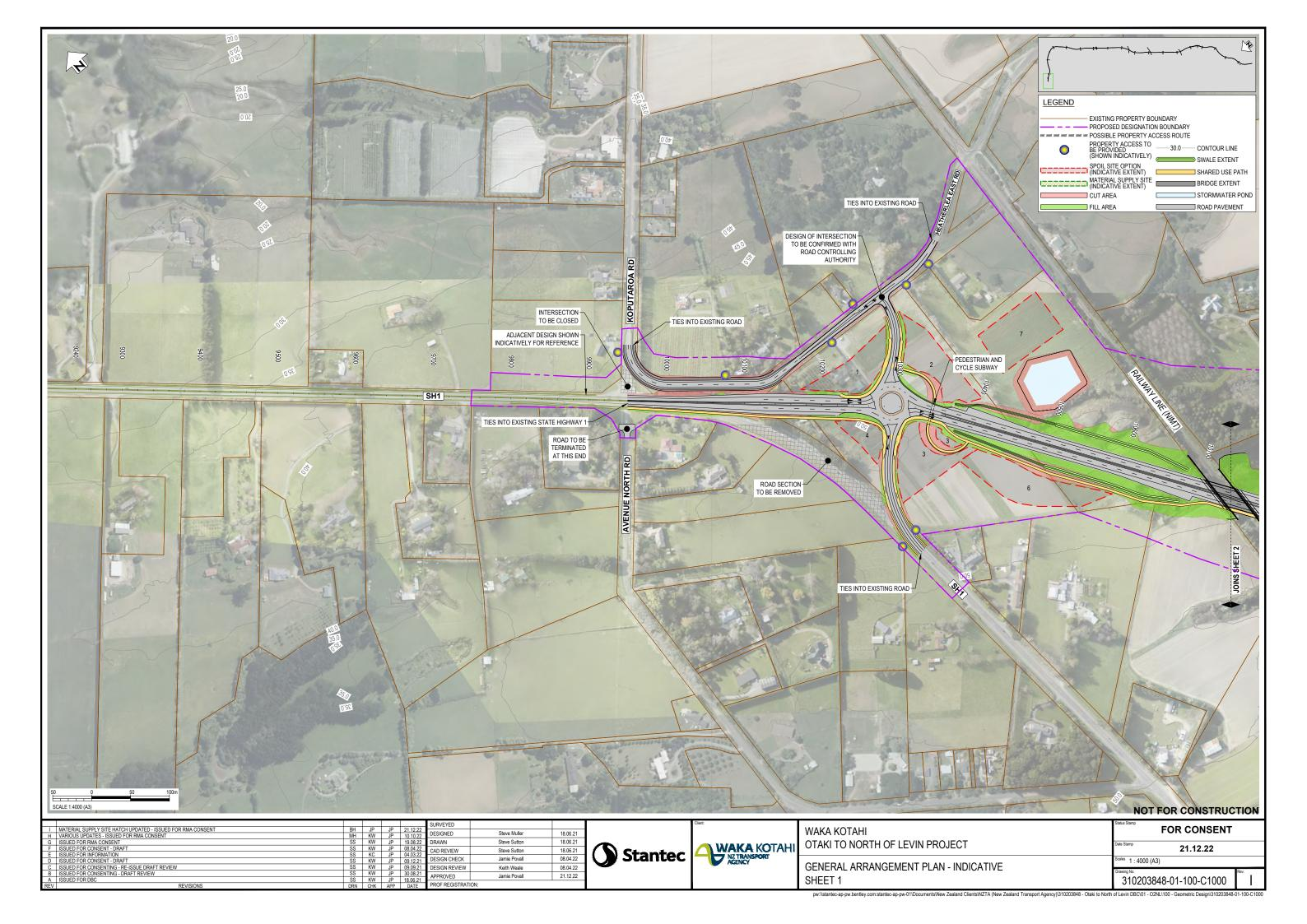
						SURVEYED		
_						DESIGNED	Steve Sutton	18.06.21
						DRAWN	Steve Sutton	18.06.21
						CAD REVIEW	Steve Sutton	07.12.21
						DESIGN CHECK	Jamie Povall	08.04.22
С	ISSUED FOR RMA CONSENT	SS	KW	JP	19.08.22	DESIGN REVIEW	Keith Weale	08.04.22
В	ISSUED FOR CONSENT - DRAFT ISSUED FOR CONSENT - DRAFT	SS	KW	JP	08.04.22	APPROVED	Jamie Povall	19.08.22
REV	REVISIONS	SS DRN	CHK	APP	09.12.21 DATE	PROF REGISTRATI	ON:	

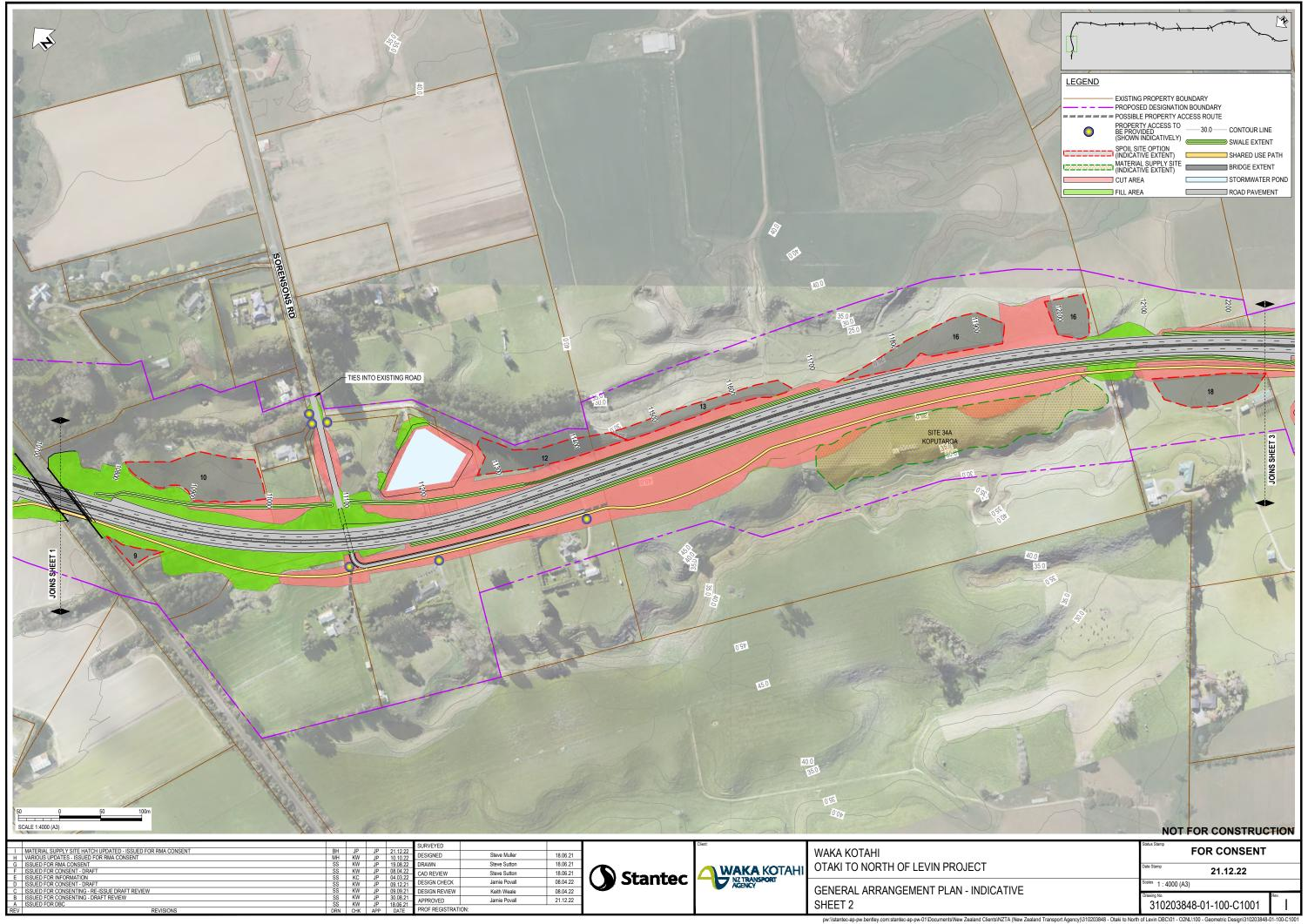


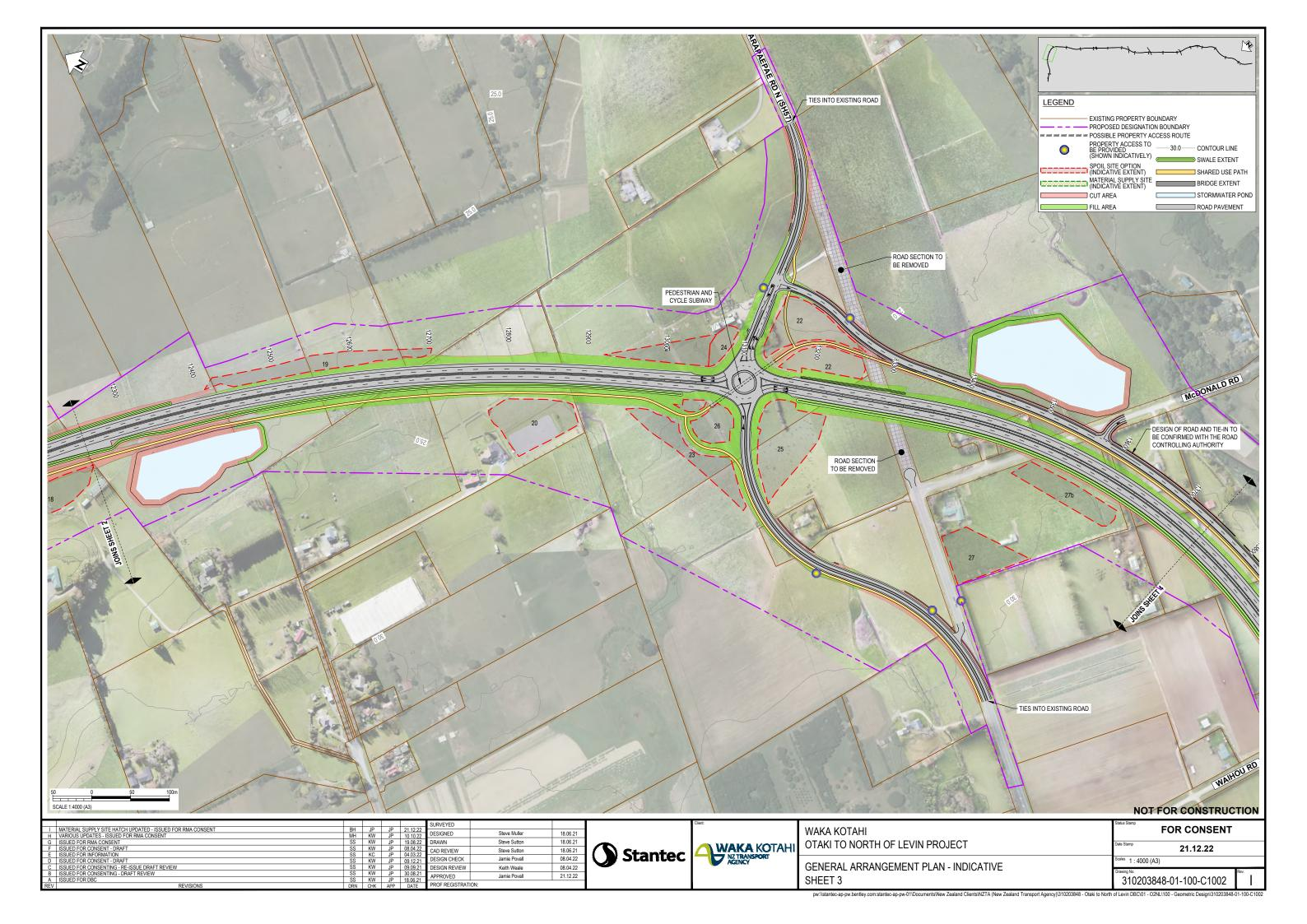


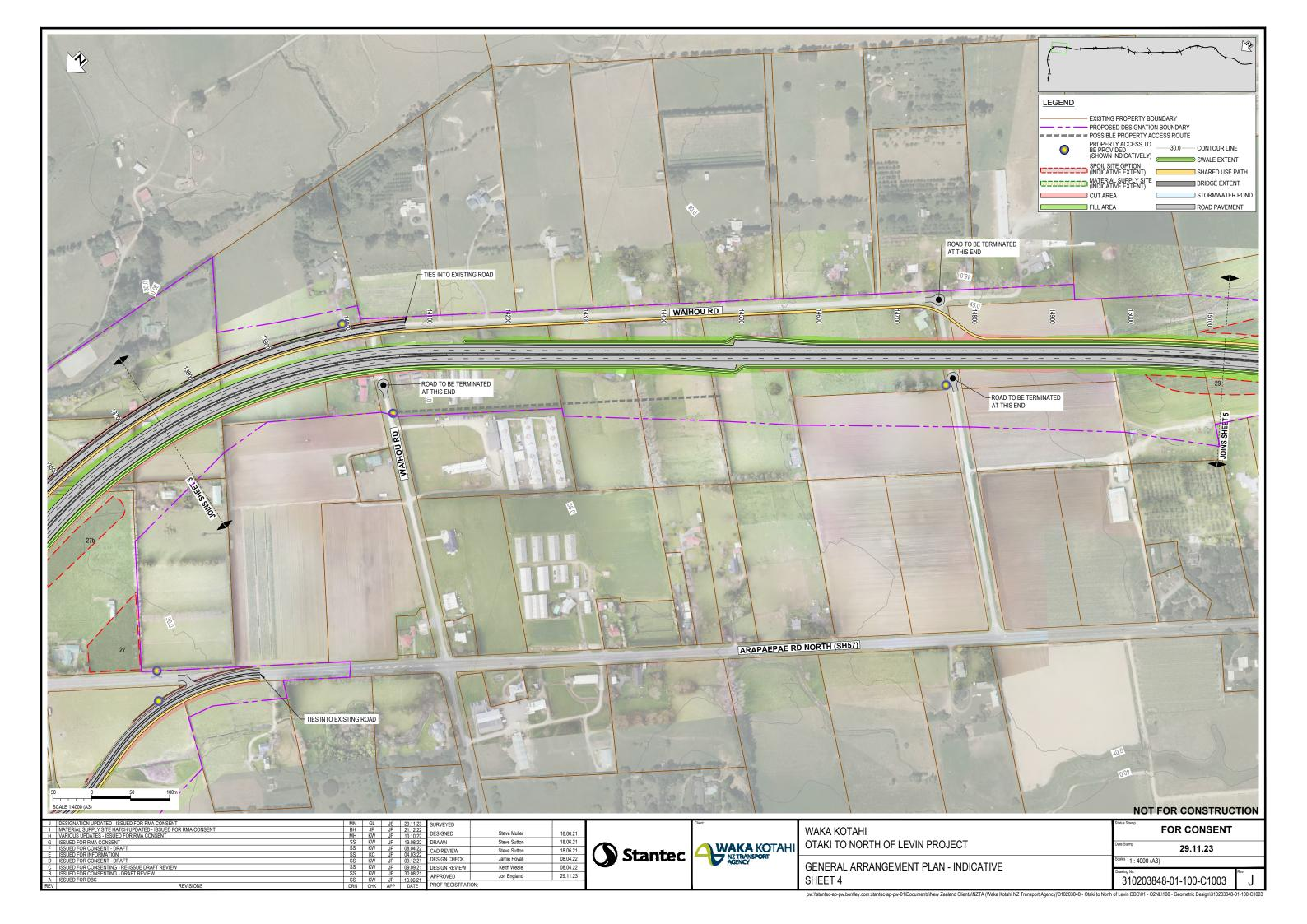
		NOTI ON CONCINCOTI	1014		
	A KOTAHI	FOR CONSENT			
OTAK	OTAKI TO NORTH OF LEVIN PROJECT	Date Stamp 19.08.22			
GENE	RAL ARRANGEMENT PLAN - INDICATIVE	Scales NTS			
	IERAL NOTES	310203848-01-100-C0001	C		
pw.\lstantec-ap-pw.bentley.com:stantec-ap-pw-01\Documents\New Zealand Clients\NZTA (New Zealand Transport Agency)\310203848 - Otaki to North of Levin DBC\01 - OZNL\100 - Geometric Design\310203848-01-100-C0001					

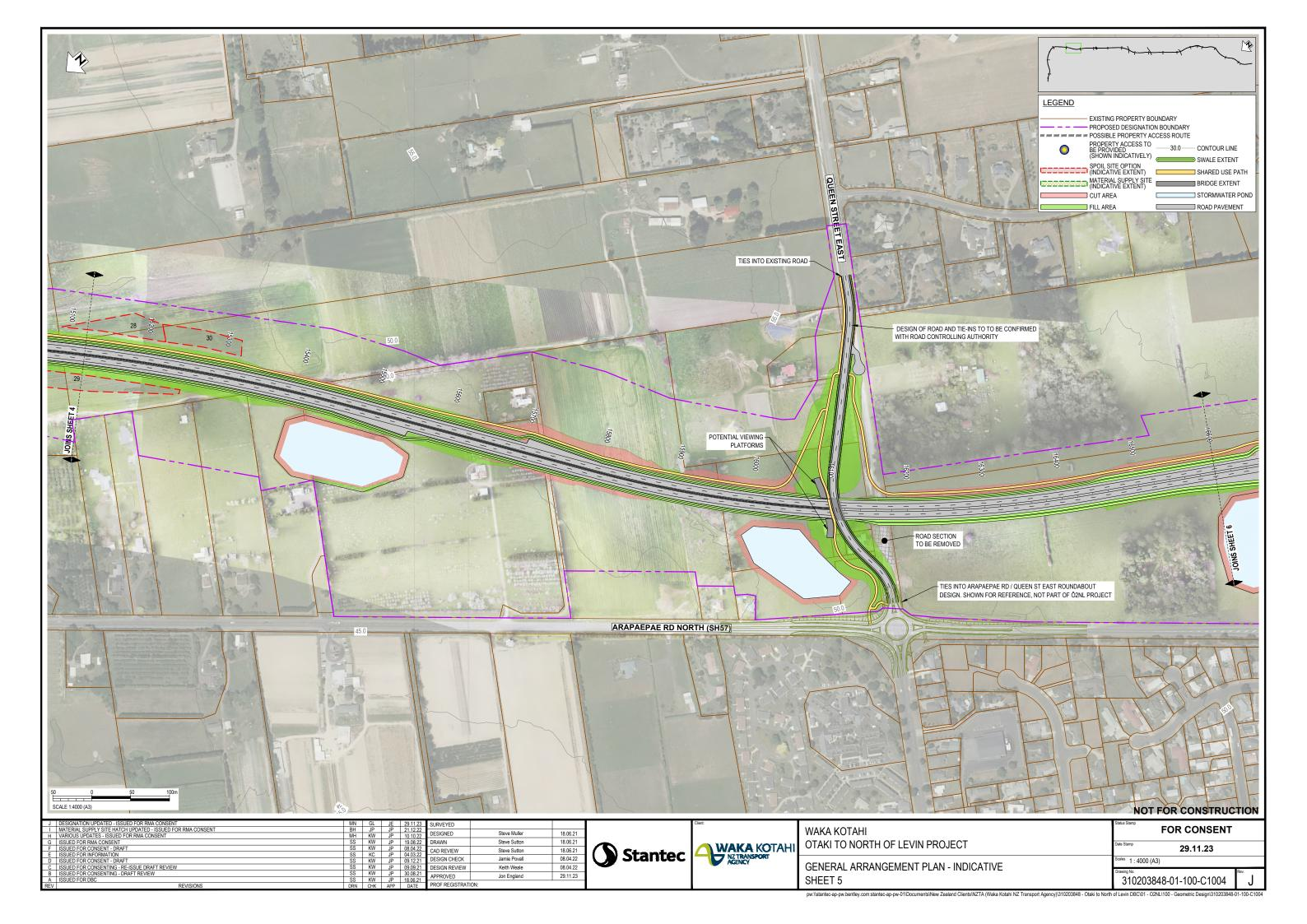


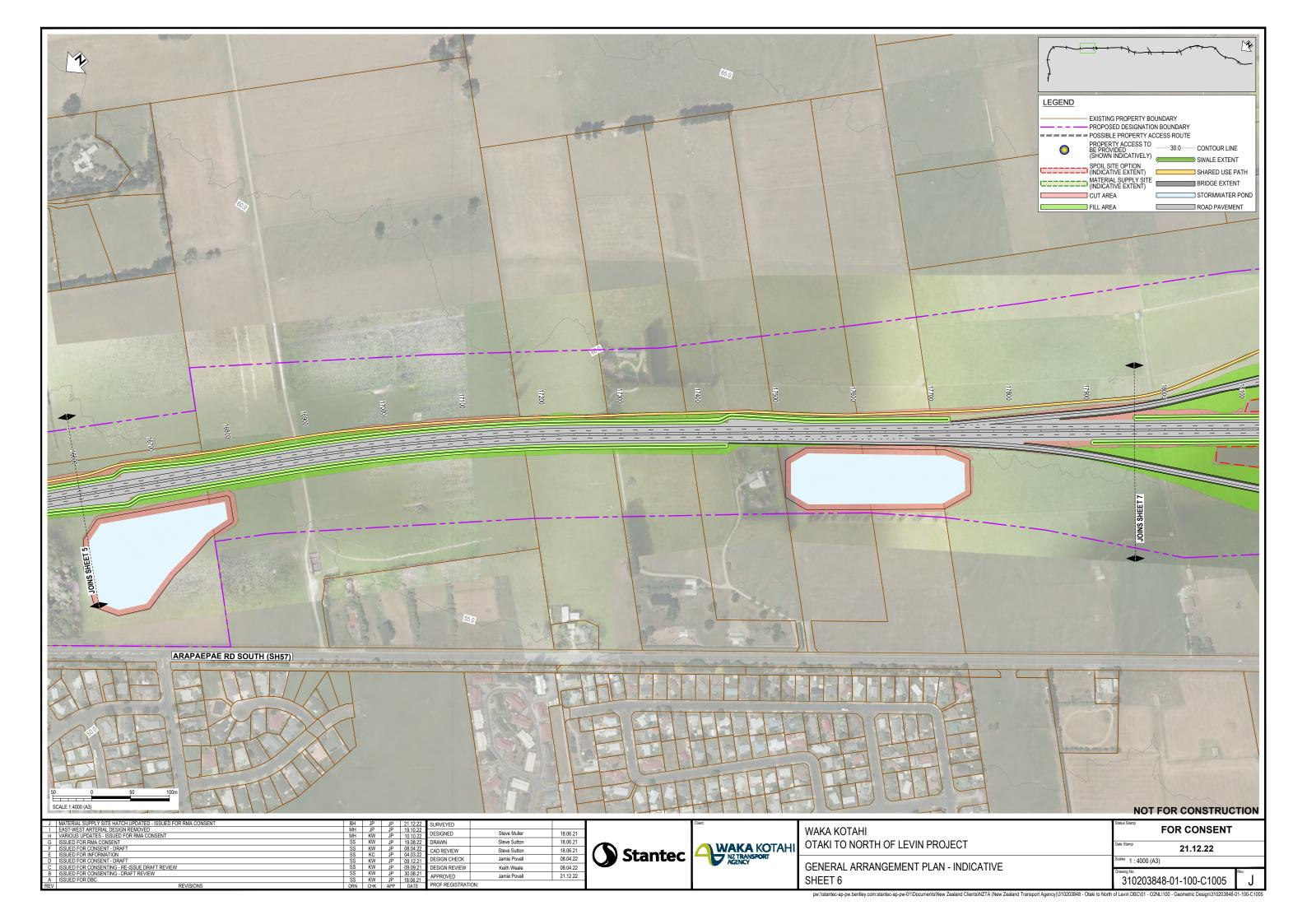


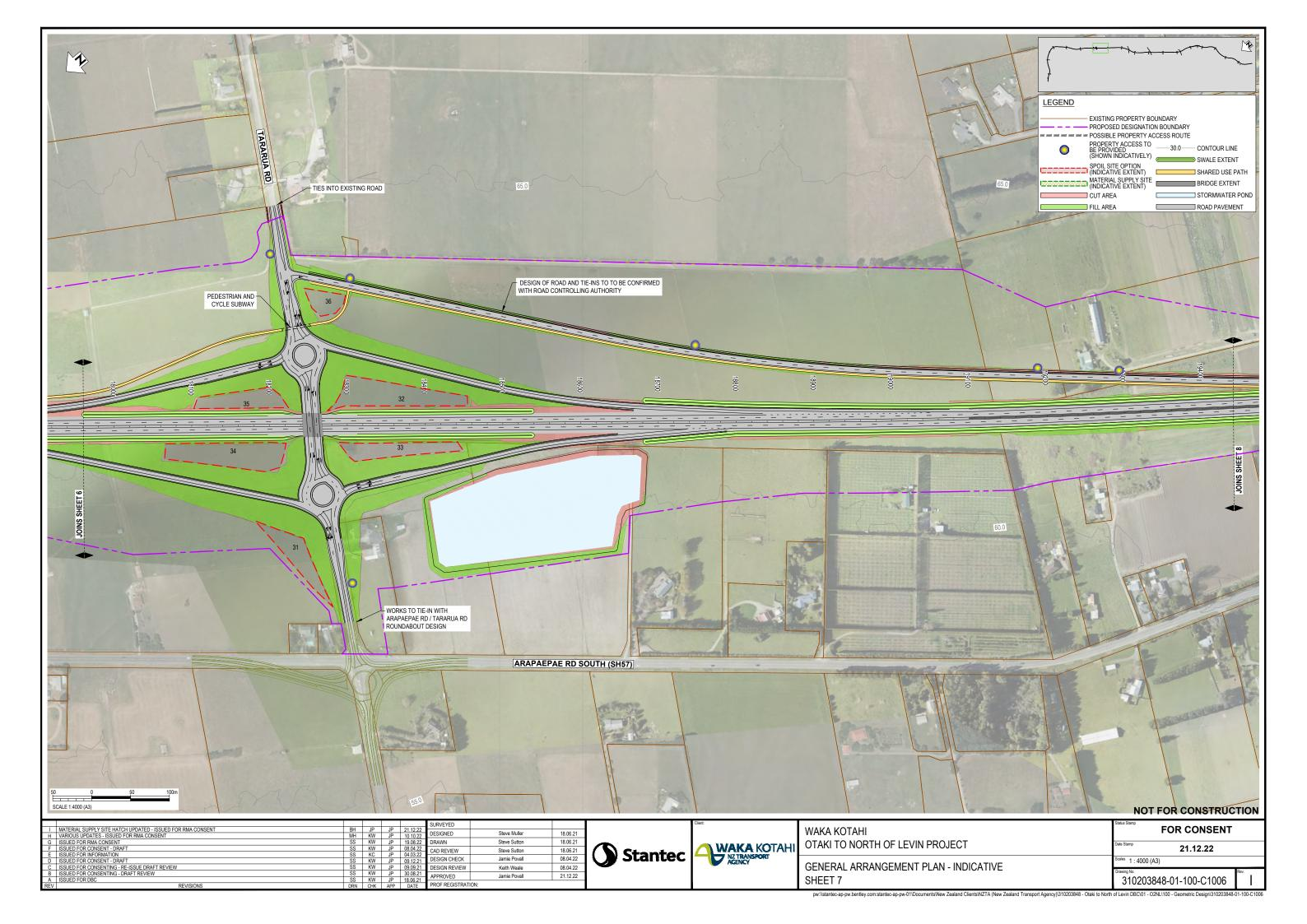


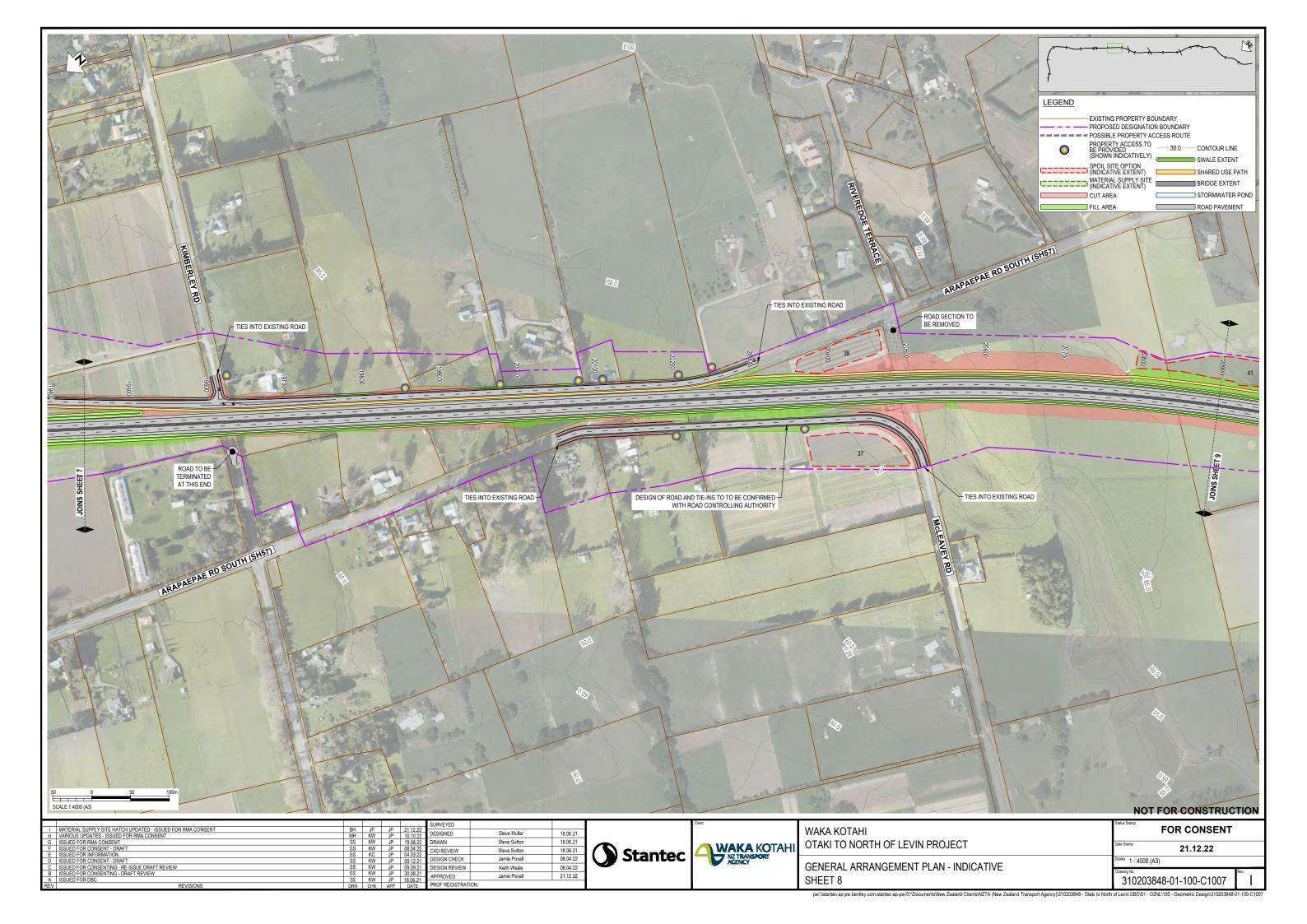


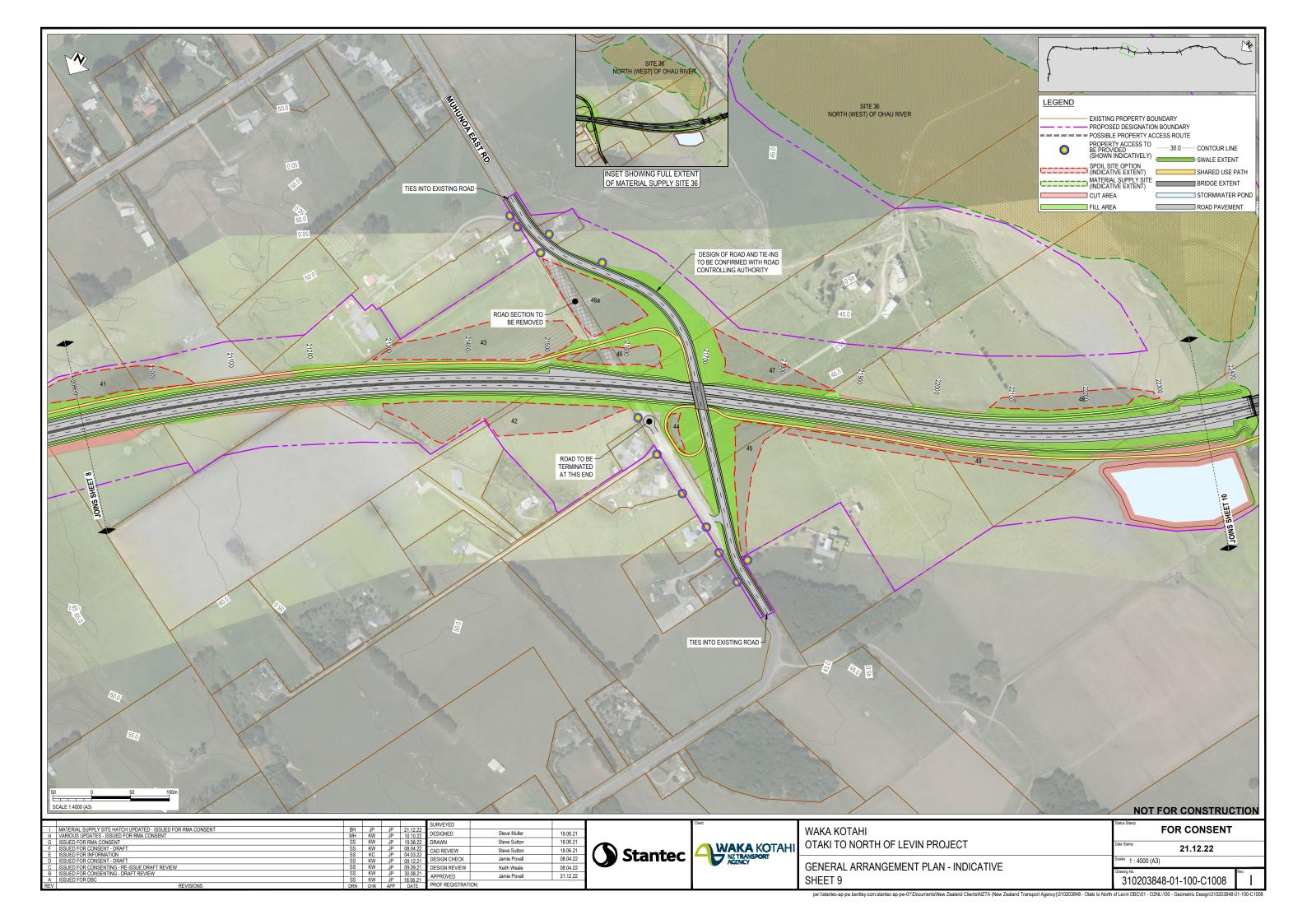


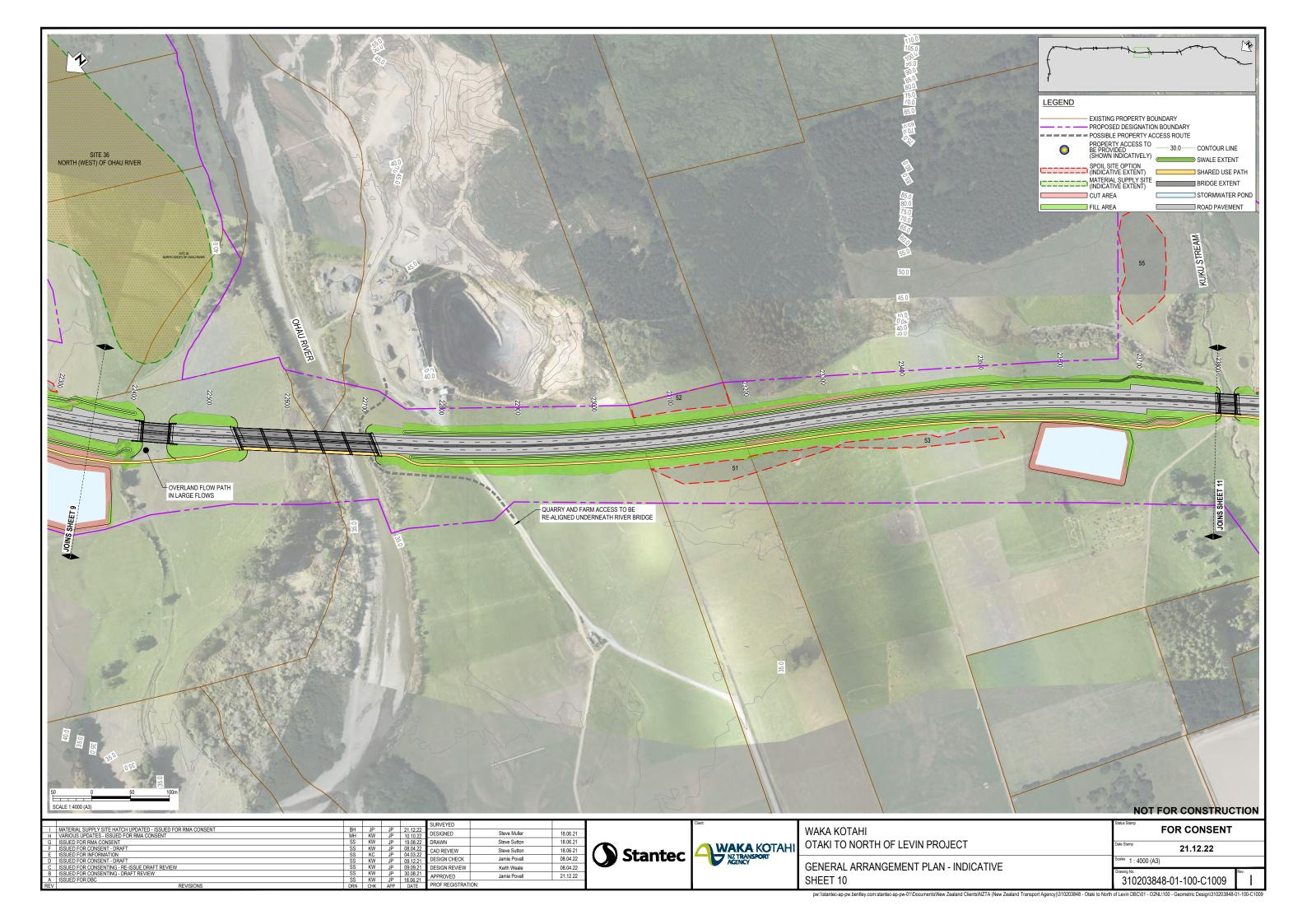


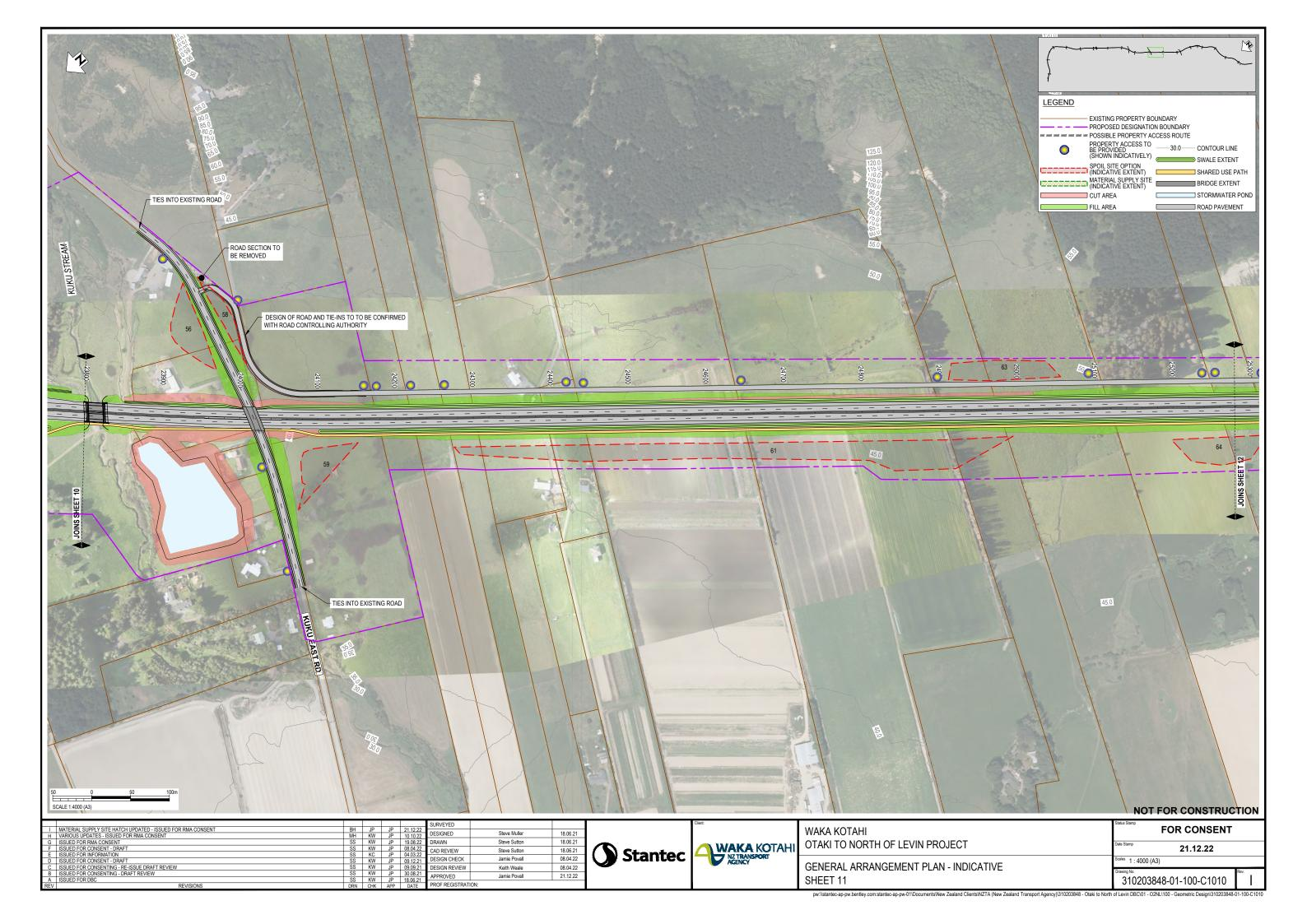


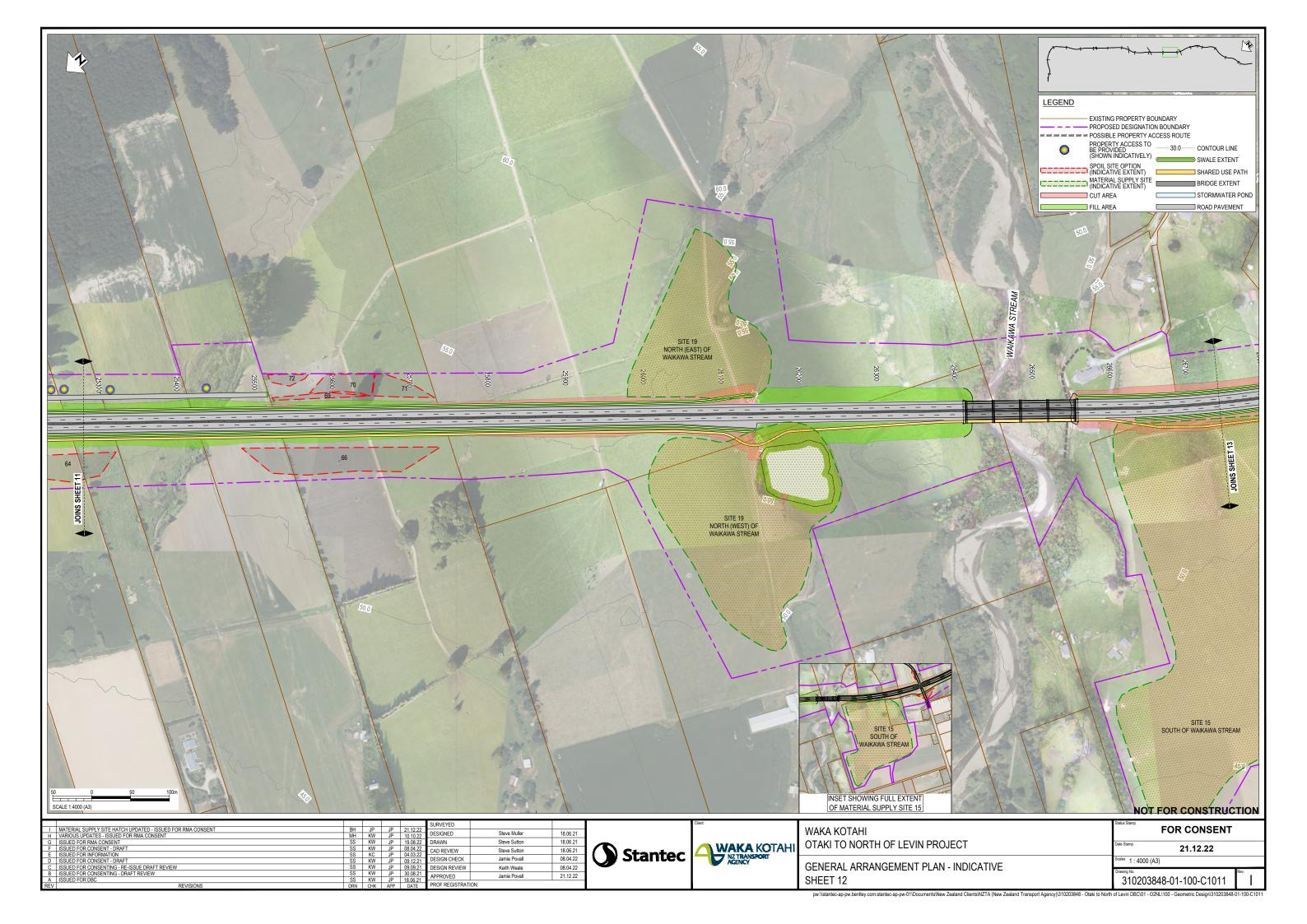


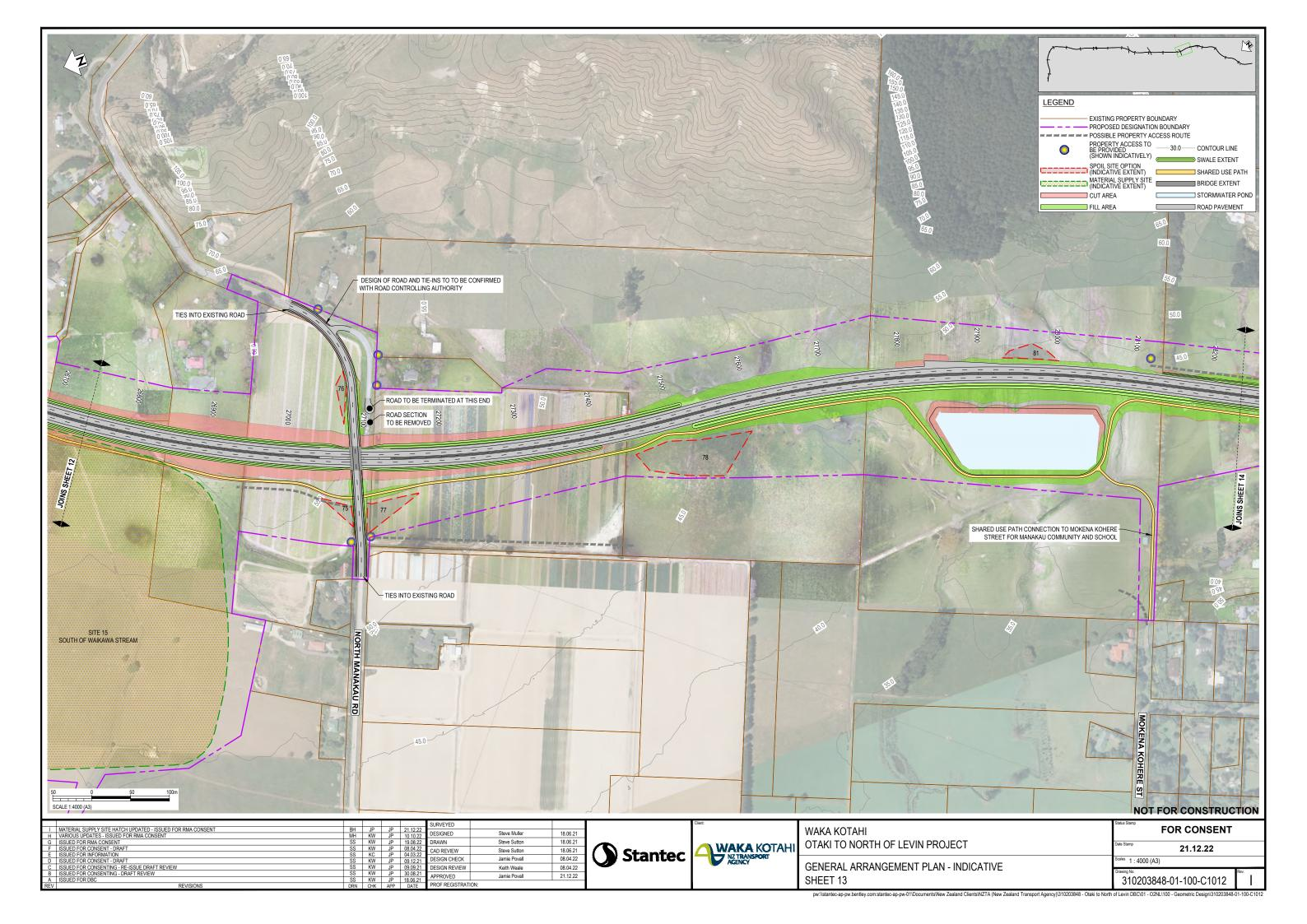


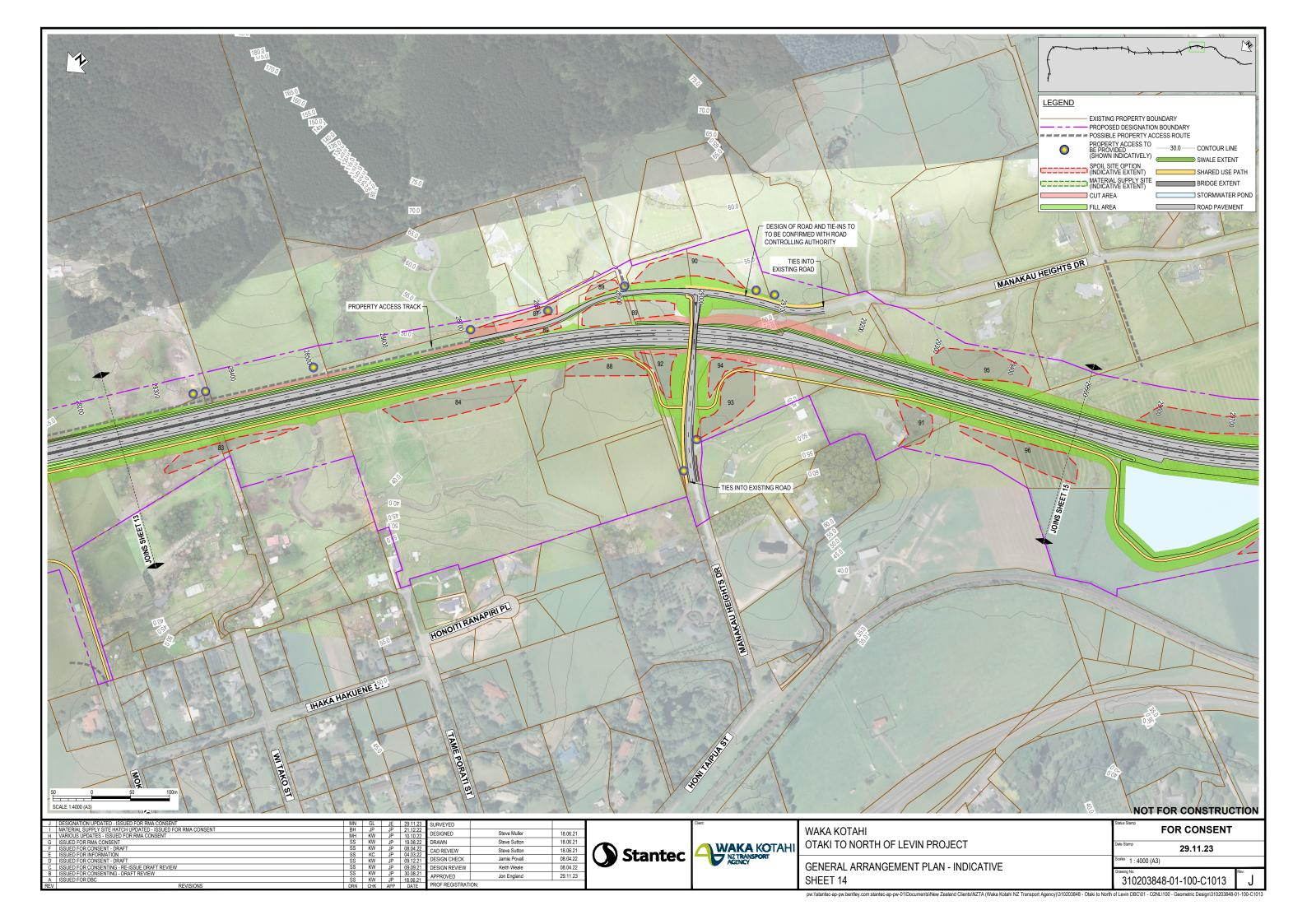


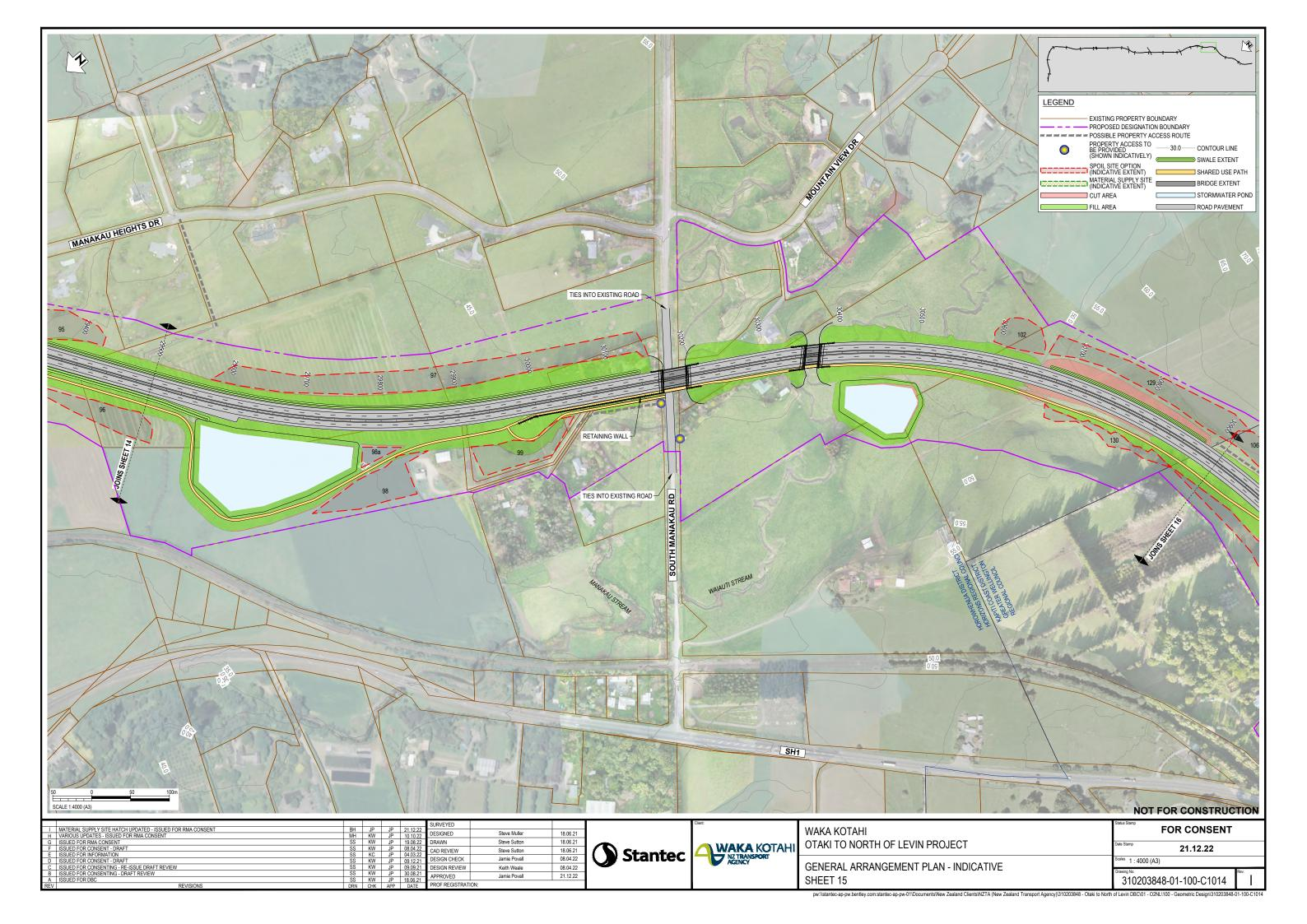


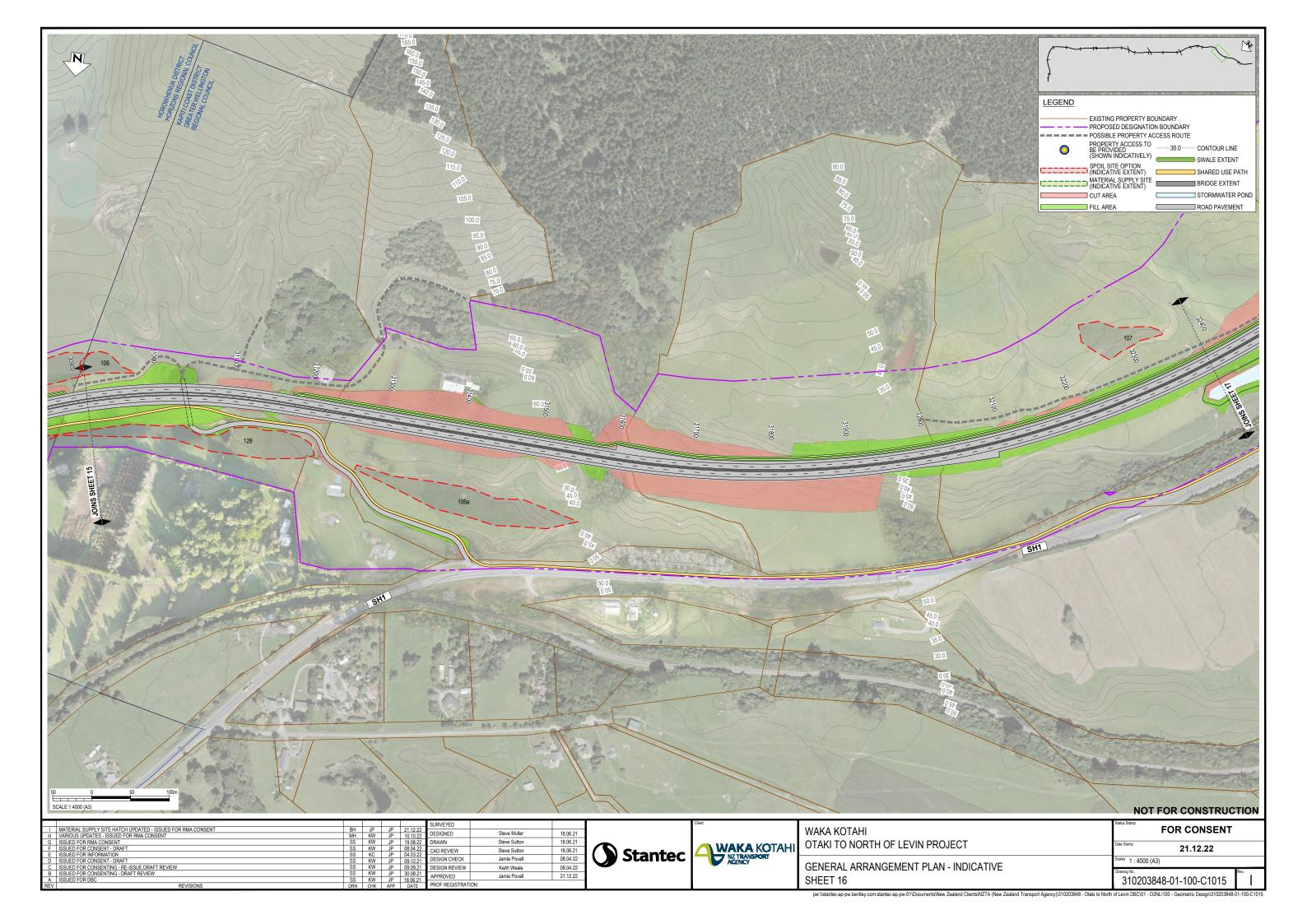


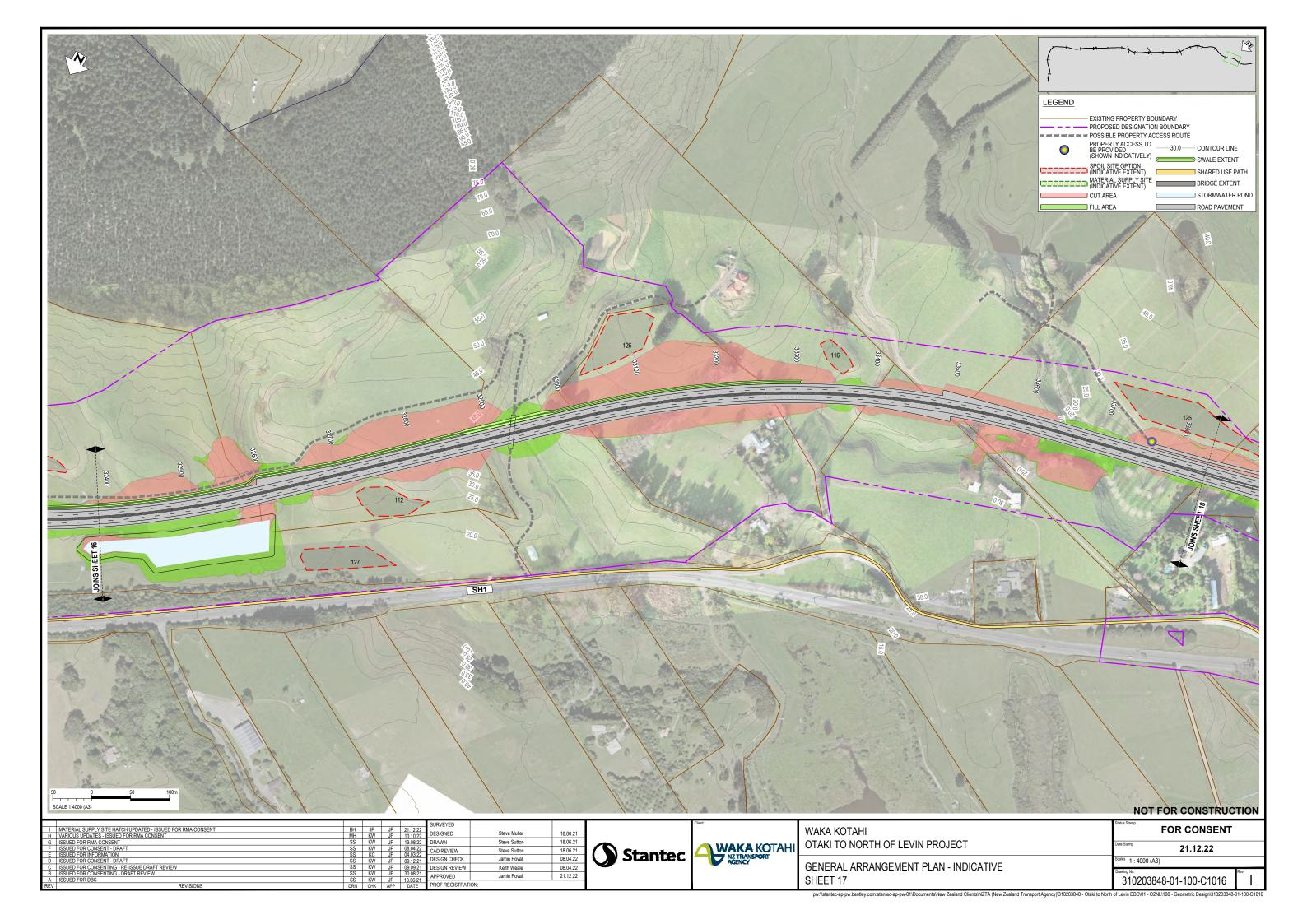


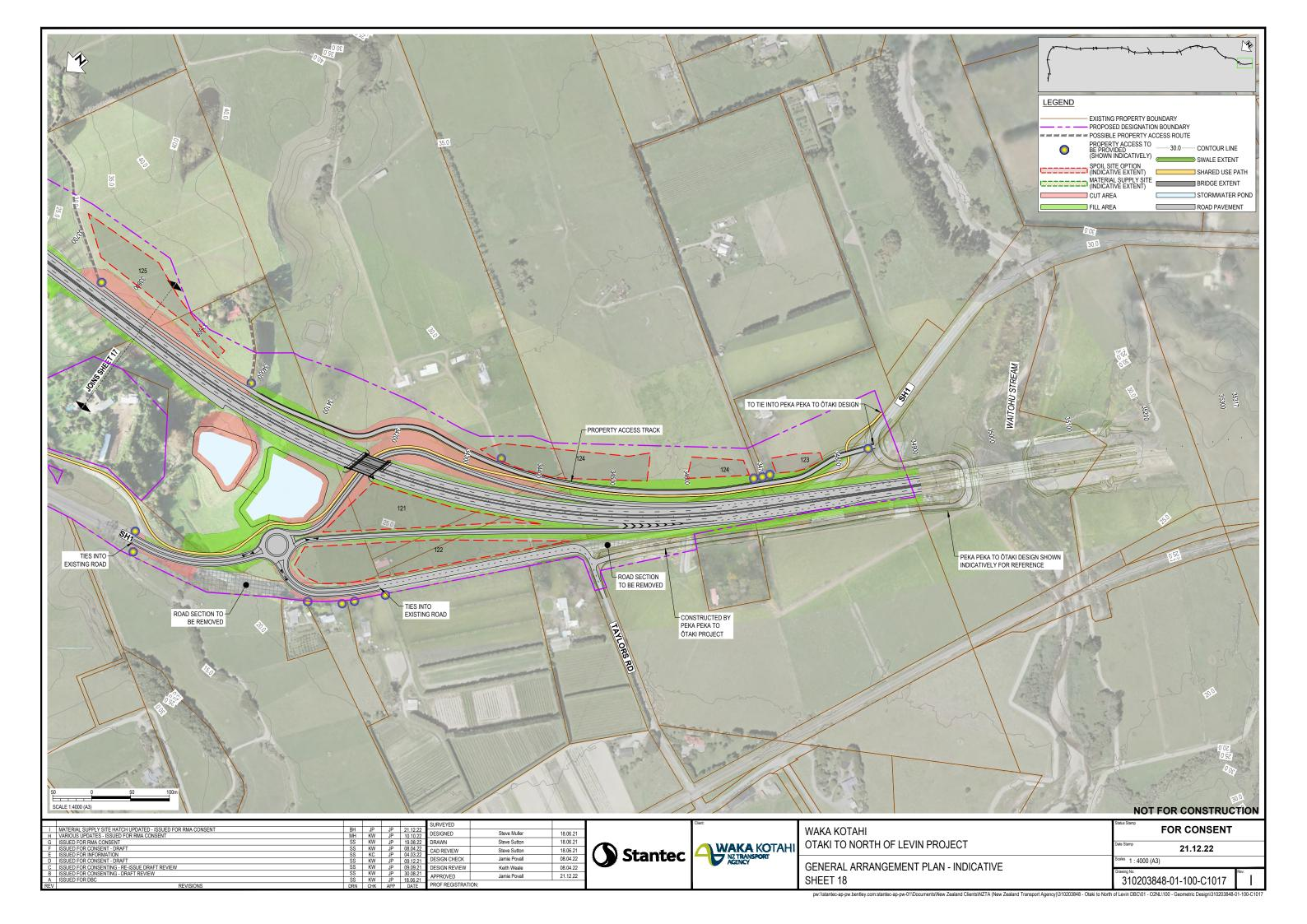














10	Ų	10	20m
	ш		
SCALE	1:1000 (A3)		

NOT FOR CONSTRUCTION

						SURVEYED		
		\vdash	$\vdash\vdash$	\vdash		DESIGNED	Keith Weale	06.06.21
						DRAWN	Reid Hermansen	06.06.21
		L	1011	\vdash	10.10.00	CAD REVIEW	Steve Sutton	09.12.21
	PROPERTY ACCESS POINTS AND LEGEND ADDED	BH	KW	JP J	19.10.22	DECICAL CLIECK	Janeia Daviell	00 40 04
D	VARIOUS UPDATES - ISSUED FOR RMA CONSENT	MH	KW	JP I	10.10.22	DESIGN CHECK	Jamie Povall	09.12.21
	ISSUED FOR RMA CONSENT	SS	KW	JP		DESIGN REVIEW	Keith Weale	14.04.22
В	ISSUED FOR CONSENT - DRAFT	SS	KW	JP I	20.04.22	APPROVED	Jamie Povall	19.10.22
Α	ISSUED FOR CONSENT - DRAFT	SS	KW	JP	09.12.21		Jaillie i Ovali	13.10.22
REV	REVISIONS	DRN	CHK	APP	DATE	PROF REGISTRATION	ON:	





WAKA KOTAHI	FOR CONSENT				
OTAKI TO NORTH OF LEVIN PROJECT	Date Stamp 19.10.22				
GENERAL ARRANGEMENT PLAN - INDICATIVE SHEET 19	Scales 1:1000 (A3)				
TARARUA ROAD / STATE HIGHWAY 1 TRAFFIC SIGNALS	310203848-01-100-C1018 E	Ξ			