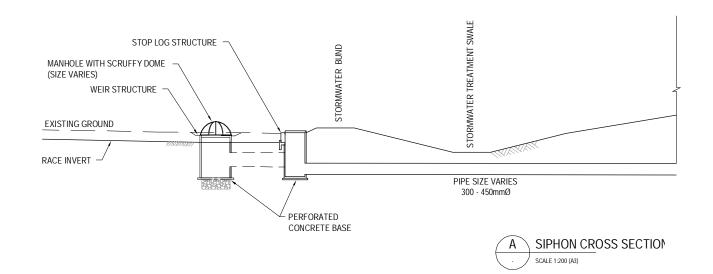
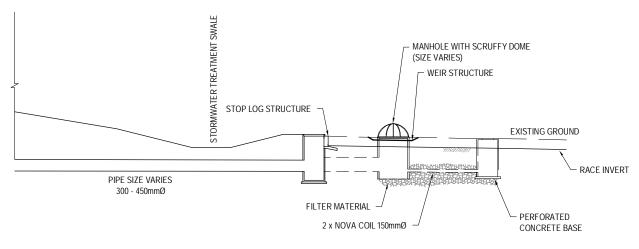


TYPICAL STOCKWATER RACE
SIPHON PLAN
SCALE 1:200 (A3)





FOR CONSENT

0	FOR CONSENT	ALP	DGA	GAP	16.10.12
В	FINAL SCHEME ASSESSMENT		DGA	CMG	10.05.12
Α	FOR INFORMATION		TP	CMG	17.10.11
No	Revision Note: * indicates signatures on original issue of drawing or last revision of drawing	Drawn	Checked	Approved	Date



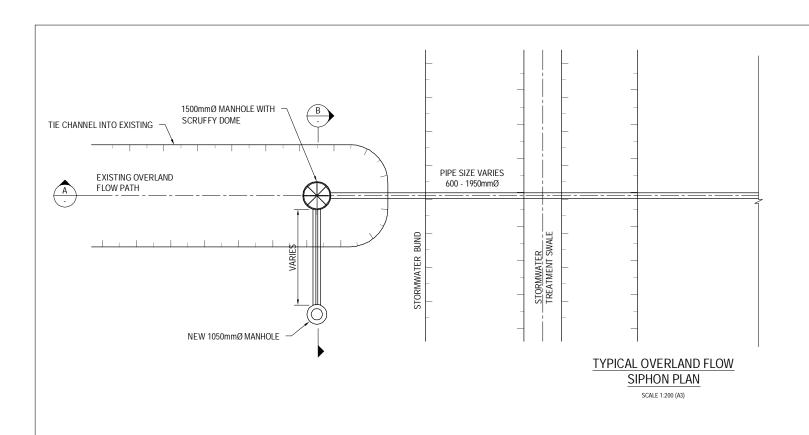


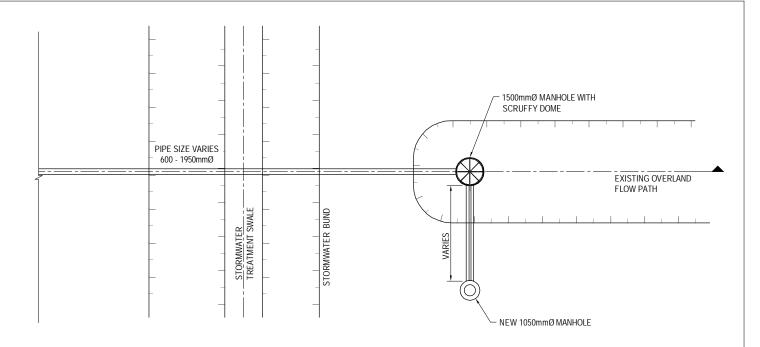


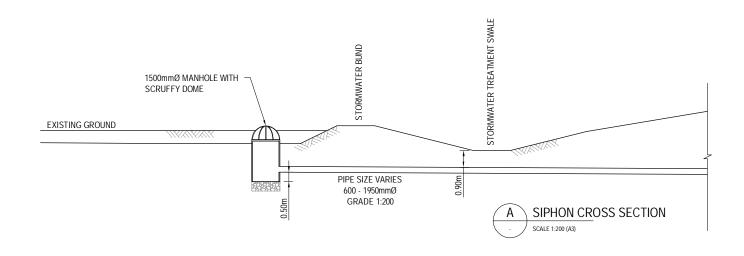
DO NOT SCALE	Drawn A	MW	Designe	ed TP	Client
This drawing has been prepared for the benefit of the NZ Transport Agency (NZTA). No liability is accepted by these companies or any	Drafting N	ND	Design Check	TM	Project
employee or sub-consultant of these companies with respect to its use by any other	Approved	CMG			
person. This disclaimer shall apply notwithstanding	Date	10.05.12			Title
that the drawing may be made available to	A1 Scale	A3 HALF SIZE SHO	Th	is Drawing must not be ed for Construction unless	
other persons for an application for permission or approval or to fulfil a legal requirement.	A3 Scale	A3 HALF SIZE SHO		gned as Approved	

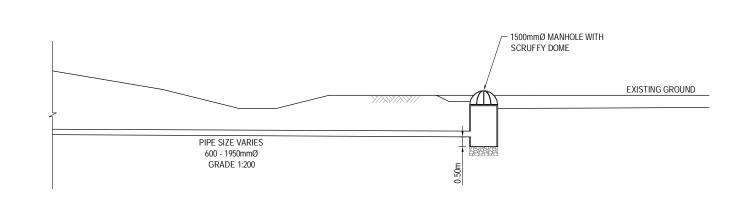
NEW ZEALAND TRANSPORT AGENCY
SH1 REGION 11 RP350/3.92 TO RP365/2.11
MAIN SOUTH ROAD FOUR LANING
TYPICAL DRAINAGE DETAILS - SHEET 1

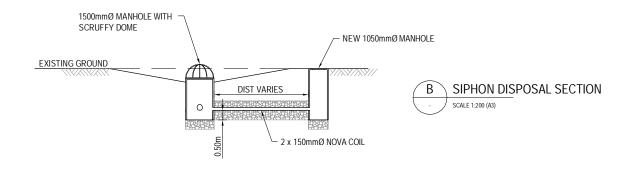
Drawing No: 62236-A-C451











OVERLAND FLOW PATH SIPHON DETAIL

FOR CONSENT

0	FOR CONSENT	ALP	DGA	GAP	16.10.12
В	FINAL SCHEME ASSESSMENT		DGA	CMG	10.05.12
Α	FOR INFORMATION		BSE	CMG	17.10.11
No	Revision Note: * indicates signatures on original issue of drawing or last revision of drawing	Drawn	Checked	Approved	Date

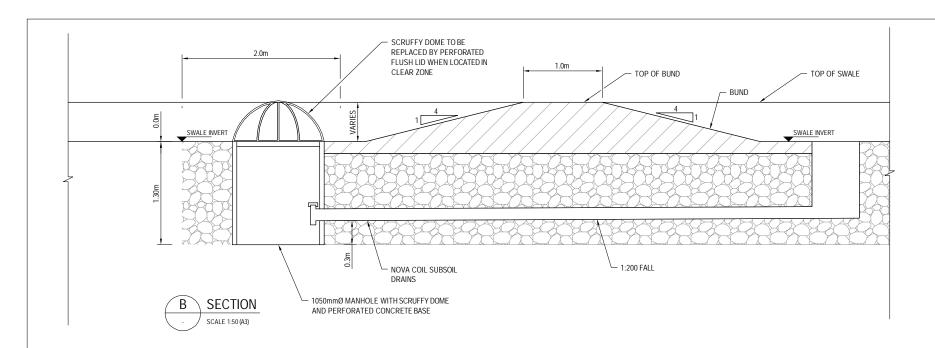


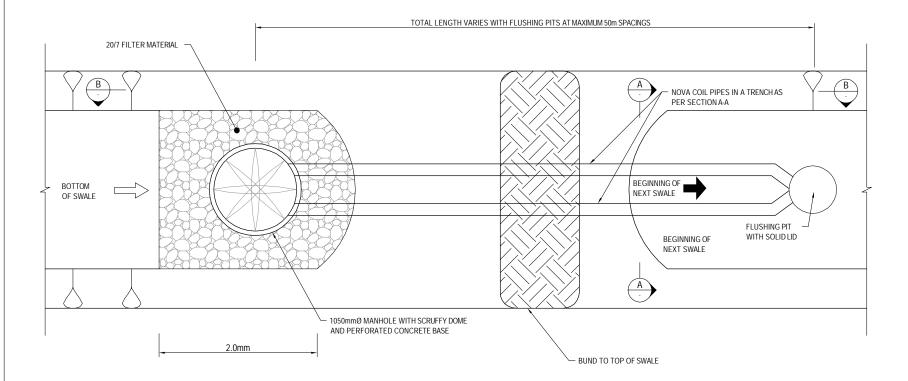


DO NOT SCALE	Drawn AMW Des	signed TP	Client
This drawing has been prepared for the benefit of the NZ Transport Agency (NZTA). No liability is accepted by these companies or any	Drafting NJD Des Check Che	sign TM eck	Project
employee or sub-consultant of these companies with respect to its use by any other	Approved CMG		
person.	Date 10.05.12		Title
This disclaimer shall apply notwithstanding that the drawing may be made available to other persons for an application for permission or approval or to fulfil a legal requirement.	A1 Scale A3 HALF SIZE SHOWN	This Drawing must not be used for Construction unless signed as Approved	

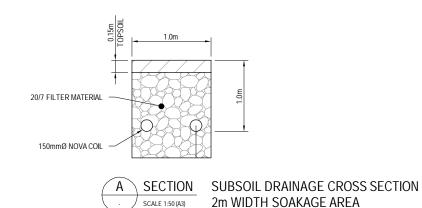
NEW ZEALAND TRANSPORT AGENCY
SH1 REGION 11 RP350/3.92 TO RP365/2.11
MAIN SOUTH ROAD FOUR LANING
TYPICAL DRAINAGE DETAILS - SHEET 2

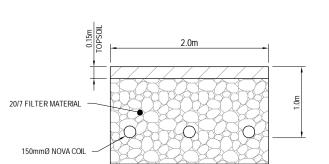
Drawing No: 62236-A-C453





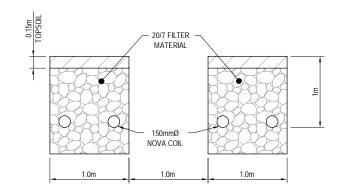
SOAK PIT DETAILS WHERE FIRST FLUSH POND NOT REQUIRED SCALE 150(A3)





A SECTION SCALE LEGICAL

SECTION SUBSOIL DRAINAGE CROSS SECTION 3m WIDTH SOAKAGE AREA



A SECTION

SCALE 1:50 (A3)

SUBSOIL DRAINAGE CROSS SECTION 4m WIDTH SOAKAGE AREA

FOR CONSENT

0	FOR CONSENT	ALP	DGA	GAP	16.10.12
В	FINAL SCHEME ASSESSMENT		DGA	CMG	10.05.12
Α	FOR INFORMATION		TP	CMG	AUG11
No	Revision Note: * indicates signatures on original issue of drawing or last revision of drawing	Drawn	Checked	Approved	Date




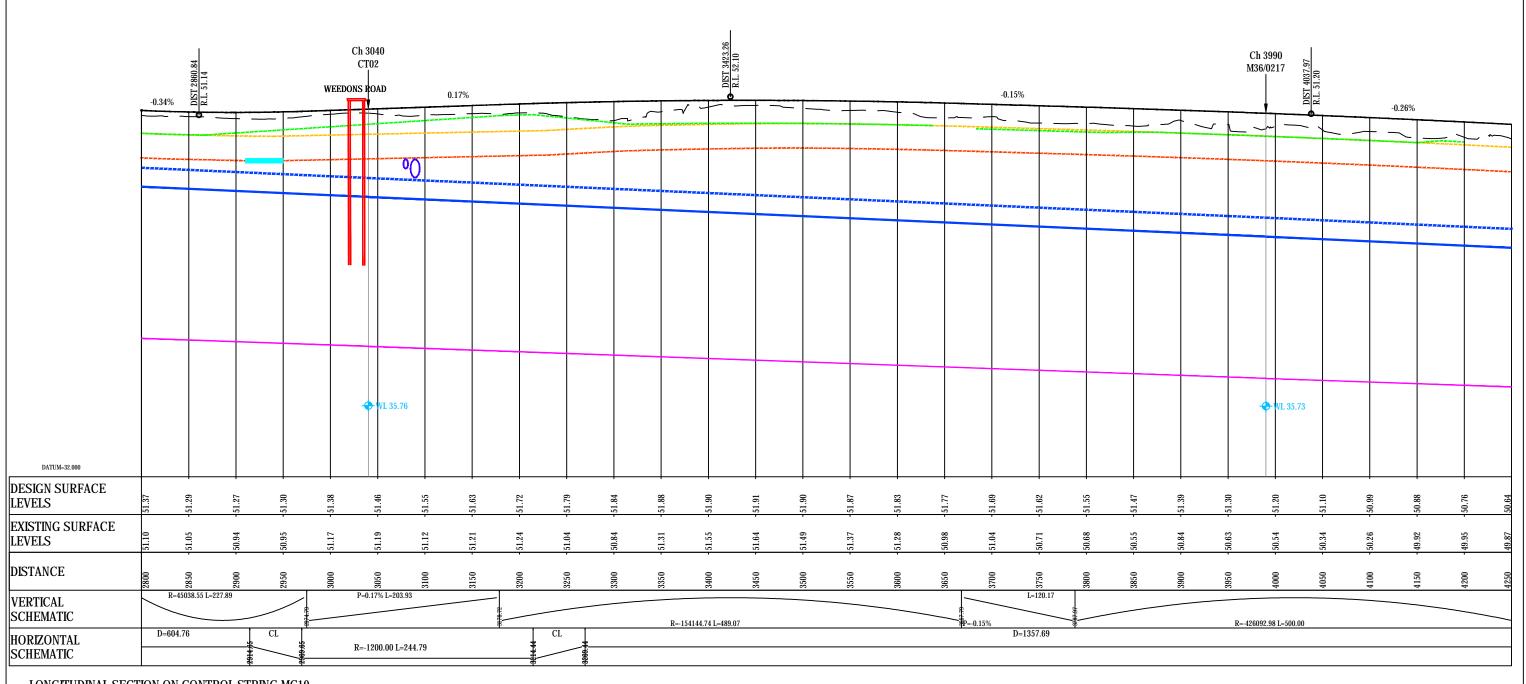


DO NOT SCALE	Drawn	ΑM
This drawing has been prepared for the benefit of the NZ Transport Agency (NZTA). No liability is accepted by these companies or any	Drafting Check	NJE
employee or sub-consultant of these companies with respect to its use by any other	Approved	d (
person. This disclaimer shall apply notwithstanding	Date	1
that the drawing may be made available to	A1 Scale	A3
other persons for an application for permission or approval or to fulfil a legal requirement.	A3 Scale	

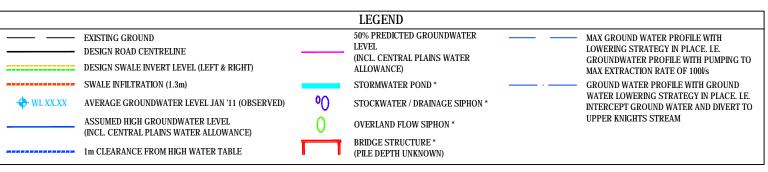
	Drawn AMW	Designed TP	Client
oenefit or anv	Drafting NJD Check	Design TM Check	Project
other	Approved CMG		
	Date 10.05.12		Title
ng lo	A1 Scale A3 HALF SIZE SHO	This Drawing must not be DWN used for Construction unless	
ission	A3 Scale	signed as Approved	

NEW ZEALAND TRANSPORT AGENCY
SH1 REGION 11 RP350/3.92 TO RP365/2.11
MAIN SOUTH ROAD FOUR LANING
TYPICAL DRAINAGE DETAILS - SHEET 3





SCALE HORIZ=1:2000 VERT=1:100 @ A1 SCALE HORIZ=1:4000 VERT=1:200 @ A3



ORIGINAL DRAWING IN COLOUR

 * SYMBOLS REFERENCED ARE DIAGRAMMATIC ONLY AND NOT TO SCALE

FOR CONSENT

1	FOR FURTHER INFORMATION RESPONSE	JAL	TP/DGA	GAP	09.04.13
0	FOR CONSENT	ALP	DGA	GAP	16.10.12
No	Revision Note: * indicates signatures on original issue of drawing or last revision of drawing	Drawn	Checked	Approved	Date








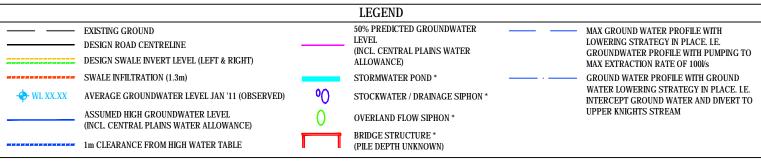
DO NOT SCALE	Drawn A. PORTEOUS	Designed K. ATKINS	Client
This drawing has been prepared for the benefit of the NZ Transport Agency (NZTA). No liability is accepted by these companies or any	Drafting TM Check	Design TM Check	Projec
employee or sub-consultant of these companies with respect to its use by any other	Approved GAP		
person. This disclaimer shall apply notwithstanding	Date 16.10.12		Title
that the drawing may be made available to	A1 Scale	This Drawing must not be used for Construction unless	
other persons for an application for permission or approval or to fulfil a legal requirement.	A3 Scale H. 1:4000, V.1:200	signed as Approved	

NEW ZEALAND TRANSPORT AGENCY
SH1 REGION 11 RP350/3.92 TO RP365/2.11
MAIN SOUTH ROAD FOUR LANING
GROUNDWATER LONGITUDINAL SECTIONS

Drawing No: 62236-A-C462



SCALE HORIZ=1:2000 VERT=1:100 @ A1 SCALE HORIZ=1:4000 VERT=1:200 @ A3



ORIGINAL DRAWING IN COLOUR

* SYMBOLS REFERENCED ARE DIAGRAMMATIC ONLY AND NOT TO SCALE

FOR CONSENT

1	FOR FURTHER INFORMATION RESPONSE	JAL	TP/DGA	GAP	09.04.13
0	FOR CONSENT	ALP	DGA	GAP	16.10.12
No	Revision Note: * indicates signatures on original issue of drawing or last revision of drawing	Drawn	Checked	Approved	Date



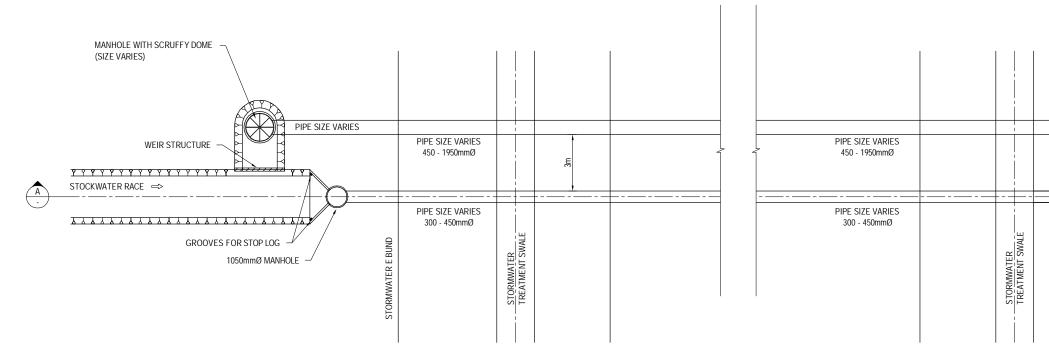


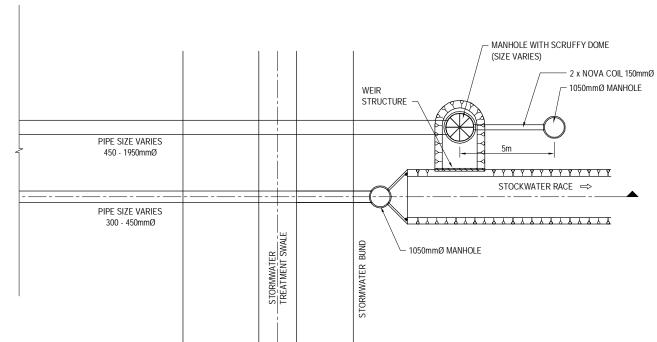


DO NOT SCALE	Drawn A. PORTEOUS	Designed K. ATKINS	Client
This drawing has been prepared for the benefit of the NZ Transport Agency (NZTA). No liability is accepted by these companies or any	Drafting TM Check	Design TM Check	Project
employee or sub-consultant of these companies with respect to its use by any other	Approved GAP		
person. This disclaimer shall apply notwithstanding	Date 16.10.12		Title
that the drawing may be made available to	A1 Scale	This Drawing must not be used for Construction unless	
other persons for an application for permission or approval or to fulfil a legal requirement.	A3 Scale H. 1:4000, V.1:200		

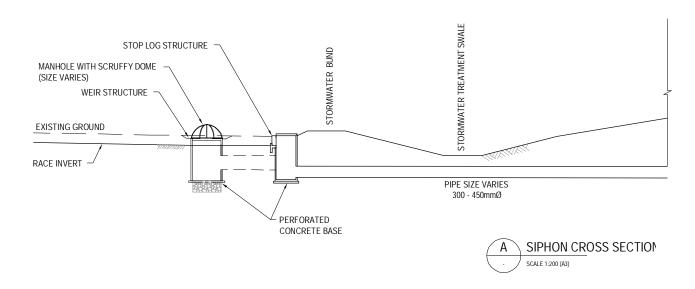
NEW ZEALAND TRANSPORT AGENCY SH1 REGION 11 RP350/3.92 TO RP365/2.11 MAIN SOUTH ROAD FOUR LANING GROUNDWATER LONGITUDINAL SECTIONS

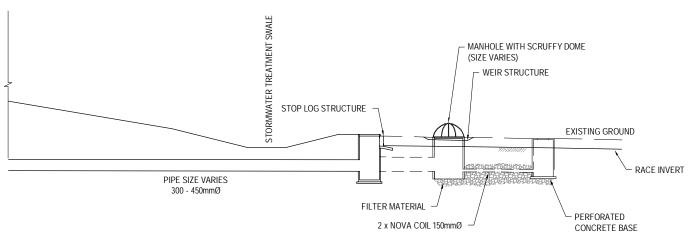
Drawing No: 62236-A-C463





TYPICAL STOCKWATER RACE
SIPHON PLAN
SCALE 1200 (A3)





FOR CONSENT

0	FOR CONSENT	ALP	DGA	GAP	16.10.12
В	FINAL SCHEME ASSESSMENT		DGA	CMG	10.05.12
Α	FOR INFORMATION		DGA	CG	14.10.11
No	Revision Note: * indicates signatures on original issue of drawing or last revision of drawing	Drawn	Checked	Approved	Date

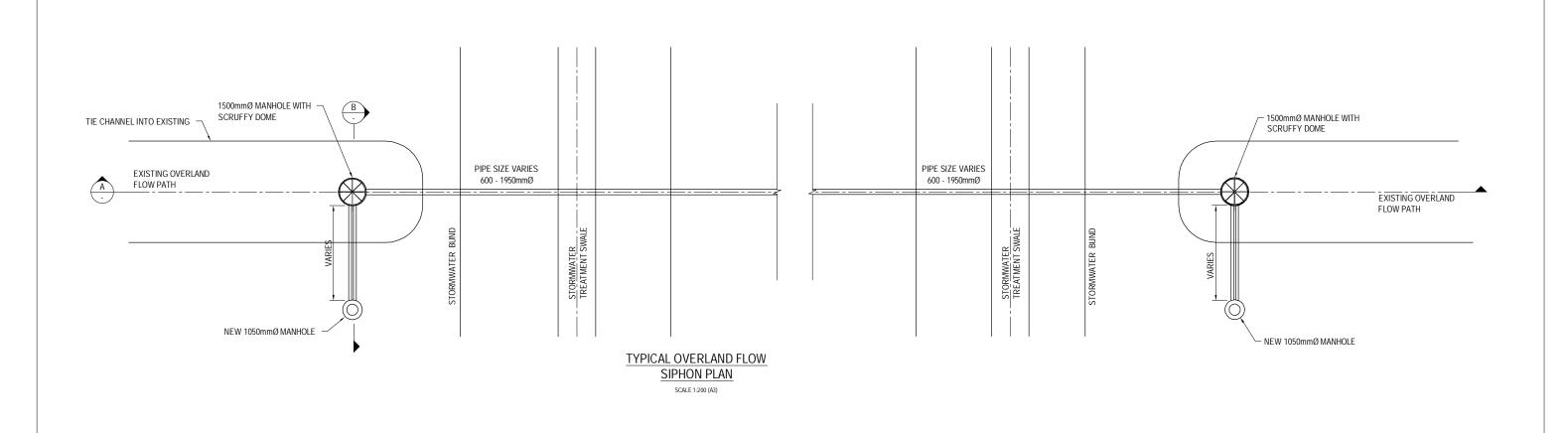


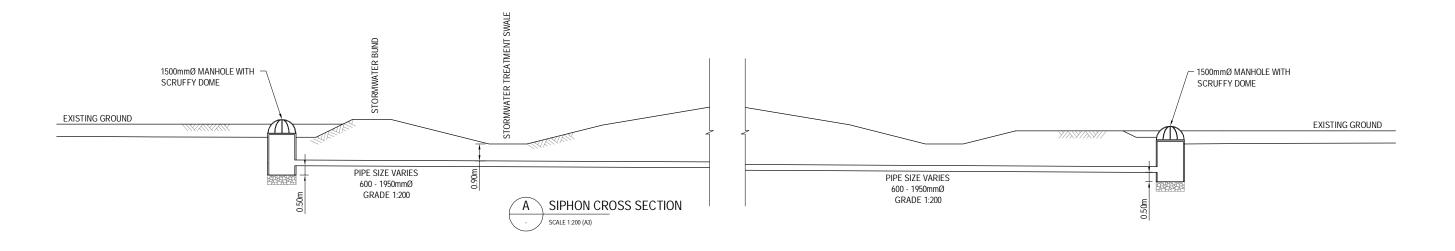


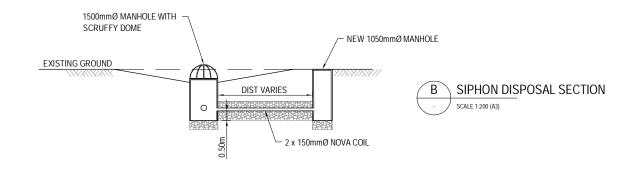


DO NOT SCALE	Drawn C	K	Designed	TP	Client
his drawing has been prepared for the benef If the NZ Transport Agency (NZTA). No ability is accepted by these companies or any mployee or sub-consultant of these ompanies with respect to its use by any other erson. This disclaimer shall apply notwithstanding hat the drawing may be made available to their persons for an application for permission	Drafting B	SSE	Design Check	TM	Projec
employee or sub-consultant of these companies with respect to its use by any other	Approved	CMG			
person.	Date	10.05.12			Title
his drawing has been prepared for the benefit the NZ Transport Agency (NZTA). No biblify is accepted by these companies or any mployee or sub-consultant of these mapanies with respect to its use by any other arson. his disclaimer shall apply notwithstanding at the drawing may be made available to their persons for an application for permission	A1 Scale		This		
other persons for an application for permission or approval or to fulfil a legal requirement.	A3 Scale	1:200		for Construction unless ed as Approved	

NEW ZEALAND TRANSPORT AGENCY
SH1 REGION 11 RP350/3.92 TO RP365/2.11
CHRISTCHURCH SOUTHERN MOTORWAY STAGE 2
TYPICAL DRAINAGE DETAILS - SHEET 1 OF 5







FOR CONSENT

0	FOR CONSENT	ALP	DGA	GAP	16.10.12
В	FINAL SCHEME ASSESSMENT		DGA	CMG	10.05.12
A	FOR INFORMATION	AMW	DGA	CG	14.10.11
No	Pavision Note: * indicates signatures on original issue of drawing or last revision of drawing	Drawn	Chacked	Approved	Date



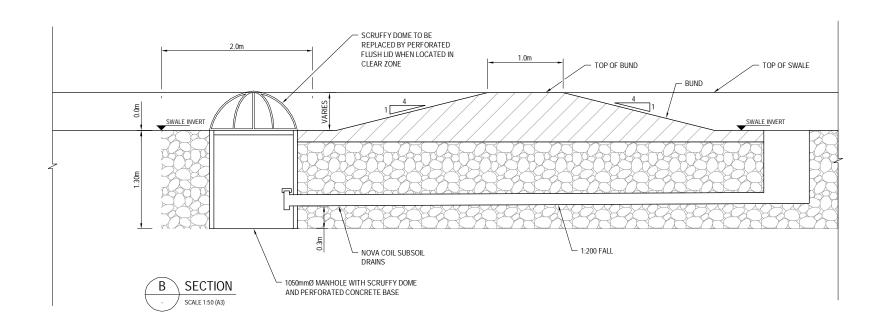


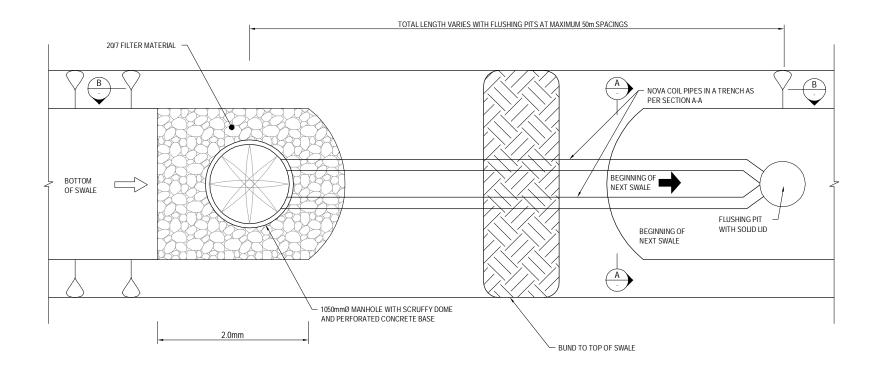


DO NOT SCALE	Drawn AMW	Designed TP	Clier
This drawing has been prepared for the benefit of the NZ Transport Agency (NZTA). No liability is accepted by these companies or any	Drafting BSE	Design Check TM	Proje
employee or sub-consultant of these companies with respect to its use by any other	Approved CMG		
person. This disclaimer shall apply notwithstanding	Date 10.05.12		Title
that the drawing may be made available to	A1 Scale	This Drawing must not be	
other persons for an application for permission or approval or to fulfil a legal requirement.	A3 Scale 1:200	used for Construction unless signed as Approved	

NEW ZEALAND TRANSPORT AGENCY
SH1 REGION 11 RP350/3.92 TO RP365/2.11
CHRISTCHURCH SOUTHERN MOTORWAY STAGE 2
TYPICAL DRAINAGE DETAILS - SHEET 2 OF 5

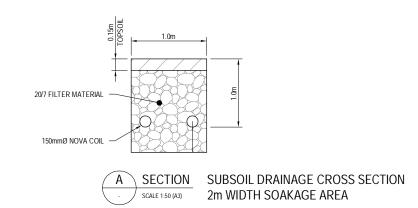
Drawing No: 62236-B-C452

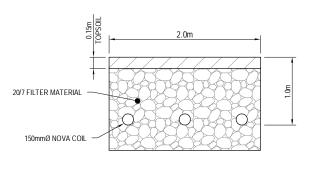


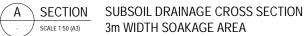


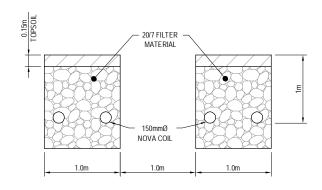
SOAK PIT DETAILS WHERE FIRST FLUSH POND NOT REQUIRED SCALE 1:50 (83)

Plot Date: 17 October 2012 - 12:37 PM Plotted by: Annie Porteous







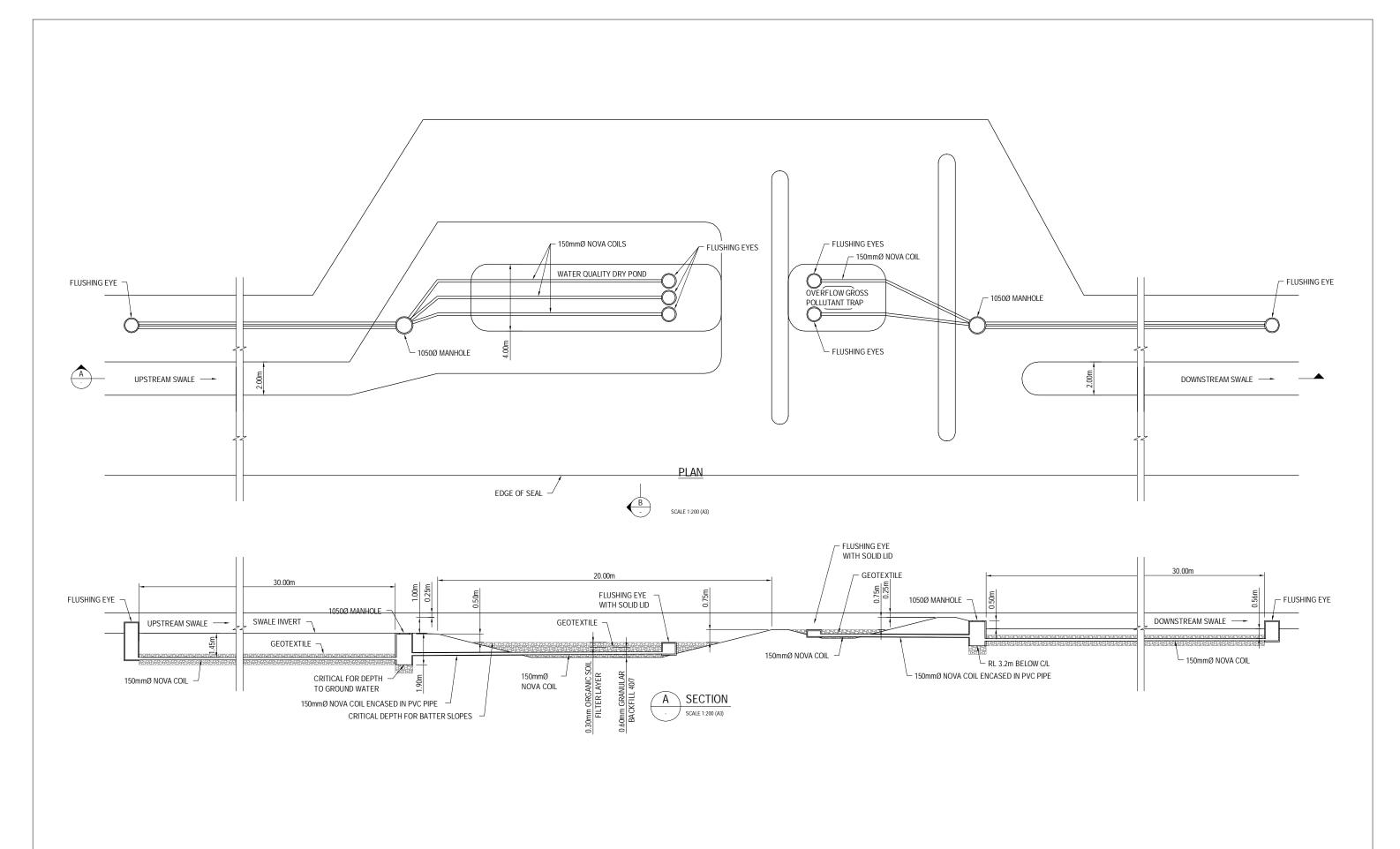




SECTION
SCALE 1:50 (A3)
SUBSOIL DRAINAGE CROSS SECTION
4m WIDTH SOAKAGE AREA

FOR CONSENT

										DO NOT SCALE	Drawn AMW	Designed TP	Client	NEW ZEALAND TRANSPORT AGENCY
										This drawing has been prepared for the benefi of the NZ Transport Agency (NZTA). No	Drafting BSE	Design TM	Project	SH1 REGION 11 RP350/3.92 TO RP365/2.11
0 F	OR CONSENT	ALP C)GA	GAP 16.10.12		1	СШ			liability is accepted by these companies or any	Approved CMG	Oncor	1	CHRISTCHURCH SOUTHERN MOTORWAY STAGE 2
BF	INAL SCHEME ASSESSMENT	ALP C)GA	CMG 10.05.12	the same		NZ TRANSPORT AGENCY	ין ע	ii DCLa	companies with respect to its use by any other	Date 10.05.12		Title	TYPICAL DRAINAGE DETAILS - SHEET 3 OF 5
A F	OR INFORMATION	AMW E)GA	CG 14.10.11			WAKA KOTAHI			This disclaimer shall apply notwithstanding that the drawing may be made available to	A1 Scale	This Drawing must not be	Title	
No R	evision Note: * indicates signatures on original issue of drawing or last revision of drawing	Drawn Ch	ecked A	Approved Date						other persons for an application for permission	A3 Scale 1:50	used for Construction unless signed as Approved		Drawing No: 62236-B-C453 Rev: 0



FOR CONSENT

0	FOR CONSENT	ALP	DGA	GAP	16.10.12
В	FINAL SCHEME ASSESSMENT	ALP	DGA	CMG	10.05.12
Α	FOR INFORMATION		DGA	CG	14.10.11
No	Revision Note: * indicates signatures on original issue of drawing or last revision of drawing	Drawn	Checked	Approved	Date



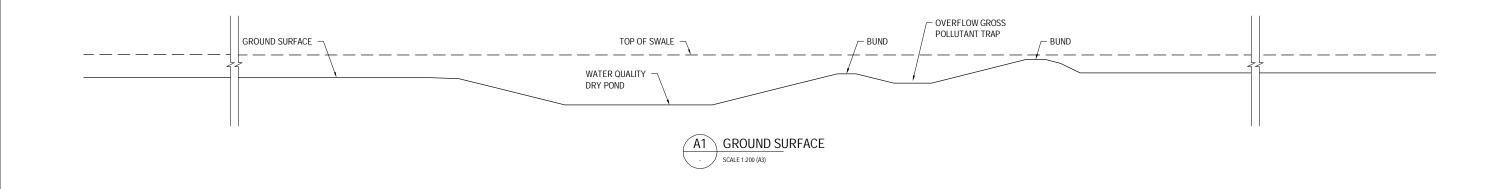


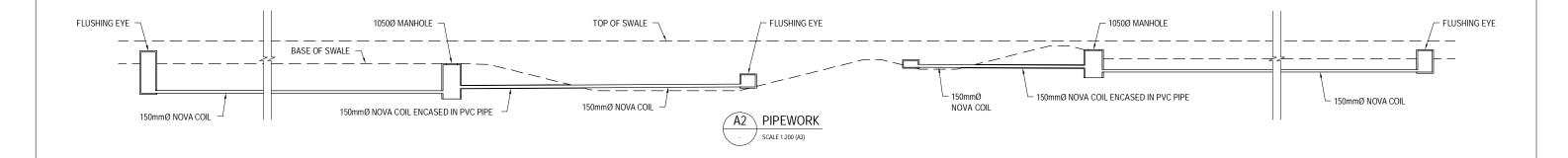


DO NOT SCALE	Drawn	AMW	Designed	TP	Client
This drawing has been prepared for the benefit of the NZ Transport Agency (NZTA). No liability is accepted by these companies or any	Drafting Check	BSE	Design Check	ТМ	Proje
employee or sub-consultant of these companies with respect to its use by any other	Approve	d CMG			
person.	Date	10.05.12			Title
This disclaimer shall apply notwithstanding that the drawing may be made available to	A1 Scale	•		Drawing must not be	
other persons for an application for permission or approval or to fulfil a legal requirement.	A3 Scale	e 1:200		for Construction unless ed as Approved	

NEW ZEALAND TRANSPORT AGENCY
SH1 REGION 11 RP350/3.92 TO RP365/2.11
CHRISTCHURCH SOUTHERN MOTORWAY STAGE 2
TYPICAL DRAINAGE DETAILS - SHEET 4 OF 5

Drawing No: 62236-B-C454





FOR CONSENT

0	FOR CONSENT	ALP	DGA	GAP	16.10.12
В	FINAL SCHEME ASSESSMENT FOR INFORMATION		DGA	CMG	10.05.12
Α			DGA	CG	14.10.11
No	Revision Note: * indicates signatures on original issue of drawing or last revision of drawing	Drawn	Checked	Approved	Date



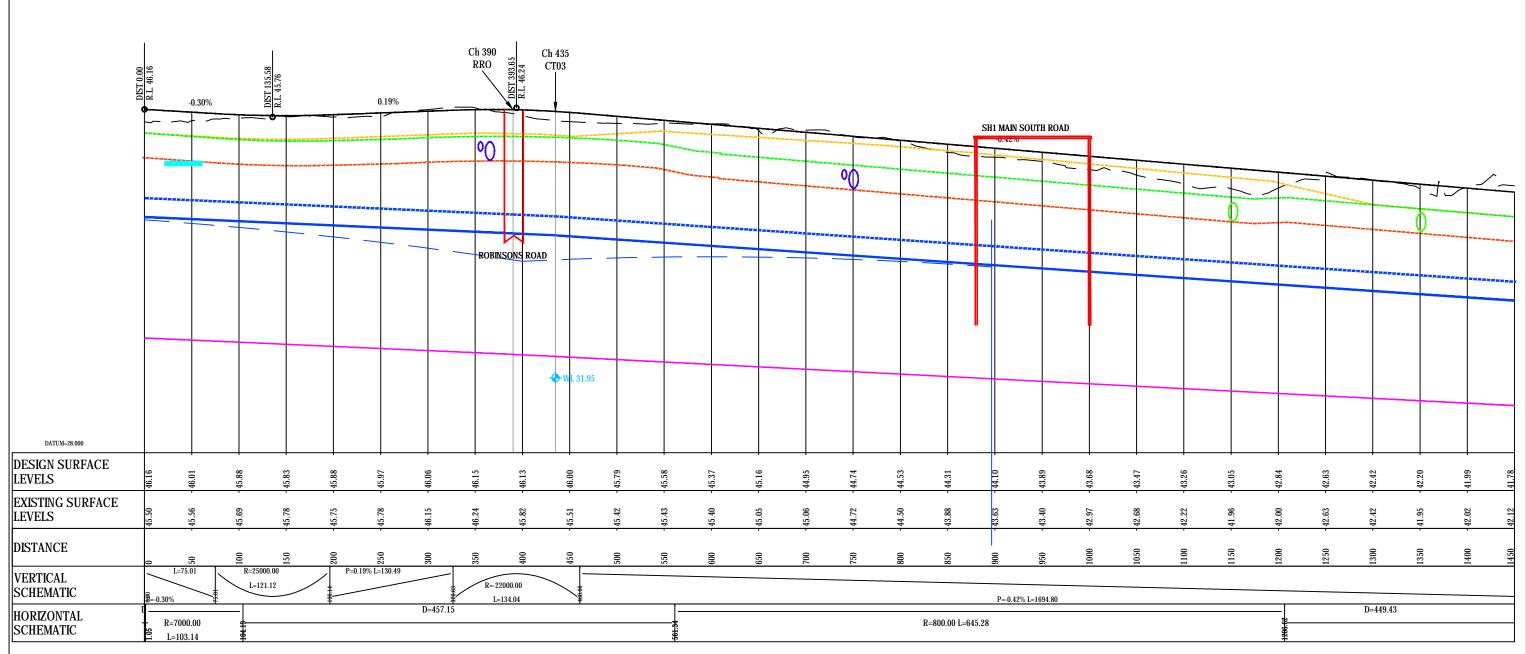


	DO NOT SCALE	Drawn	AMV
	This drawing has been prepared for the benefit of the NZ Transport Agency (NZTA). No liability is accepted by these companies or any	Drafting Check	BSE
	employee or sub-consultant of these companies with respect to its use by any other	Approved	l C
	person. This disclaimer shall apply notwithstanding	Date	10
F t	that the drawing may be made available to	A1 Scale	
	other persons for an application for permission or approval or to fulfil a legal requirement.	A3 Scale	A3 I

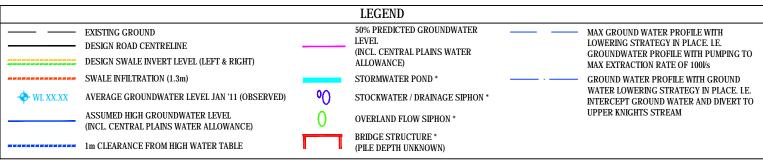
	Drawn A	MW	Designed	TP	Clien
nefit	Drafting B	SE	Design Check	TM	Proje
ther	Approved	CMG			
ther	Date	10.05.12			Title
	A1 Scale		This	Drawing must not be	

NEW ZEALAND TRANSPORT AGENCY
SH1 REGION 11 RP350/3.92 TO RP365/2.11
CHRISTCHURCH SOUTHERN MOTORWAY STAGE 2
TYPICAL DRAINAGE DETAILS - SHEET 5 OF 5

Drawing No: 62236-B-C455



SCALE HORIZ=1:2000 VERT=1:100 @ A1 SCALE HORIZ=1:4000 VERT=1:200 @ A3



ORIGINAL DRAWING
IN COLOUR

 * SYMBOLS REFERENCED ARE DIAGRAMMATIC ONLY AND NOT TO SCALE

FOR CONSENT

1	FOR FURTHER INFORMATION RESPONSE	JAL	TP/DGA	GAP	09.04.13
0	FOR CONSENT	ALP	DGA	GAP	16.10.12



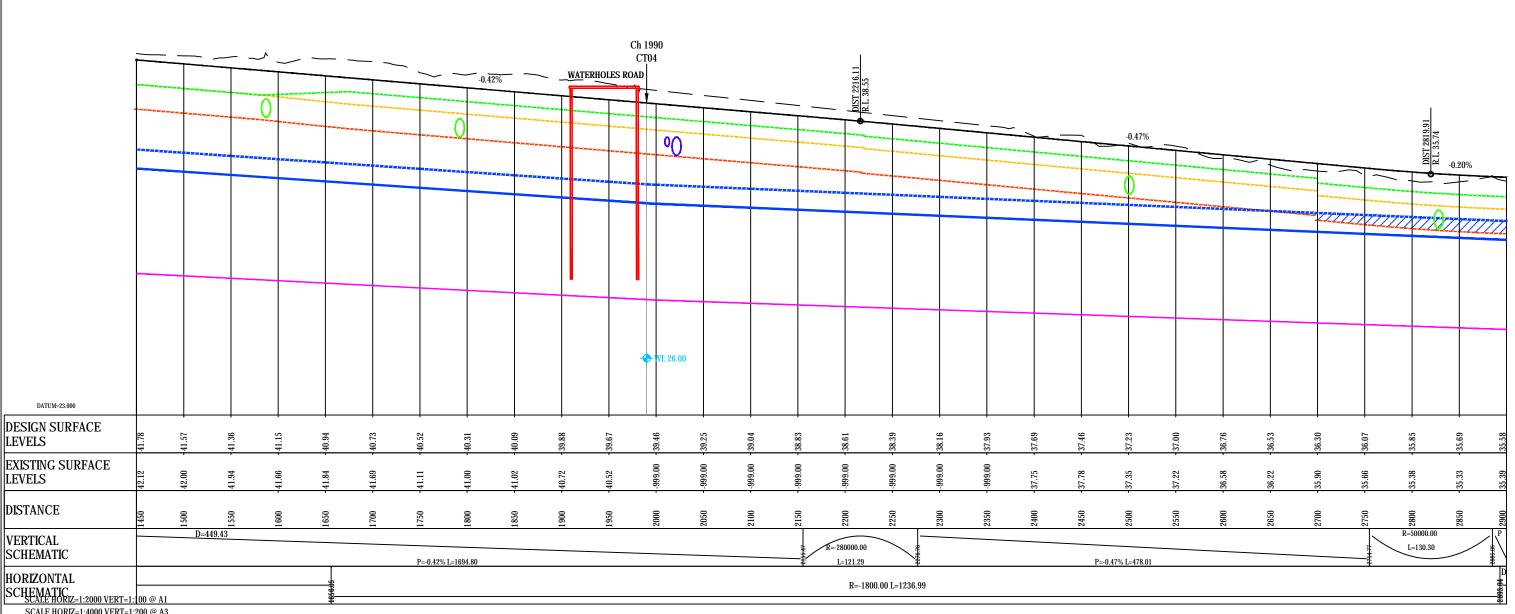




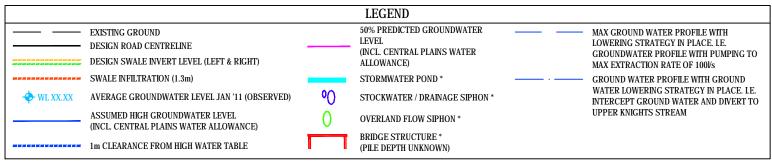
DO NOT SCALE	Drawn A. PORTEOUS	Designed K. ATKINS	Client	
This drawing has been prepared for the benefit of the NZ Transport Agency (NZTA). No liability is accepted by these companies or any	Drafting TM	Design TM Check	Project	
employee or sub-consultant of these companies with respect to its use by any other	Approved GAP			
person. This disclaimer shall apply notwithstanding	Date 16.10.12		Title	
that the drawing may be made available to	A1 Scale	This Drawing must not be		
other persons for an application for permission or approval or to fulfil a legal requirement.	A3 Scale H. 1:4000, V.1:200	used for Construction unless signed as Approved		

NEW ZEALAND TRANSPORT AGENCY SH1 REGION 11 RP350/3.92 TO RP365/2.11 MAIN SOUTH ROAD FOUR LANING GROUNDWATER LONGITUDINAL SECTIONS

Drawing No: 62236-B-C461



SCALE HORIZ=1:4000 VERT=1:200 @ A3
LONGITUDINAL SECTION ON CONTROL STRING MCA0



ORIGINAL DRAWING

 * SYMBOLS REFERENCED ARE DIAGRAMMATIC ONLY AND NOT TO SCALE

FOR CONSENT

1	FOR FURTHER INFORMATION RESPONSE	JAL	TP/DGA	GAP	09.04.13	ľ
0	FOR CONSENT	ALP	DGA	GAP	16.10.12	
No	Revision Note: * indicates signatures on original issue of drawing or last revision of drawing	Drawn	Checked	Annroved	Date	



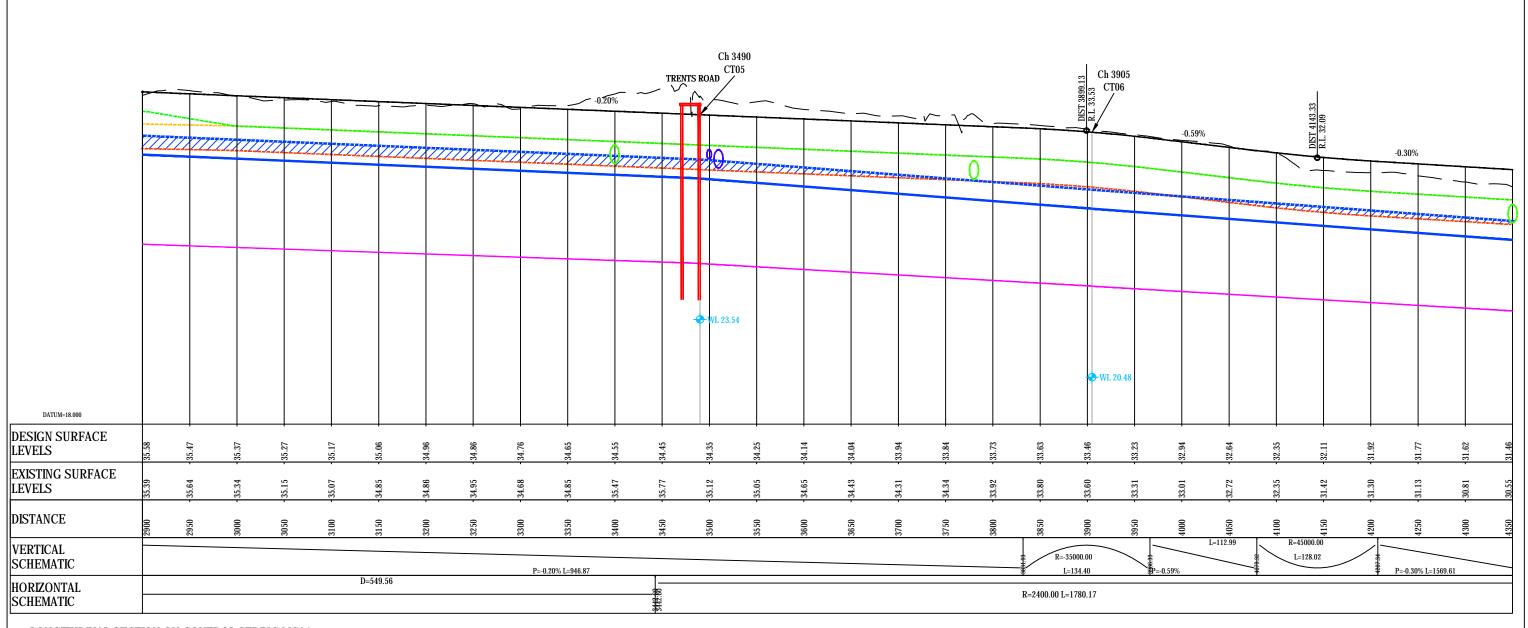





DO NOT SCALE	Drawn A. PORTEOUS	Designed K. ATKINS	Client
This drawing has been prepared for the benefit of the NZ Transport Agency (NZTA). No liability is accepted by these companies or any	Drafting TM	Design TM Check	Project
employee or sub-consultant of these companies with respect to its use by any other	Approved GAP		
person. This disclaimer shall apply notwithstanding	Date 16.10.12		Title
that the drawing may be made available to	A1 Scale	This Drawing must not be	
other persons for an application for permission or approval or to fulfil a legal requirement.	A3 Scale H. 1:4000, V.1:200	used for Construction unless signed as Approved	

NEW ZEALAND TRANSPORT AGENCY SH1 REGION 11 RP350/3.92 TO RP365/2.11 MAIN SOUTH ROAD FOUR LANING **GROUNDWATER LONGITUDINAL SECTIONS**

Drawing No: 62236-B-C462



SCALE HORIZ=1:2000 VERT=1:100 @ A1 SCALE HORIZ=1:4000 VERT=1:200 @ A3



ORIGINAL DRAWING IN COLOUR

 * SYMBOLS REFERENCED ARE DIAGRAMMATIC ONLY AND NOT TO SCALE

FOR CONSENT

1	FOR FURTHER INFORMATION RESPONSE	JAL	TP/DGA	GAP	09.04.13	
0	FOR CONSENT	ALP	DGA	GAP	16.10.12	
No	Revision Note: * indicates signatures on original issue of drawing or last revision of drawing	Drawn	Checked	Approved	Date	








DO NOT SCALE	Drawn A. PORTEOUS	Designed K. ATKINS	Client
This drawing has been prepared for the benefit of the NZ Transport Agency (NZTA). No liability is accepted by these companies or any	Drafting TM	Design TM Check	Project
employee or sub-consultant of these companies with respect to its use by any other	Approved GAP	•	
person. This disclaimer shall apply notwithstanding	Date 16.10.12		Title
that the drawing may be made available to	A1 Scale	This Drawing must not be used for Construction unless	
other persons for an application for permission or approval or to fulfil a legal requirement.	A3 Scale H. 1:4000, V.1:200		

NEW ZEALAND TRANSPORT AGENCY SH1 REGION 11 RP350/3.92 TO RP365/2.11 MAIN SOUTH ROAD FOUR LANING GROUNDWATER LONGITUDINAL SECTIONS

Drawing No: 62236-B-C463



SCALE HORIZ=1:4000 VERT=1:200 @ A3
LONGITUDINAL SECTION ON CONTROL STRING MCA0
SCALE HORIZ=1:2000 VERT=1:100 @ A1

LEGEND 50% PREDICTED GROUNDWATER ---- EXISTING GROUND MAX GROUND WATER PROFILE WITH LOWERING STRATEGY IN PLACE, I.E. DESIGN ROAD CENTRELINE (INCL. CENTRAL PLAINS WATER GROUNDWATER PROFILE WITH PUMPING TO DESIGN SWALE INVERT LEVEL (LEFT & RIGHT) ALLOWANCE) MAX EXTRACTION RATE OF 100l/s SWALE INFILTRATION (1.3m) STORMWATER POND * GROUND WATER PROFILE WITH GROUND WATER LOWERING STRATEGY IN PLACE. I.E. → WL XX.XX AVERAGE GROUNDWATER LEVEL JAN '11 (OBSERVED) STOCKWATER / DRAINAGE SIPHON * INTERCEPT GROUND WATER AND DIVERT TO UPPER KNIGHTS STREAM ASSUMED HIGH GROUNDWATER LEVEL OVERLAND FLOW SIPHON * (INCL. CENTRAL PLAINS WATER ALLOWANCE) BRIDGE STRUCTURE * 1m CLEARANCE FROM HIGH WATER TABLE (PILE DEPTH UNKNOWN)

ORIGINAL DRAWING
IN COLOUR

 * SYMBOLS REFERENCED ARE DIAGRAMMATIC ONLY AND NOT TO SCALE

FOR CONSENT

						l
1	FOR FURTHER INFORMATION RESPONSE	JAL	TP/DGA	GAP	09.04.13	l
0	FOR CONSENT	ALP	DGA	GAP	16.10.12	
No	Revision Note: * indicates signatures on original issue of drawing or last revision of drawing	Drawn	Checked	Approved	Date	1



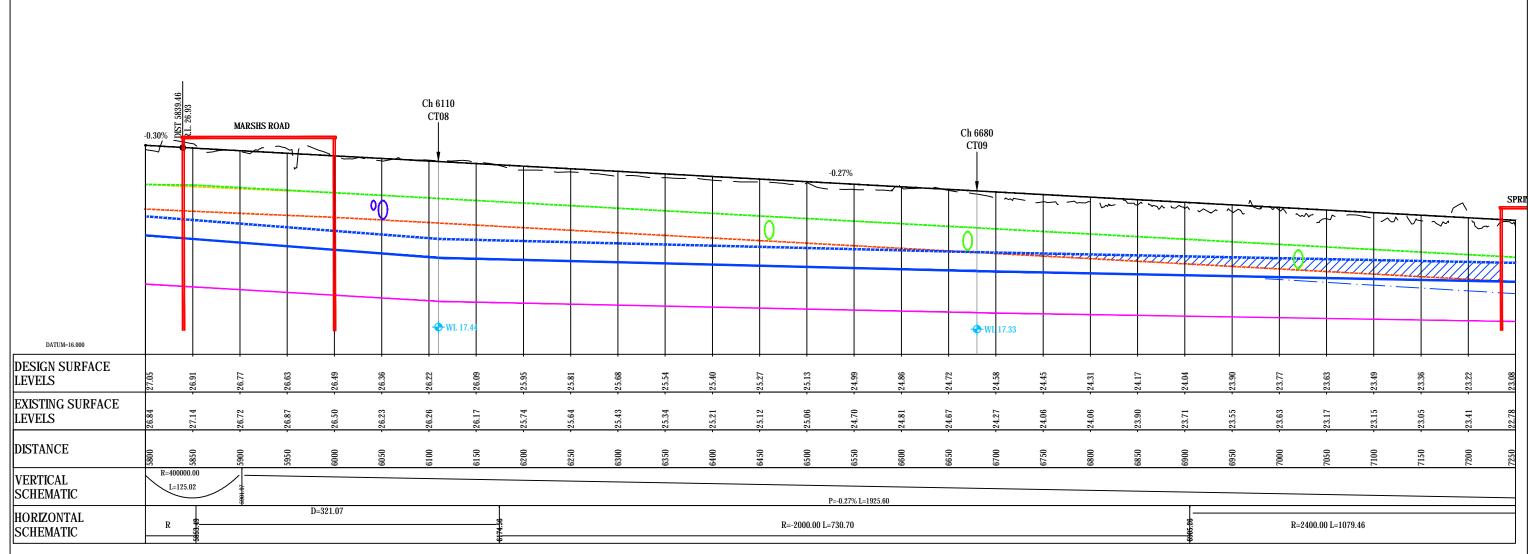




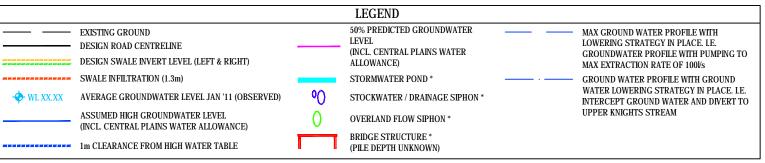
DO NOT SCALE	Drawn A. PORTEOUS	Designed K. ATKINS	Clier
This drawing has been prepared for the benefit of the NZ Transport Agency (NZTA). No liability is accepted by these companies or any	Drafting TM Check	Design TM Check	Proje
employee or sub-consultant of these companies with respect to its use by any other	Approved GAP		
person. This disclaimer shall apply notwithstanding	Date 16.10.12		Title
that the drawing may be made available to	A1 Scale	This Drawing must not be used for Construction unless	
other persons for an application for permission or approval or to fulfil a legal requirement.	A3 Scale H. 1:4000, V.1:200		

NEW ZEALAND TRANSPORT AGENCY SH1 REGION 11 RP350/3.92 TO RP365/2.11 MAIN SOUTH ROAD FOUR LANING GROUNDWATER LONGITUDINAL SECTIONS

Drawing No: 62236-B-C464



SCALE HORIZ=1:2000 VERT=1:100 @ A1 SCALE HORIZ=1:4000 VERT=1:200 @ A3



ORIGINAL DRAWING
IN COLOUR

 * SYMBOLS REFERENCED ARE DIAGRAMMATIC ONLY AND NOT TO SCALE

FOR CONSENT

1	FOR FURTHER INFORMATION RESPONSE	JAL	TP/DGA	GAP	09.04.13
0	FOR CONSENT	ALP	DGA	GAP	16.10.12
Nο	Revision Note: * indicates signatures on original issue of drawing or last revision of drawing	Drawn	Checked	Approved	Date



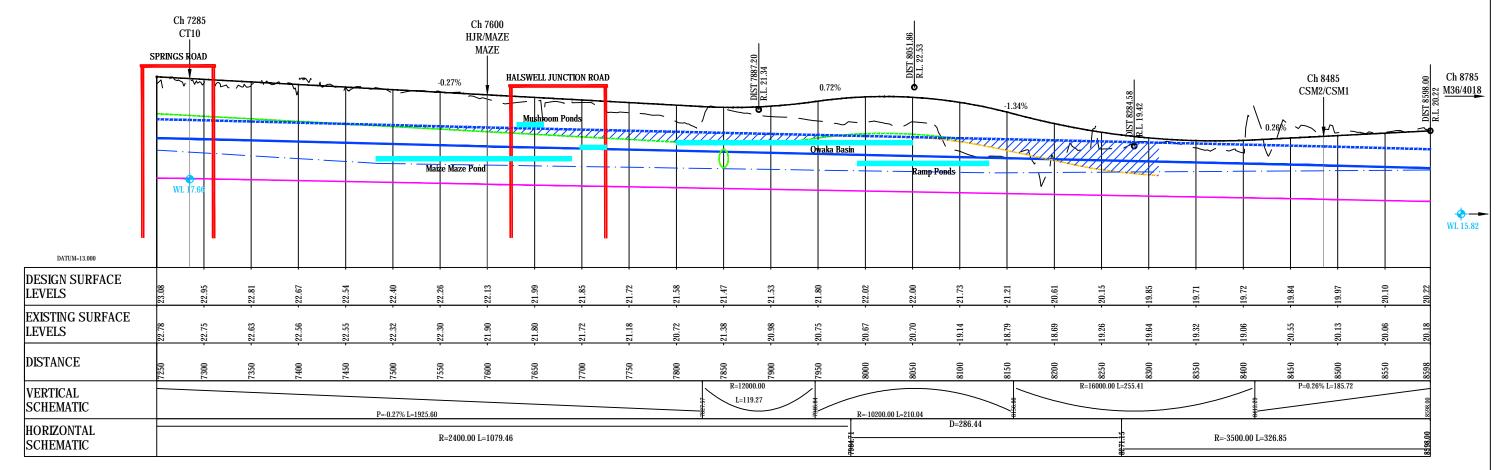




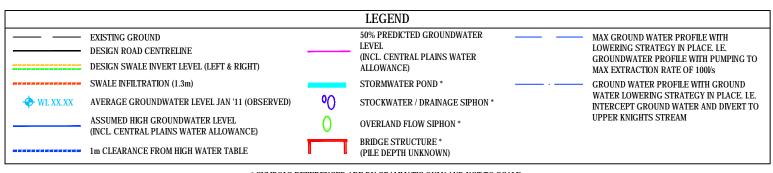
DO NOT SCALE	Drawn A. POR	TEOUS	Designed K. ATKINS	Client
This drawing has been prepared for the benefit of the NZ Transport Agency (NZTA). No liability is accepted by these companies or any	Drafting TM Check		Design TM Check	Project
employee or sub-consultant of these companies with respect to its use by any other	Approved GAP			
person. This disclaimer shall apply notwithstanding	Date 16.10).12		Title
that the drawing may be made available to	A1 Scale		This Drawing must not be	
other persons for an application for permission or approval or to fulfil a legal requirement.	A3 Scale H. 1:40	00, V.1:200	used for Construction unless signed as Approved	

NEW ZEALAND TRANSPORT AGENCY SH1 REGION 11 RP350/3.92 TO RP365/2.11 MAIN SOUTH ROAD FOUR LANING GROUNDWATER LONGITUDINAL SECTIONS

Drawing No: 62236-B-C465



SCALE HORIZ=1:2000 VERT=1:100 @ A1 SCALE HORIZ=1:4000 VERT=1:200 @ A3



ORIGINAL DRAWING IN COLOUR

 * SYMBOLS REFERENCED ARE DIAGRAMMATIC ONLY AND NOT TO SCALE

FOR CONSENT

1	FOR FURTHER INFORMATION RESPONSE	JAL	TP/DGA	GAP	09.04.13
0	FOR CONSENT	ALP	DGA	GAP	16.10.12
No	Revision Note: * indicates signatures on original issue of drawing or last revision of drawing	Drawn	Checked	Approved	Date







DO NOT SCALE	Drawn A	. PORTEOUS	Designed	K. ATKINS	Client
is drawing has been prepared for the benefit the NZ Transport Agency (NZTA). No bility is accepted by these companies or any	Drafting TM Check		Design Check	TM	Project
ployee or sub-consultant of these mpanies with respect to its use by any other	Approved	GAP			
rson. is disclaimer shall apply notwithstanding	Date	16.10.12			Title
t the drawing may be made available to	A1 Scalo		This [rawing must not be	

A3 Scale H. 1:4000, V.1:200

NEW ZEALAND TRANSPORT AGENCY
SH1 REGION 11 RP350/3.92 TO RP365/2.11
MAIN SOUTH ROAD FOUR LANING
GROUNDWATER LONGITUDINAL SECTIONS

Drawing No: 62236-B-C466