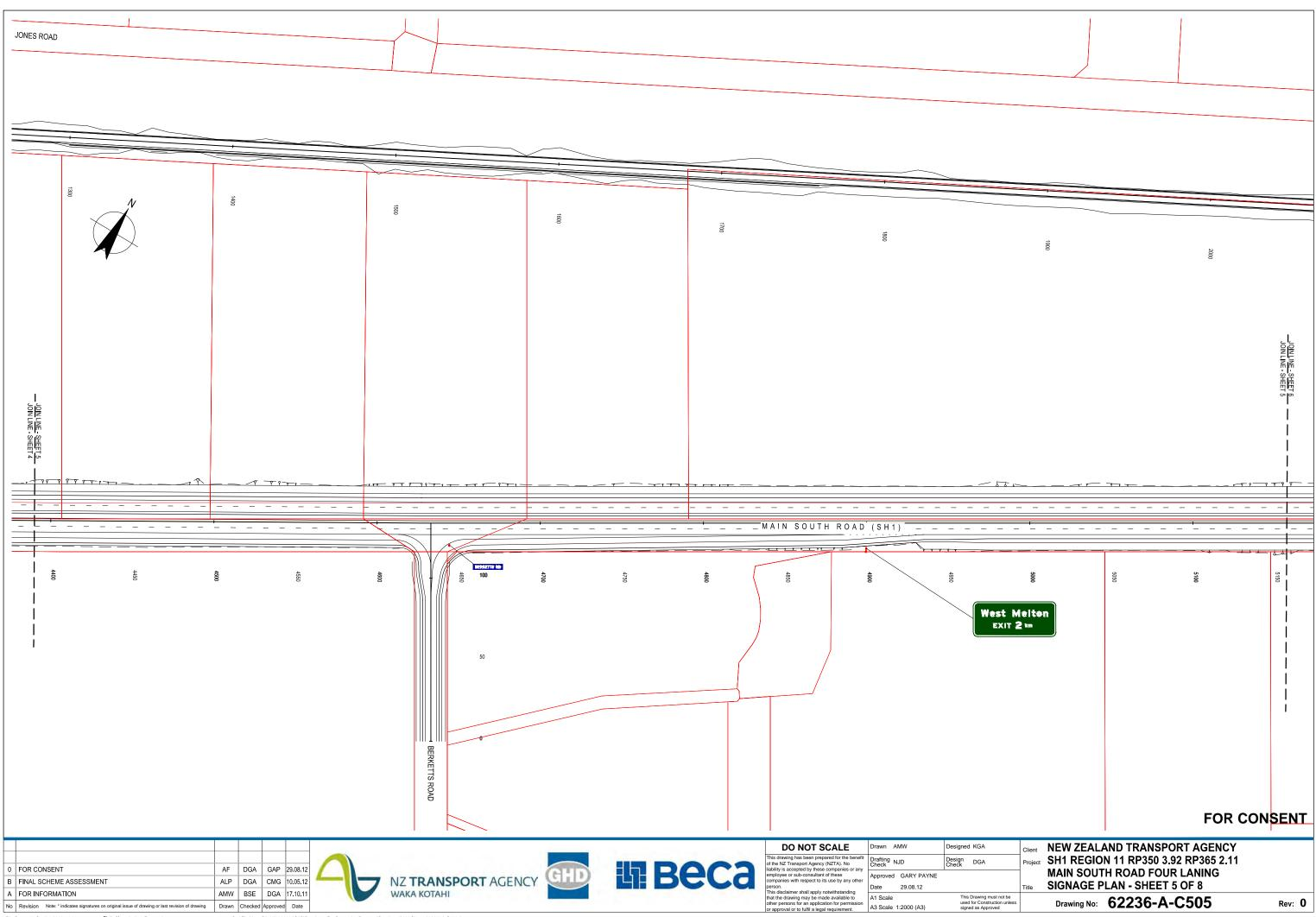


Plot Date: 17 October 2012 - 4:35 p.m. Plotted by: Andrew Francombe Cad File No: P:\339\3390691\CAD\Dra

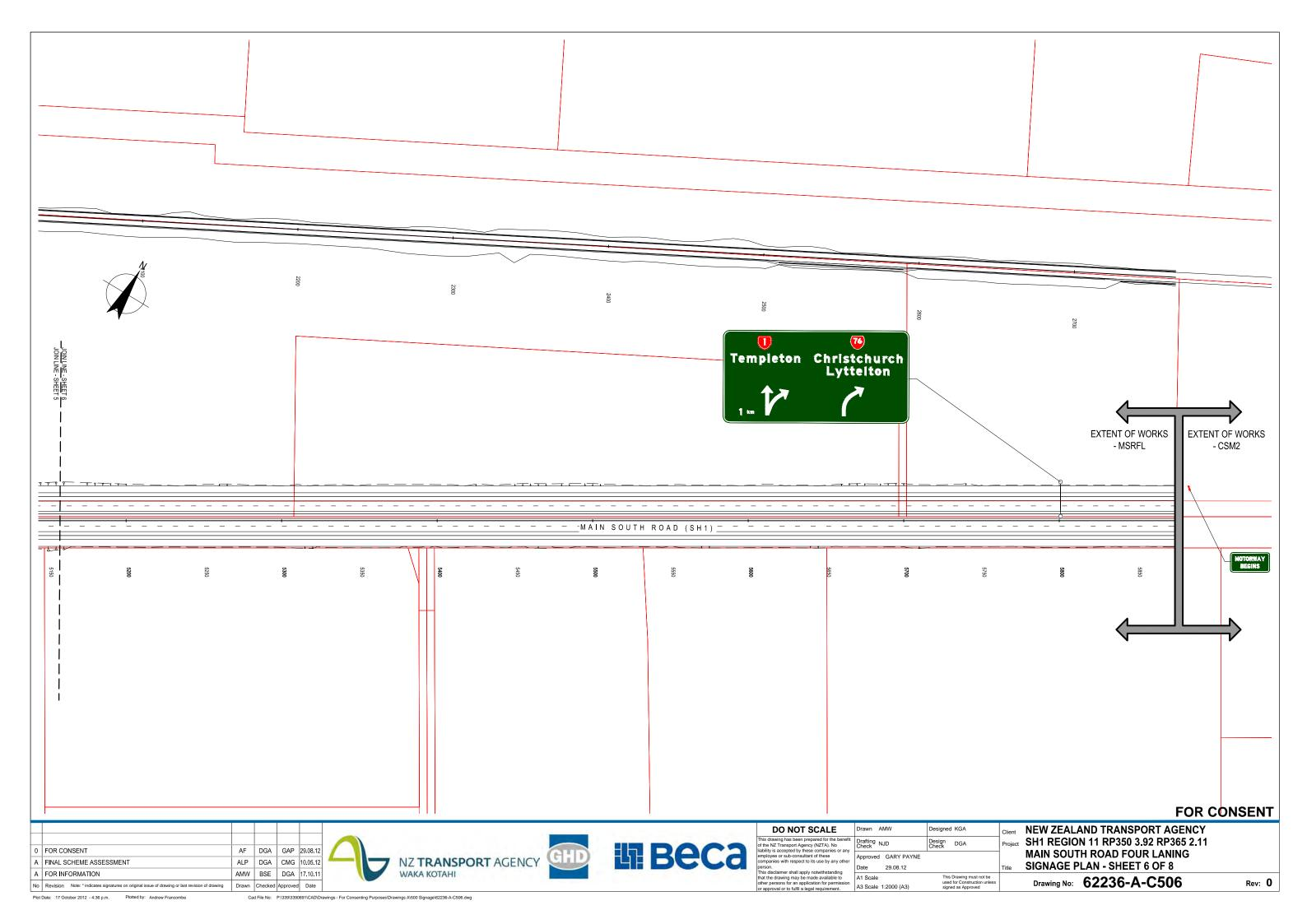
Cad File No: P:\339\3390691\CAD\Drawings - For Consenting Purposes\Drawings A\500 Signage\62236-A-C504.dwg

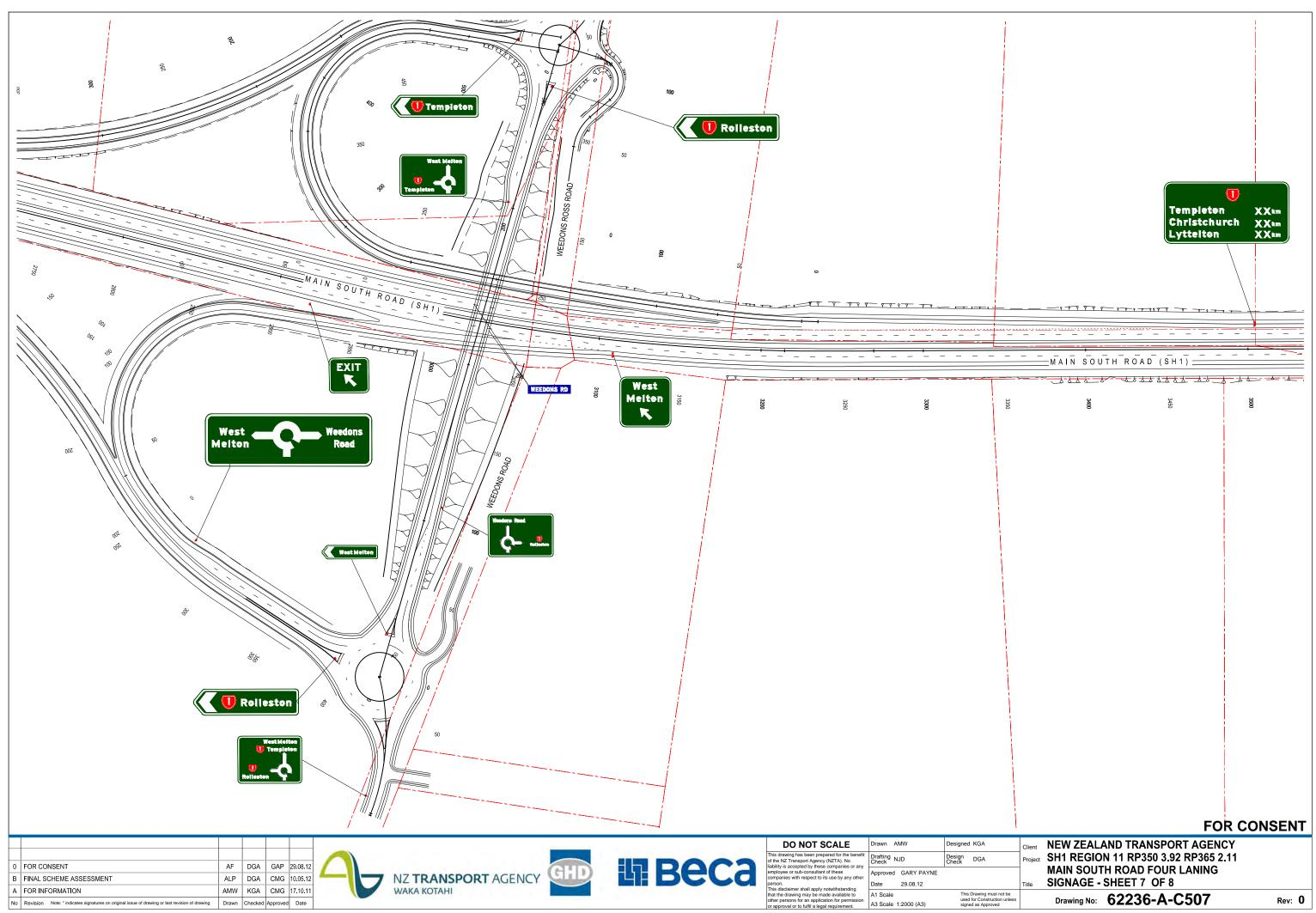
					JONES ROAD
				< ~	
			1		
			1200		
					I
		-	-		
			/ ? <u> </u>		, <u>7 98 9</u>
	<u> </u>				
		4250	4300	4350	4400
		4250	4300	4350	4400
		4250	4300	4350	4400
		4250	4300	4350	4400
		4250	4300	4350	4400
		4250	4300	4350	4400
		4259	4300	4350	4460
		4259	4300	4350	4400
		4250	4300	4350	4400
		4250	4300	4350	4400
		4250	4300	4350	4400
		4250	4300	4350	4400
		4250	4300	4350	40
		4259	4300	4350	4400
		4259	4300	4350	4400
		4259	4300	4350	4400
		4250	4300	4350	4400
		4250	4300	4350	400
		4250	400		
		4250	400		ONSENT
	Client	NEW ZEAL	AND TRANSPO	FOR C	
	Client Project	NEW ZEAL SH1 REGIO	AND TRANSPO	FOR C RT AGENCY 2 RP365 2.11	
		NEW ZEAL SH1 REGIO MAIN SOU	AND TRANSPO DN 11 RP350 3.9 TH ROAD FOUR	FOR C RT AGENCY 2 RP365 2.11 LANING	
		NEW ZEAL SH1 REGIO MAIN SOU SIGNAGE	AND TRANSPO DN 11 RP350 3.9 TH ROAD FOUR PLAN - SHEET 4	FOR C RT AGENCY 2 RP365 2.11 LANING OF 8	
t be unless	Project	NEW ZEAL SH1 REGIO MAIN SOU SIGNAGE	AND TRANSPO DN 11 RP350 3.9 TH ROAD FOUR	FOR C RT AGENCY 2 RP365 2.11 LANING OF 8	



Plotted by: Andrew Francombe Plot Date: 17 October 2012 - 4:35 p.m.

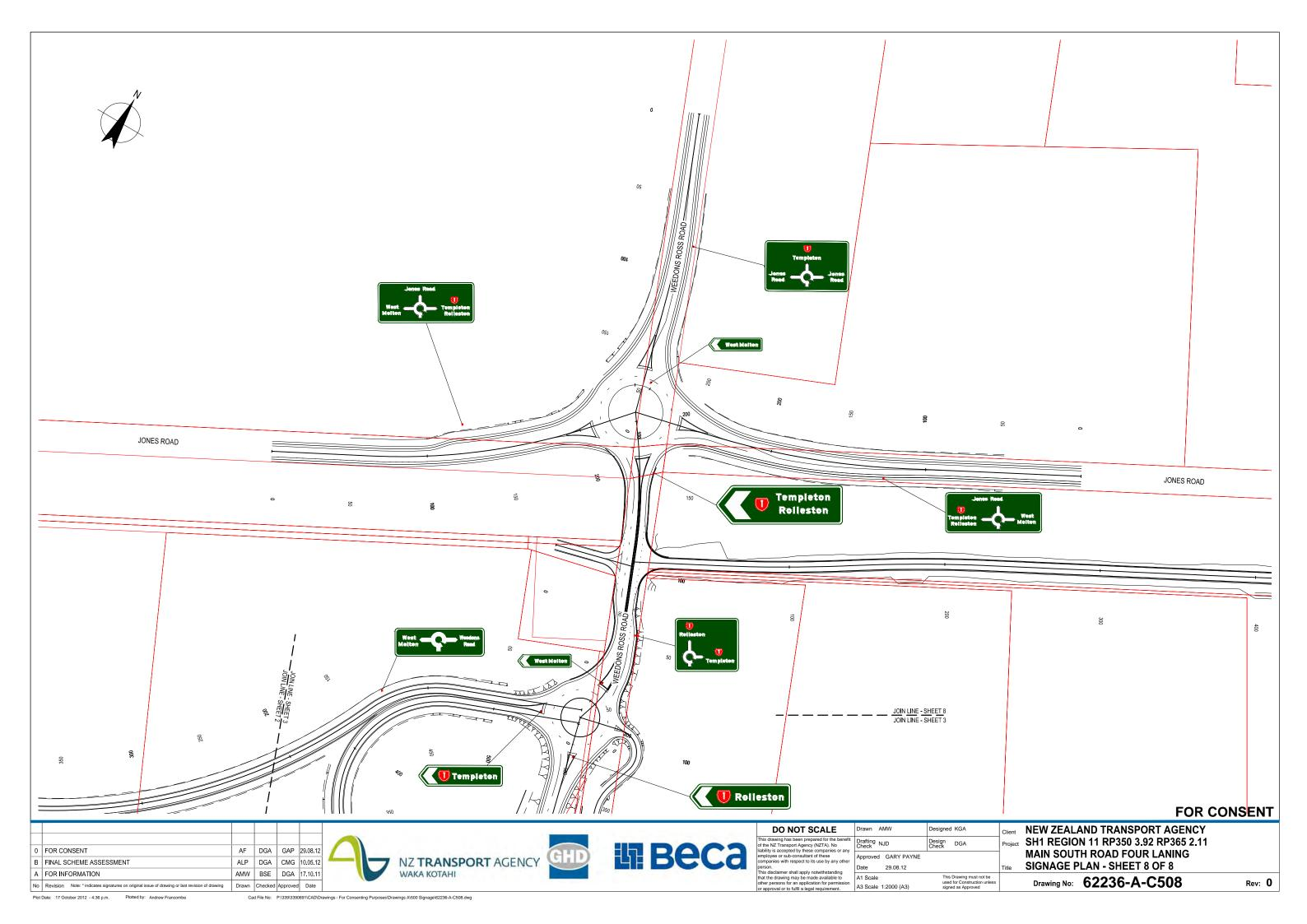
Cad File No: P:\339\3390691\CAD\Drawings - For Consenting Purposes\Drawings A\500 Signage\62236-A-C505.dwg





Plot Date: 17 October 2012 - 4:36 p.m. Plotted by: Andrew Francombe

Cad File No: P:\339\3390691\CAD\Drawings - For Consenting Purposes\Drawings A\500 Signage\62236-A-C507.dwg



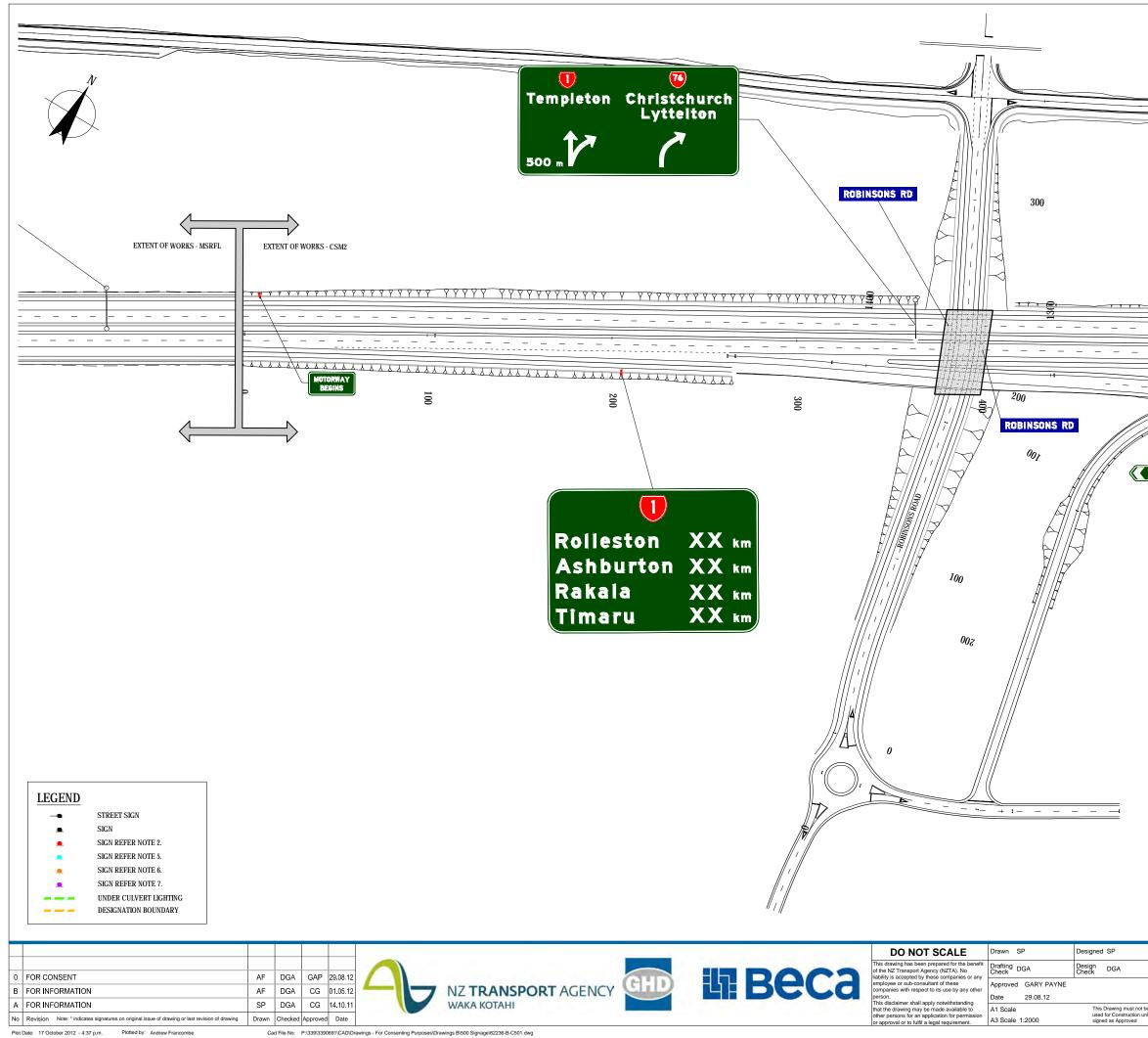
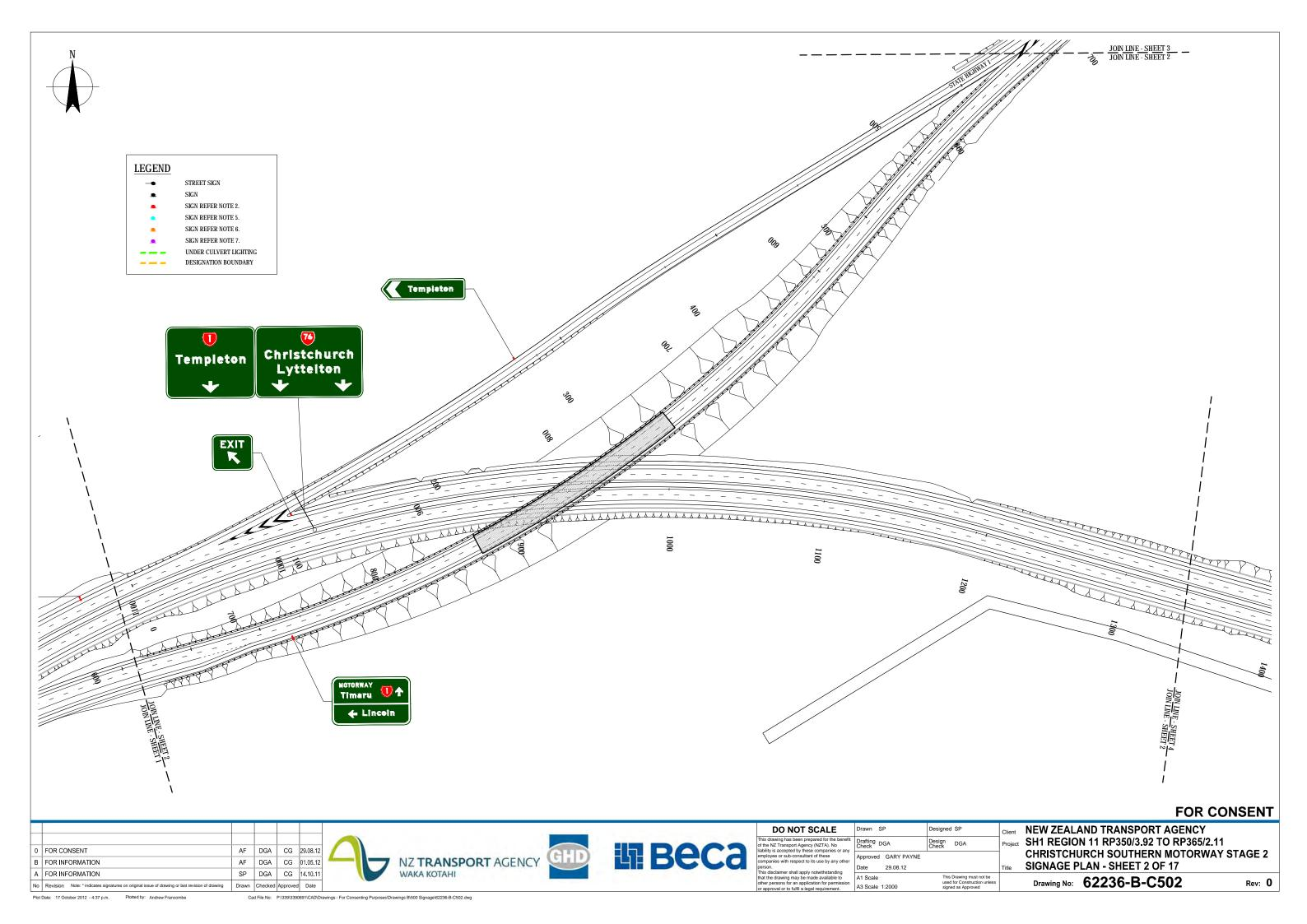
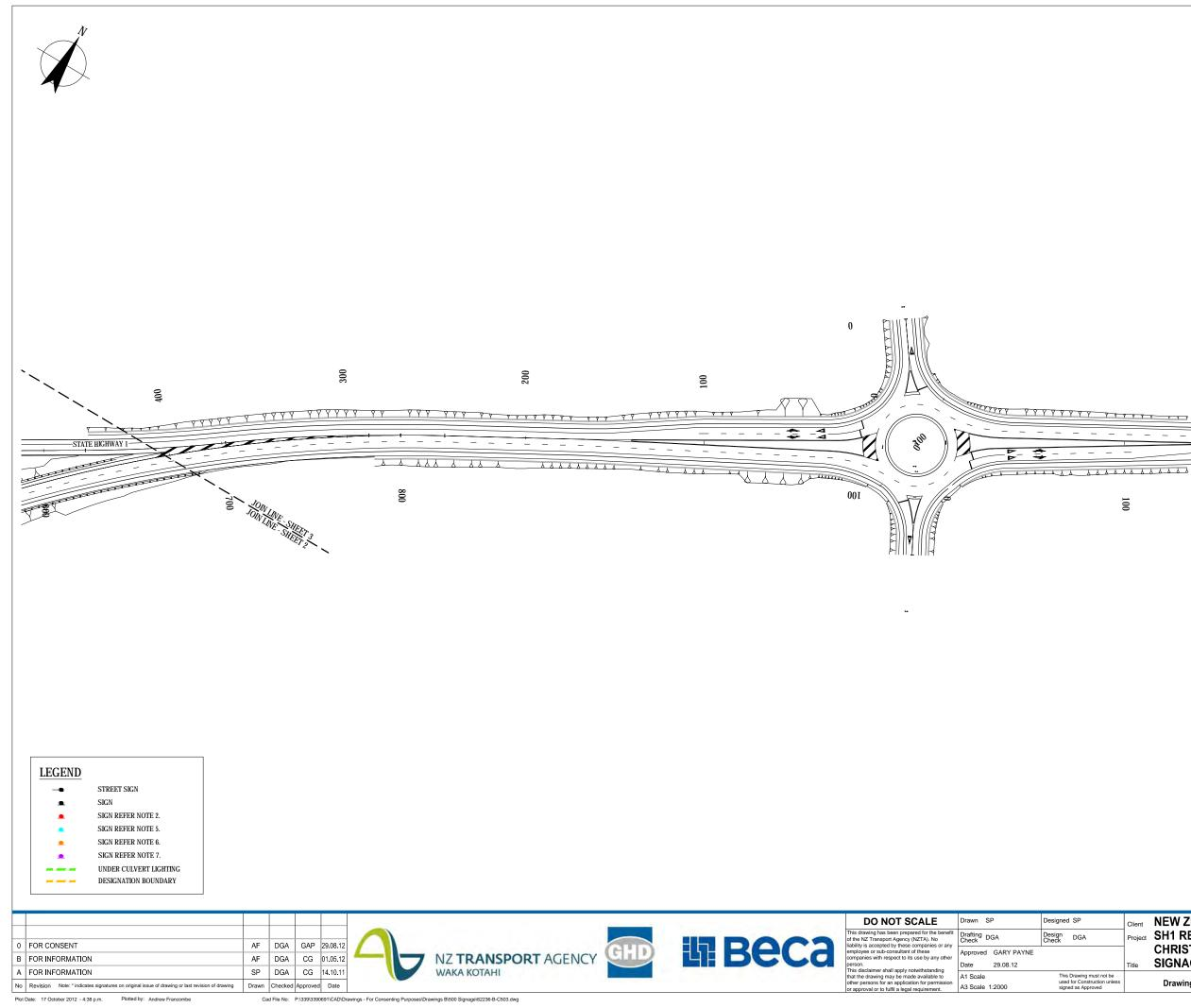


Image: Metric Schwarz S				
Image: Metric Schwarz S				
Image: Metric Schwarz S				
Image: Metric Schwarz S				
Image: Metric Schwarz S				
Image: Metric Schwarz S		$\overline{}$		
Image: Metric Schwarz S				
Image: Metric Schwarz S				
Image: Metric Schwarz S				i l
Image: Metric Schwarz S				i
Image: Metric Schwarz S				i I
Image: Metric Schwarz S				i I
Image: Metric Schwarz S			Templeton	i I
Image:			K	i l
Image:				i l
Image:				/
Image:			, i	
Image:		9 9		
Image:			8	_
FOR CONSENT Client NEW ZEALAND TRANSPORT AGENCY Project SH1 REGION 11 RP350/3.92 TO RP365/2.11 CHRISTCHURCH SOUTHERN MOTORWAY 2 The SIGNAGE PLAN - SHEET 1 OF 17				
FOR CONSENT Client NEW ZEALAND TRANSPORT AGENCY Project SH1 REGION 11 RP350/3.92 TO RP365/2.11 CHRISTCHURCH SOUTHERN MOTORWAY 2 The SIGNAGE PLAN - SHEET 1 OF 17	_	-		
FOR CONSENT Client NEW ZEALAND TRANSPORT AGENCY Project SH1 REGION 11 RP350/3.92 TO RP365/2.11 CHRISTCHURCH SOUTHERN MOTORWAY 2 The SIGNAGE PLAN - SHEET 1 OF 17				
FOR CONSENT Client NEW ZEALAND TRANSPORT AGENCY Project SH1 REGION 11 RP350/3.92 TO RP365/2.11 CHRISTCHURCH SOUTHERN MOTORWAY 2 The SIGNAGE PLAN - SHEET 1 OF 17				
FOR CONSENT Client NEW ZEALAND TRANSPORT AGENCY Project SH1 REGION 11 RP350/3.92 TO RP365/2.11 CHRISTCHURCH SOUTHERN MOTORWAY 2 The SIGNAGE PLAN - SHEET 1 OF 17		5		
FOR CONSENT Client NEW ZEALAND TRANSPORT AGENCY Project SH1 REGION 11 RP350/3.92 TO RP365/2.11 CHRISTCHURCH SOUTHERN MOTORWAY 2 The SIGNAGE PLAN - SHEET 1 OF 17		7		
FOR CONSENT Client NEW ZEALAND TRANSPORT AGENCY Project SH1 REGION 11 RP350/3.92 TO RP365/2.11 CHRISTCHURCH SOUTHERN MOTORWAY 2 The SIGNAGE PLAN - SHEET 1 OF 17		/		
FOR CONSENT Client NEW ZEALAND TRANSPORT AGENCY Project SH1 REGION 11 RP350/3.92 TO RP365/2.11 CHRISTCHURCH SOUTHERN MOTORWAY 2 The SIGNAGE PLAN - SHEET 1 OF 17	/	/		
Client NEW ZEALAND TRANSPORT AGENCY Project SH1 REGION 11 RP350/3.92 TO RP365/2.11 CHRISTCHURCH SOUTHERN MOTORWAY 2 Title SIGNAGE PLAN - SHEET 1 OF 17	Lin	ncoin	ja to	and the second second
Client NEW ZEALAND TRANSPORT AGENCY Project SH1 REGION 11 RP350/3.92 TO RP365/2.11 CHRISTCHURCH SOUTHERN MOTORWAY 2 Title SIGNAGE PLAN - SHEET 1 OF 17				
Client NEW ZEALAND TRANSPORT AGENCY Project SH1 REGION 11 RP350/3.92 TO RP365/2.11 CHRISTCHURCH SOUTHERN MOTORWAY 2 Title SIGNAGE PLAN - SHEET 1 OF 17				
Client NEW ZEALAND TRANSPORT AGENCY Project SH1 REGION 11 RP350/3.92 TO RP365/2.11 CHRISTCHURCH SOUTHERN MOTORWAY 2 Title SIGNAGE PLAN - SHEET 1 OF 17			<u>ele</u>	
Client NEW ZEALAND TRANSPORT AGENCY Project SH1 REGION 11 RP350/3.92 TO RP365/2.11 CHRISTCHURCH SOUTHERN MOTORWAY 2 Title SIGNAGE PLAN - SHEET 1 OF 17			~/~~	
Client NEW ZEALAND TRANSPORT AGENCY Project SH1 REGION 11 RP350/3.92 TO RP365/2.11 CHRISTCHURCH SOUTHERN MOTORWAY 2 Title SIGNAGE PLAN - SHEET 1 OF 17			/	
Client NEW ZEALAND TRANSPORT AGENCY Project SH1 REGION 11 RP350/3.92 TO RP365/2.11 CHRISTCHURCH SOUTHERN MOTORWAY 2 Title SIGNAGE PLAN - SHEET 1 OF 17			/	
Client NEW ZEALAND TRANSPORT AGENCY Project SH1 REGION 11 RP350/3.92 TO RP365/2.11 CHRISTCHURCH SOUTHERN MOTORWAY 2 Title SIGNAGE PLAN - SHEET 1 OF 17				
Client NEW ZEALAND TRANSPORT AGENCY Project SH1 REGION 11 RP350/3.92 TO RP365/2.11 CHRISTCHURCH SOUTHERN MOTORWAY 2 Title SIGNAGE PLAN - SHEET 1 OF 17				
Client NEW ZEALAND TRANSPORT AGENCY Project SH1 REGION 11 RP350/3.92 TO RP365/2.11 CHRISTCHURCH SOUTHERN MOTORWAY 2 Title SIGNAGE PLAN - SHEET 1 OF 17				
Client NEW ZEALAND TRANSPORT AGENCY Project SH1 REGION 11 RP350/3.92 TO RP365/2.11 CHRISTCHURCH SOUTHERN MOTORWAY 2 Title SIGNAGE PLAN - SHEET 1 OF 17				
Client NEW ZEALAND TRANSPORT AGENCY Project SH1 REGION 11 RP350/3.92 TO RP365/2.11 CHRISTCHURCH SOUTHERN MOTORWAY 2 Title SIGNAGE PLAN - SHEET 1 OF 17				
Client NEW ZEALAND TRANSPORT AGENCY Project SH1 REGION 11 RP350/3.92 TO RP365/2.11 CHRISTCHURCH SOUTHERN MOTORWAY 2 Title SIGNAGE PLAN - SHEET 1 OF 17				
Client NEW ZEALAND TRANSPORT AGENCY Project SH1 REGION 11 RP350/3.92 TO RP365/2.11 CHRISTCHURCH SOUTHERN MOTORWAY 2 Title SIGNAGE PLAN - SHEET 1 OF 17				
Client NEW ZEALAND TRANSPORT AGENCY Project SH1 REGION 11 RP350/3.92 TO RP365/2.11 CHRISTCHURCH SOUTHERN MOTORWAY 2 Title SIGNAGE PLAN - SHEET 1 OF 17				
Client NEW ZEALAND TRANSPORT AGENCY Project SH1 REGION 11 RP350/3.92 TO RP365/2.11 CHRISTCHURCH SOUTHERN MOTORWAY 2 Title SIGNAGE PLAN - SHEET 1 OF 17				
Client NEW ZEALAND TRANSPORT AGENCY Project SH1 REGION 11 RP350/3.92 TO RP365/2.11 CHRISTCHURCH SOUTHERN MOTORWAY 2 Title SIGNAGE PLAN - SHEET 1 OF 17				
Client NEW ZEALAND TRANSPORT AGENCY Project SH1 REGION 11 RP350/3.92 TO RP365/2.11 CHRISTCHURCH SOUTHERN MOTORWAY 2 Title SIGNAGE PLAN - SHEET 1 OF 17				
Client NEW ZEALAND TRANSPORT AGENCY Project SH1 REGION 11 RP350/3.92 TO RP365/2.11 CHRISTCHURCH SOUTHERN MOTORWAY 2 Title SIGNAGE PLAN - SHEET 1 OF 17				
Client NEW ZEALAND TRANSPORT AGENCY Project SH1 REGION 11 RP350/3.92 TO RP365/2.11 CHRISTCHURCH SOUTHERN MOTORWAY 2 Title SIGNAGE PLAN - SHEET 1 OF 17				
Client NEW ZEALAND TRANSPORT AGENCY Project SH1 REGION 11 RP350/3.92 TO RP365/2.11 CHRISTCHURCH SOUTHERN MOTORWAY 2 Title SIGNAGE PLAN - SHEET 1 OF 17				
Client NEW ZEALAND TRANSPORT AGENCY Project SH1 REGION 11 RP350/3.92 TO RP365/2.11 CHRISTCHURCH SOUTHERN MOTORWAY 2 Title SIGNAGE PLAN - SHEET 1 OF 17				
Client NEW ZEALAND TRANSPORT AGENCY Project SH1 REGION 11 RP350/3.92 TO RP365/2.11 CHRISTCHURCH SOUTHERN MOTORWAY 2 Title SIGNAGE PLAN - SHEET 1 OF 17				
Client NEW ZEALAND TRANSPORT AGENCY Project SH1 REGION 11 RP350/3.92 TO RP365/2.11 CHRISTCHURCH SOUTHERN MOTORWAY 2 Title SIGNAGE PLAN - SHEET 1 OF 17				
Client NEW ZEALAND TRANSPORT AGENCY Project SH1 REGION 11 RP350/3.92 TO RP365/2.11 CHRISTCHURCH SOUTHERN MOTORWAY 2 Title SIGNAGE PLAN - SHEET 1 OF 17				
Client NEW ZEALAND TRANSPORT AGENCY Project SH1 REGION 11 RP350/3.92 TO RP365/2.11 CHRISTCHURCH SOUTHERN MOTORWAY 2 Title SIGNAGE PLAN - SHEET 1 OF 17				
Client NEW ZEALAND TRANSPORT AGENCY Project SH1 REGION 11 RP350/3.92 TO RP365/2.11 CHRISTCHURCH SOUTHERN MOTORWAY 2 Title SIGNAGE PLAN - SHEET 1 OF 17				
Client NEW ZEALAND TRANSPORT AGENCY Project SH1 REGION 11 RP350/3.92 TO RP365/2.11 CHRISTCHURCH SOUTHERN MOTORWAY 2 Title SIGNAGE PLAN - SHEET 1 OF 17			FOR CON	SENT
Project SH1 REGION 11 RP350/3.92 TO RP365/2.11 CHRISTCHURCH SOUTHERN MOTORWAY 2 Title SIGNAGE PLAN - SHEET 1 OF 17		Client		
CHRISTCHURCH SOUTHERN MOTORWAY 2 Title SIGNAGE PLAN - SHEET 1 OF 17				
	F	Project		
Drawing No: 62236-B-C501 Rev: 0	F	Project	CHRISTCHURCH SOUTHERN MOTORWAY 2	
	т		CHRISTCHURCH SOUTHERN MOTORWAY 2 SIGNAGE PLAN - SHEET 1 OF 17	
			CHRISTCHURCH SOUTHERN MOTORWAY 2 SIGNAGE PLAN - SHEET 1 OF 17	Rev: 0



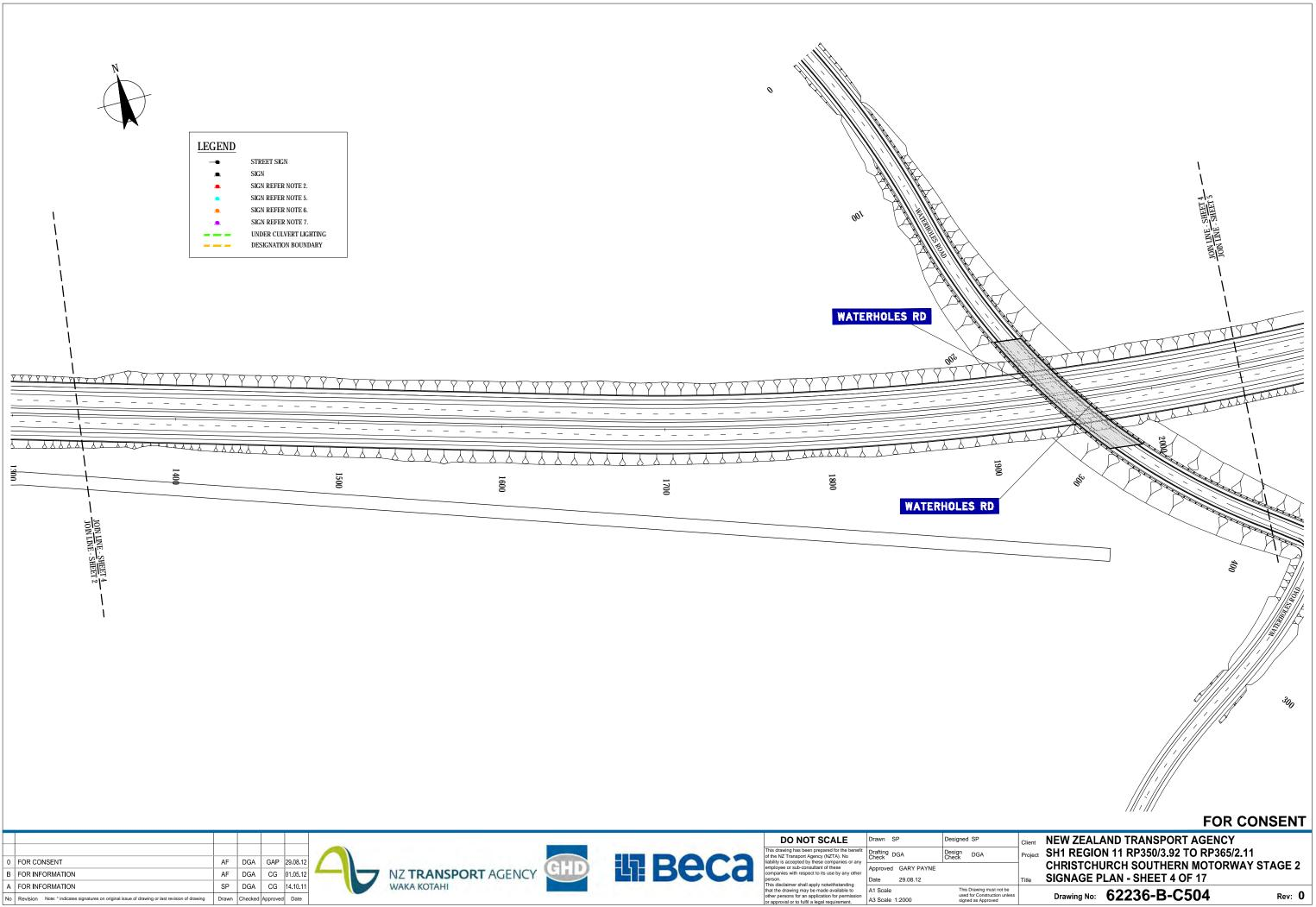


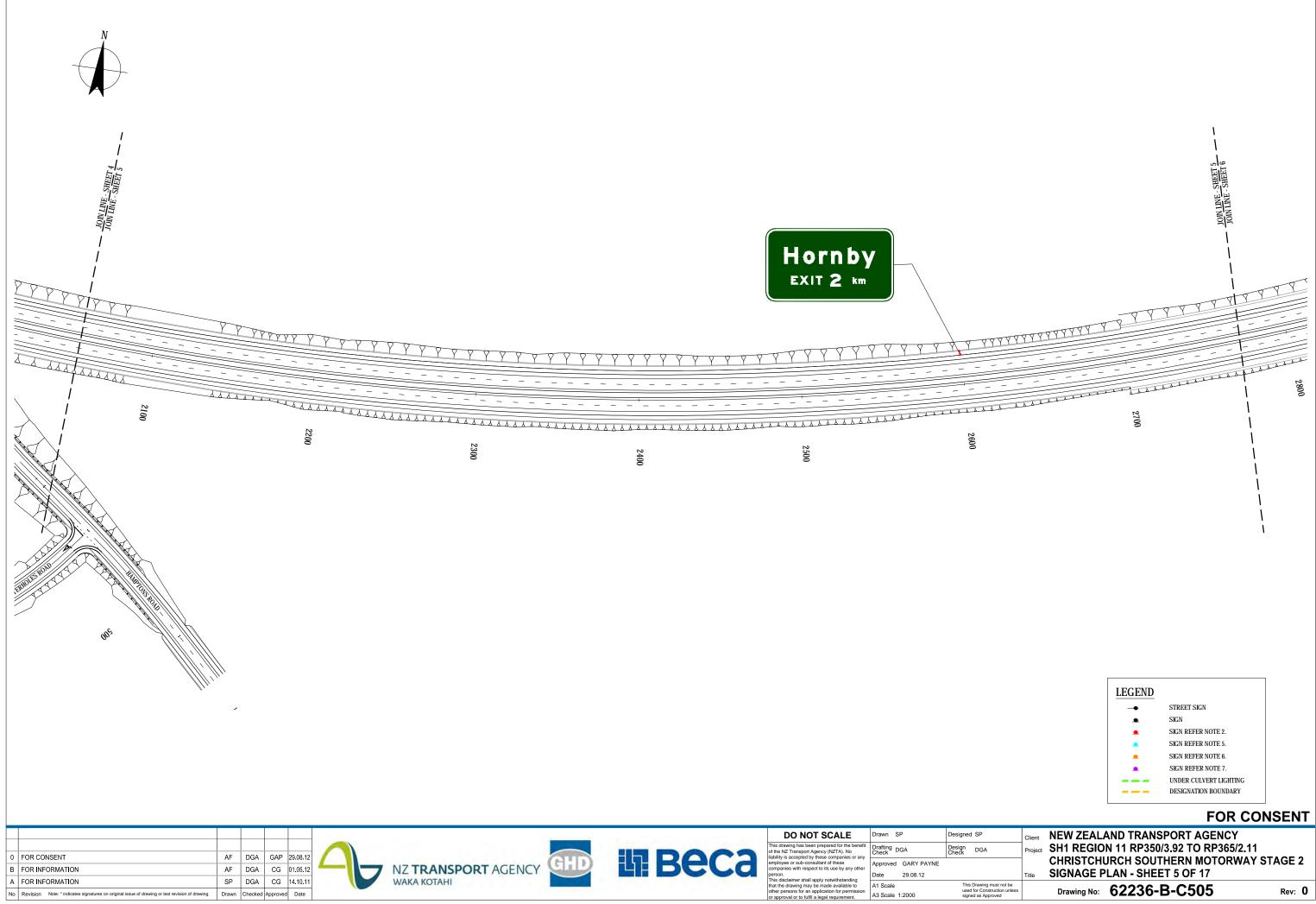
		FOR CONSENT
	Client	NEW ZEALAND TRANSPORT AGENCY
	Project	SH1 REGION 11 RP350/3.92 TO RP365/2.11
		CHRISTCHURCH SOUTHERN MOTORWAY STAGE 2
	Title	SIGNAGE PLAN - SHEET 3 OF 17
ot be unless		Drawing No: 62236-B-C503 Rev: 0

200

_

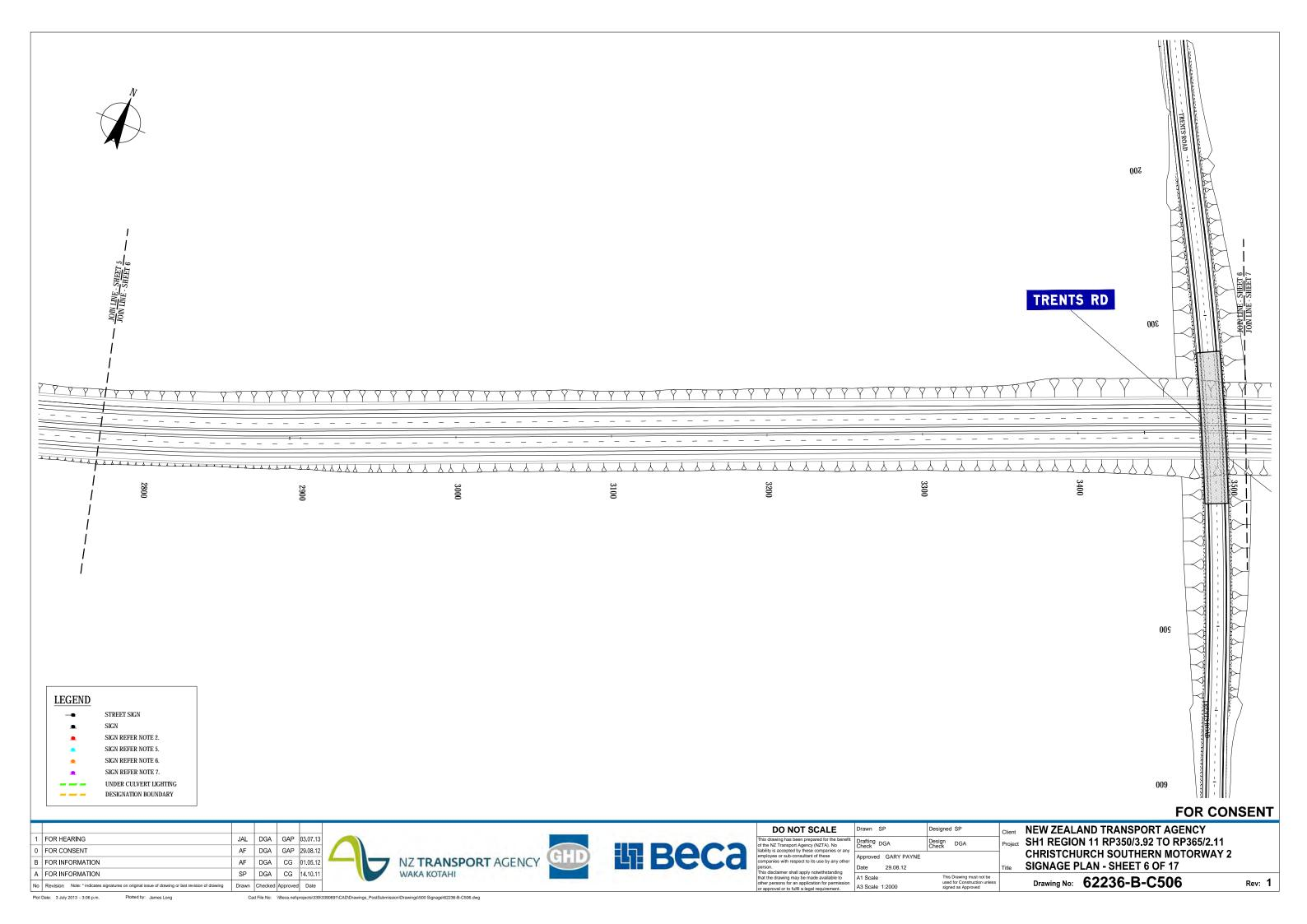
100

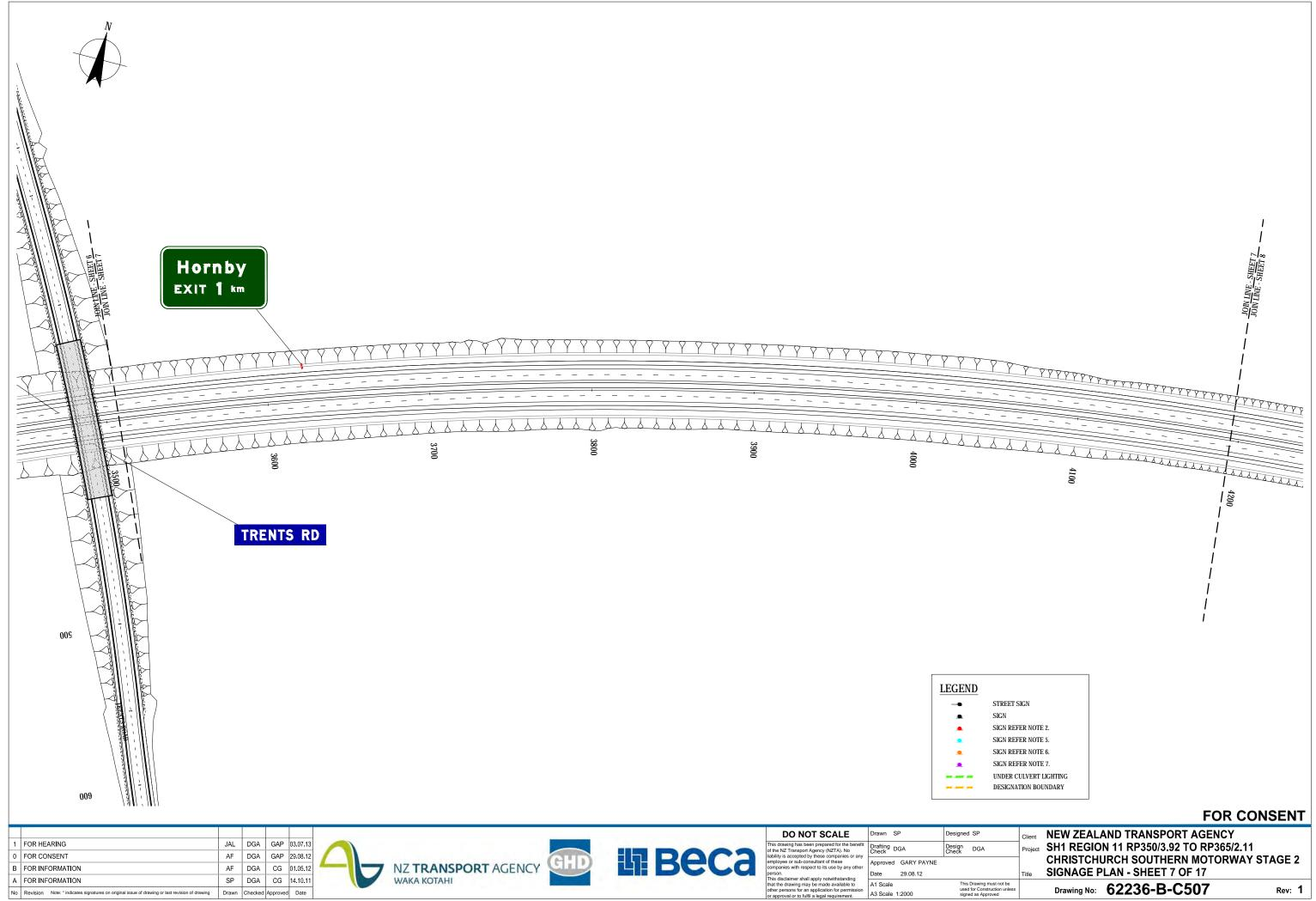




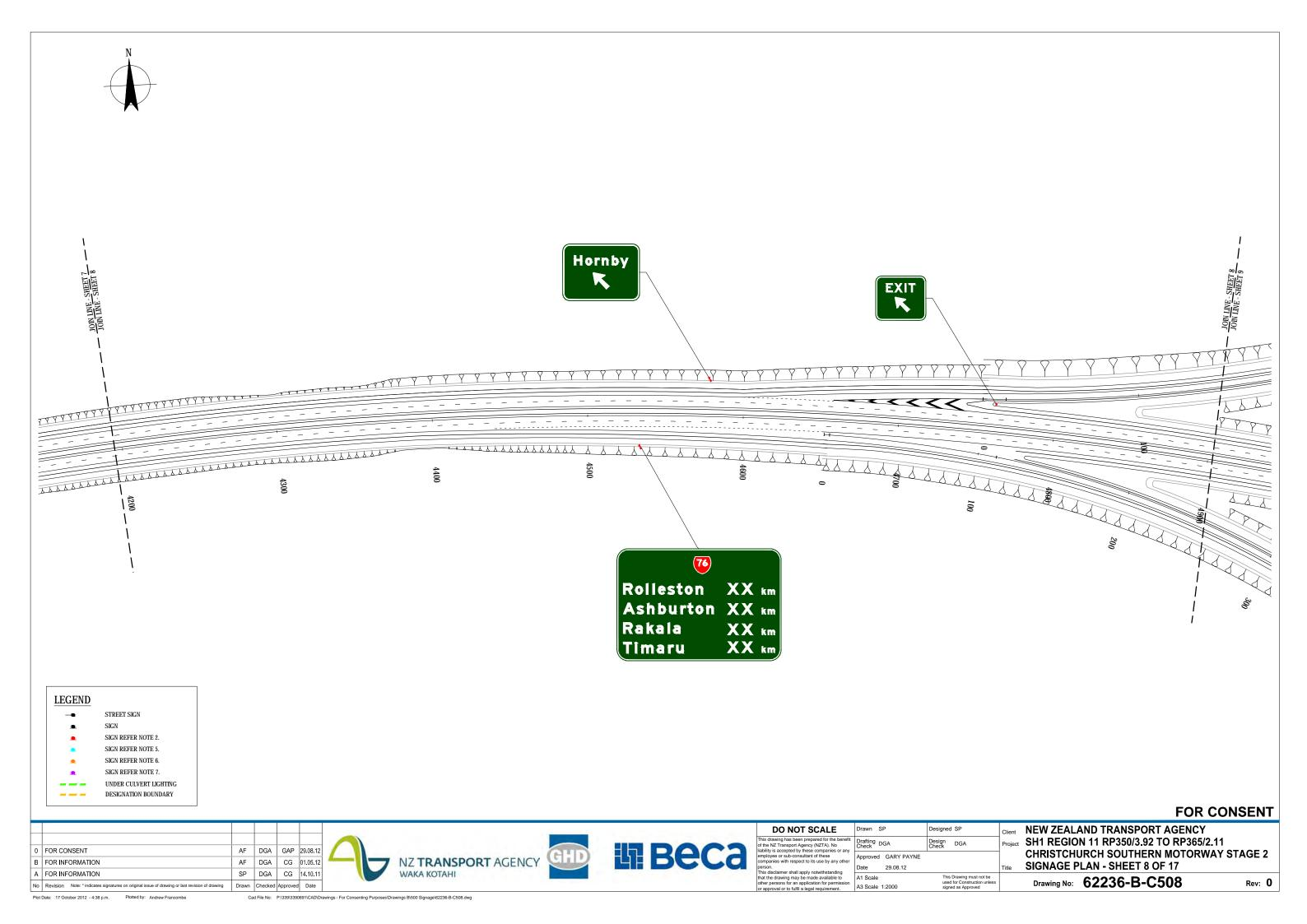
Plot Date: 17 October 2012 - 4:38 p.m. Plotted by: Andrew Francombe

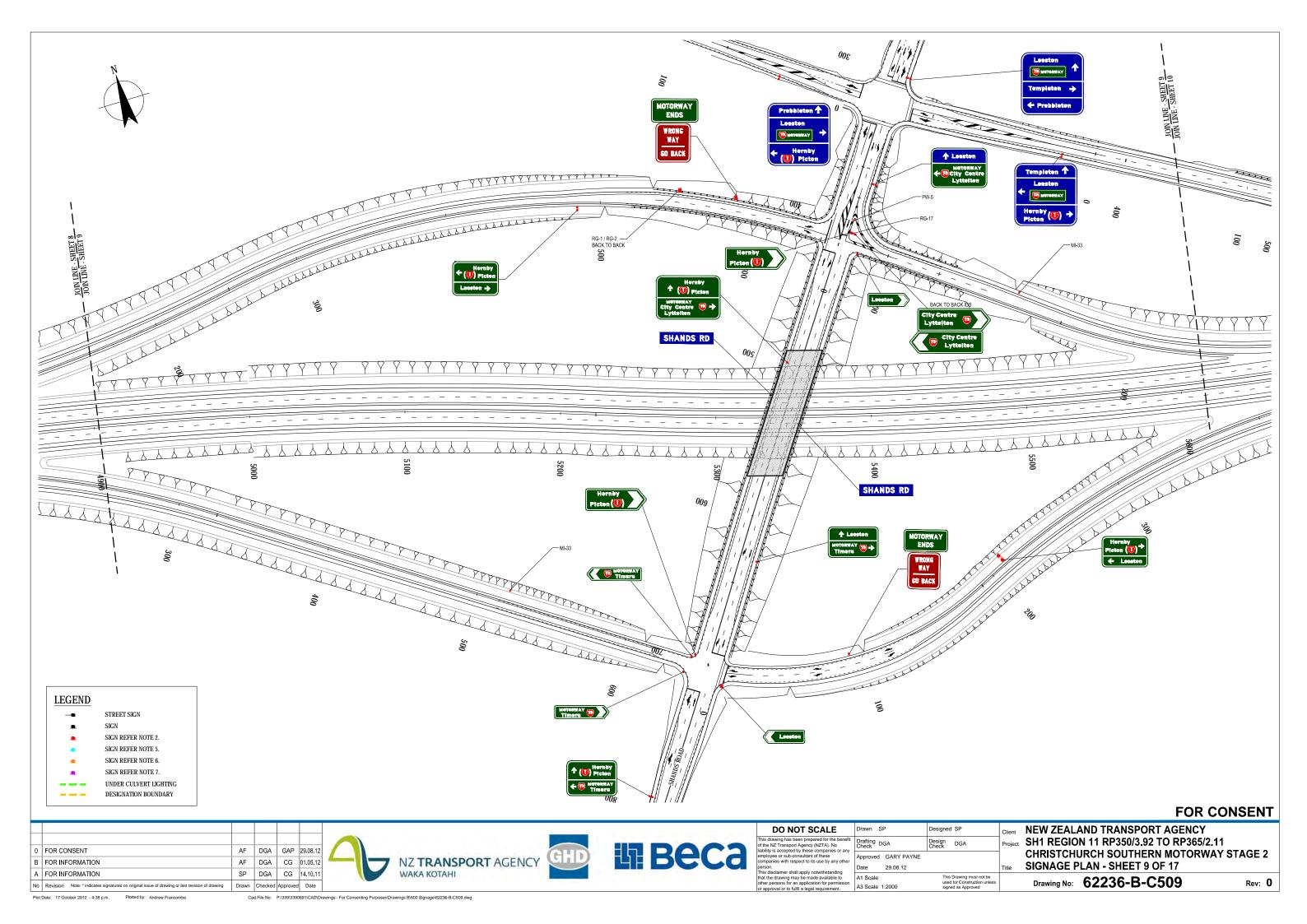
Cad File No: P:\339\3390691\CAD\Drawings - For Consenting Purposes\Drawings B\500 Signage\62236-B-C505.dwg

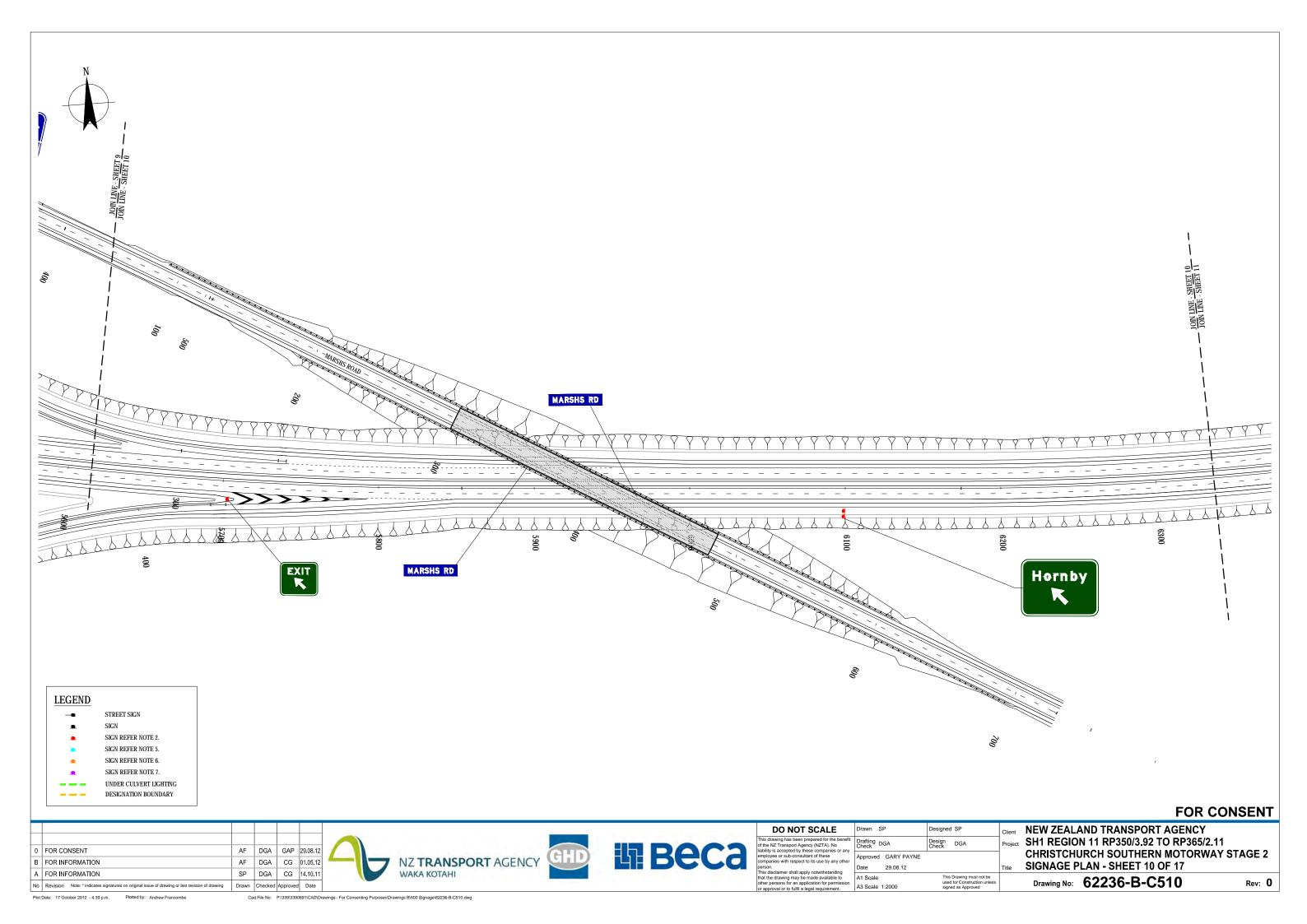


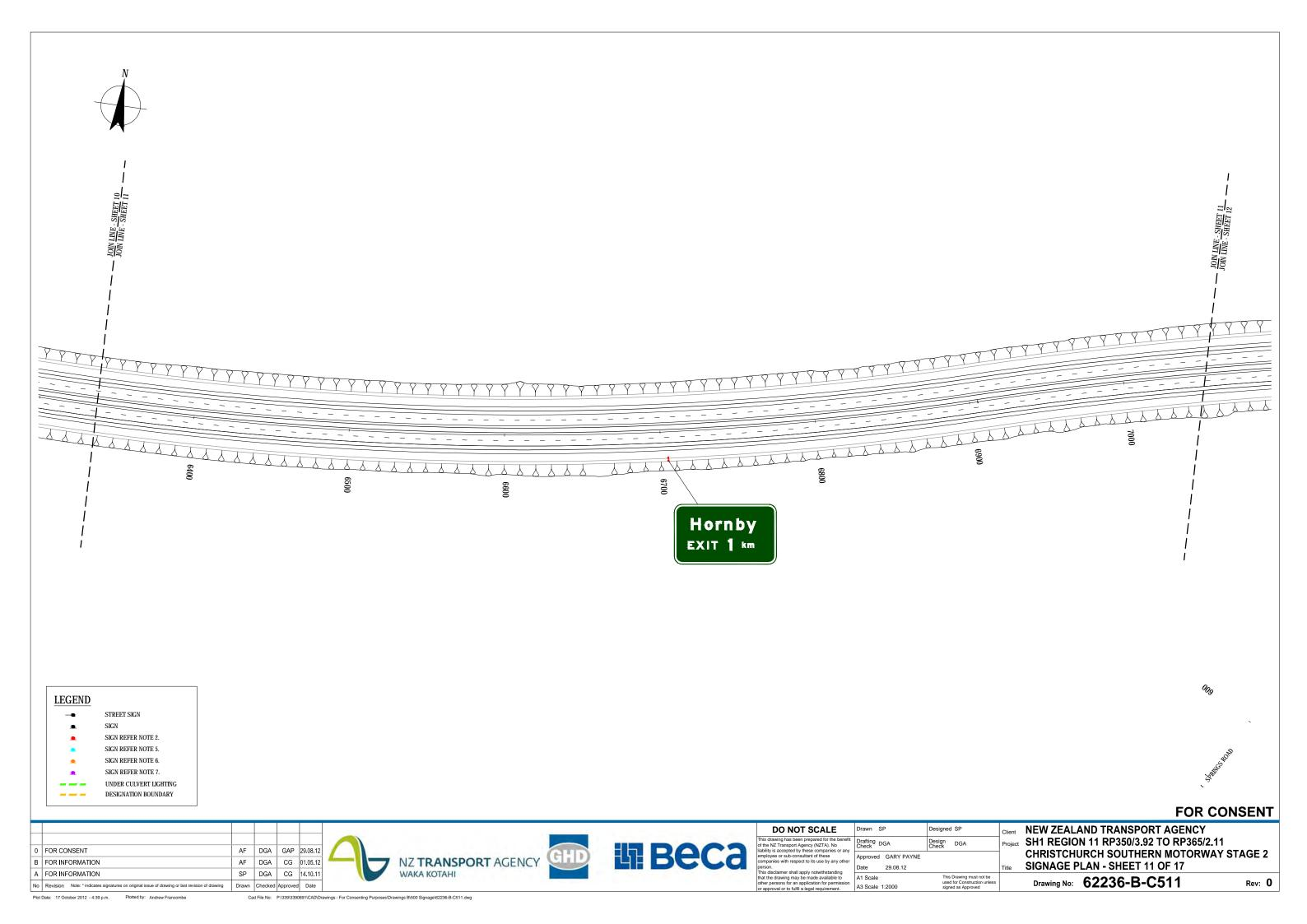


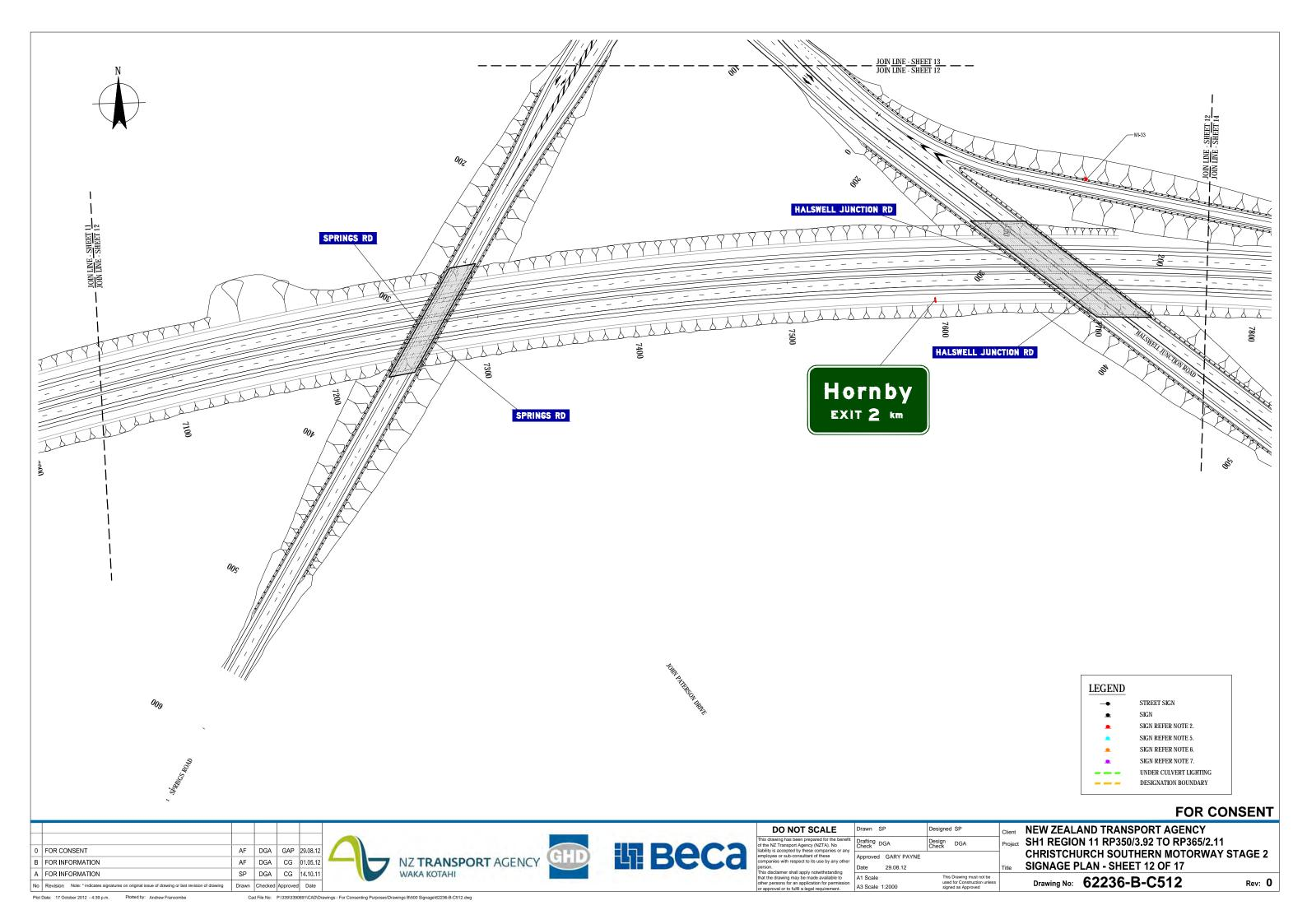
Cad File No: \\Beca.net\projects\339\3390691\CAD\Drawings_PostSubmission\Drawings\500 Signage\62236-B-C507.dwg

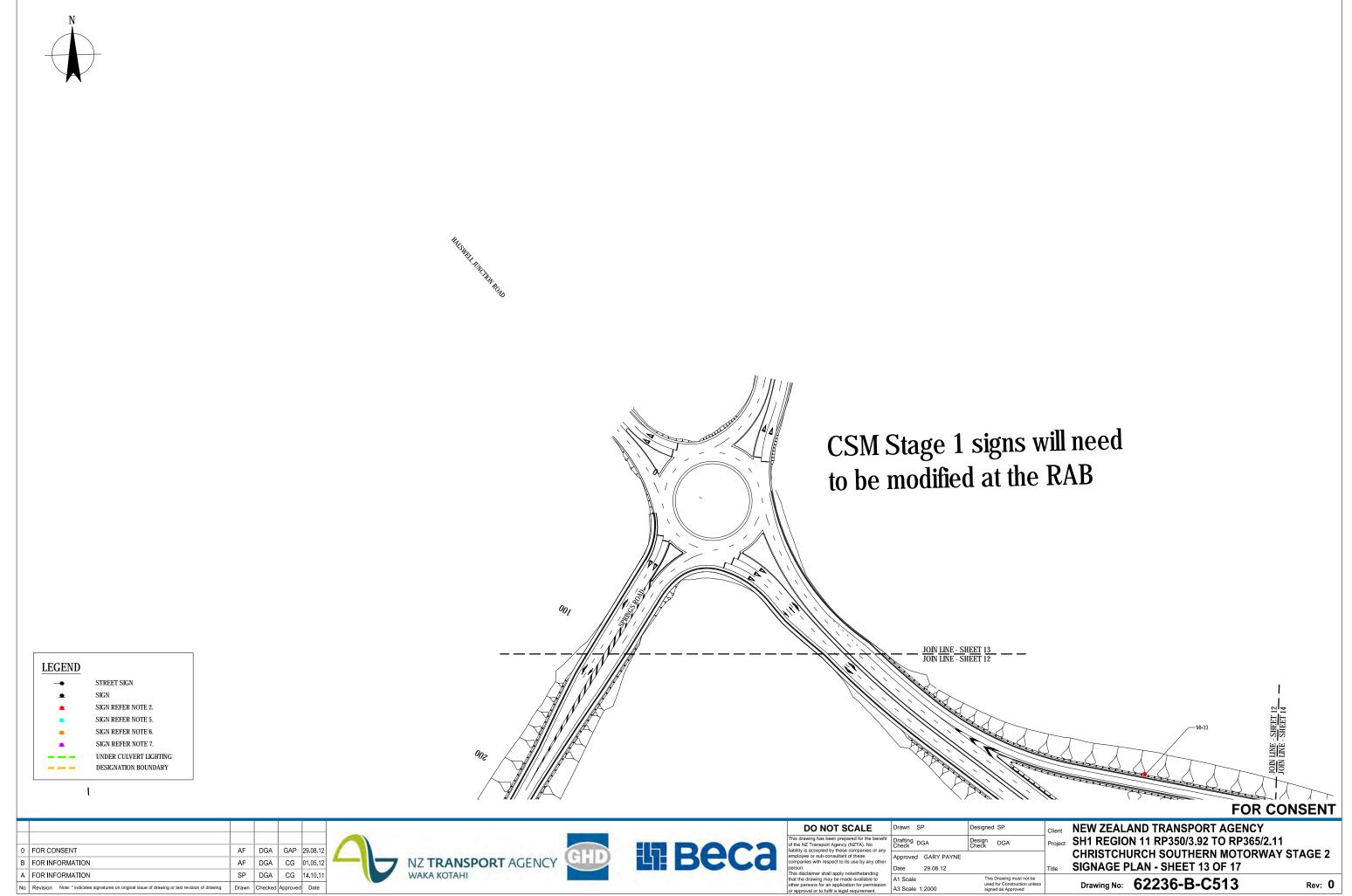




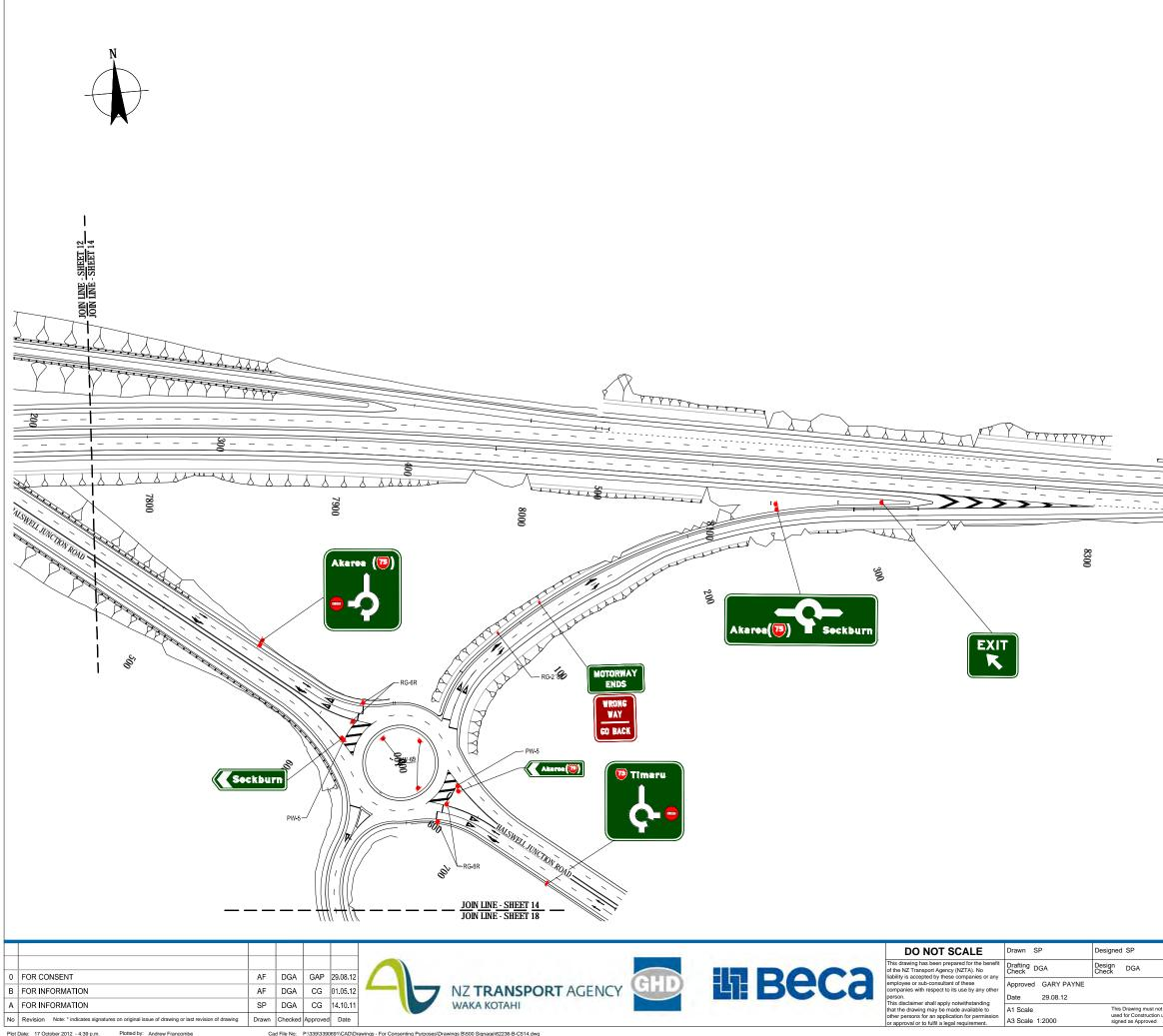








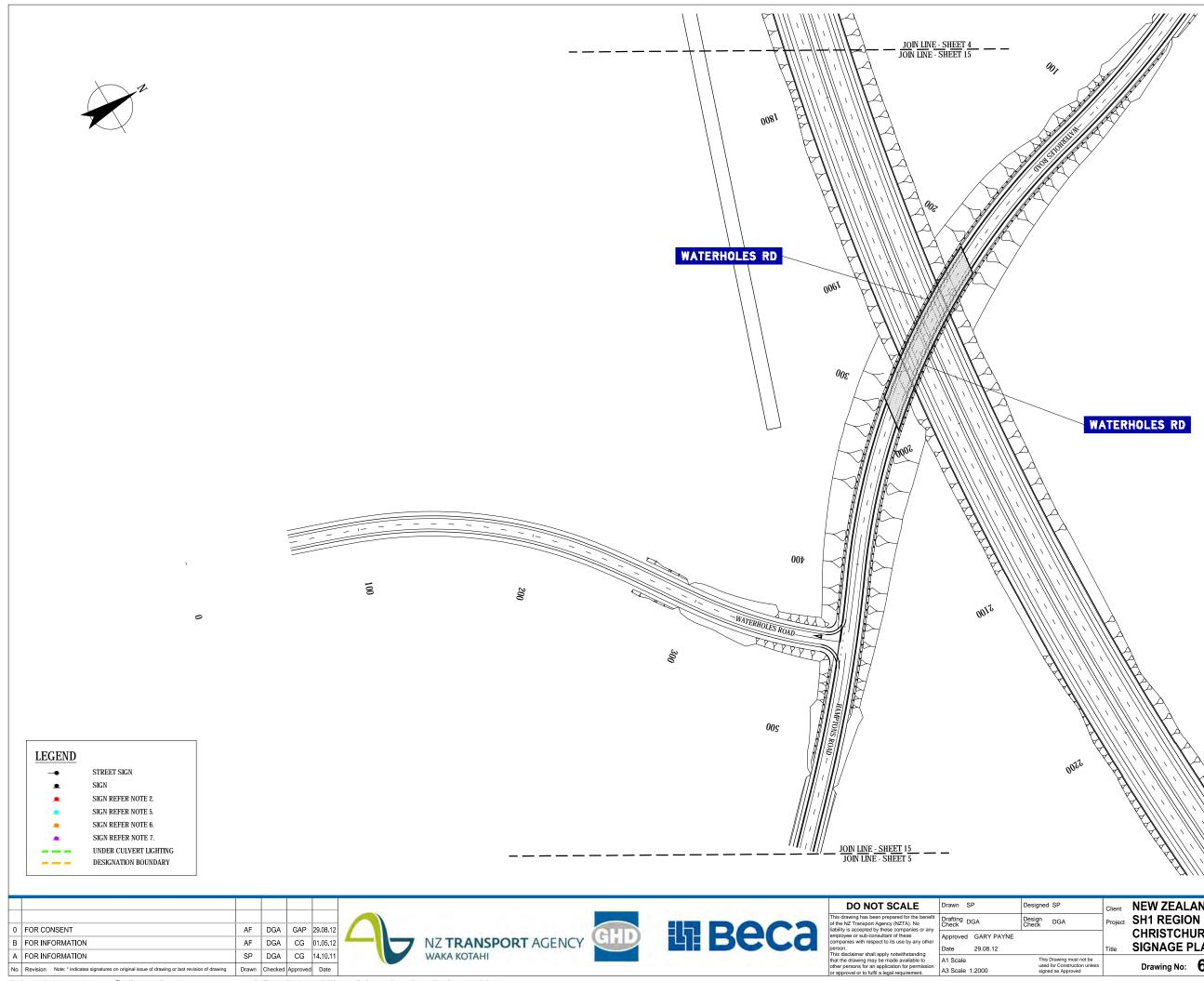
Cad File No: P:\339\3390691\CAD\Drawings - For Consenting Purposes\Drawings B\500 Signage\62236-B-C513.dwg



Plotted by: Andrew Francombe

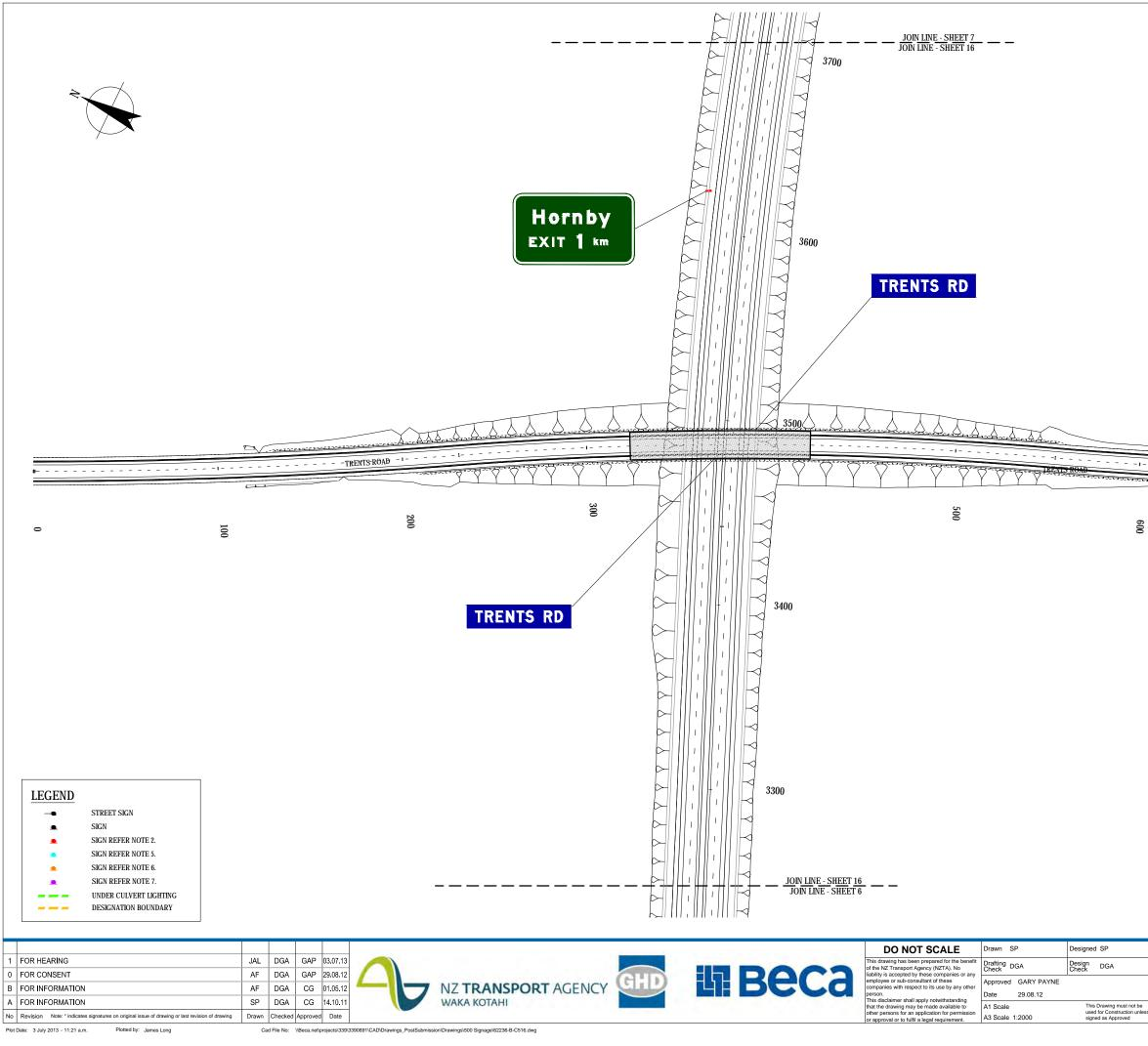
Cad File No: P:\339\3390691\CAD\Drawings - For Consenting Purposes\Drawings B\500 Signage\62236-B-C514.dwg

			/ Y Y Y Y Y
	8400		8500
	LEGEND -•	STREET SIGN SICN	
		SIGN REFER NOTE 2. SIGN REFER NOTE 5. SIGN REFER NOTE 6. SIGN REFER NOTE 7. UNDER CULVERT LIGHTING	
		NSPORT AGENCY	ONSENT
CHRISTC Title SIGNAGE	HURCH SO PLAN - SH	50/3.92 TO RP365/2.1 UTHERN MOTORWA EET 14 OF 17	STAGE 2
Unless Drawing N	62236	6-B-C514	Rev: 0



Cad File No: P:\339\3390691\CAD\Drawings - For Consenting Purposes\Drawings B\500 Signage\62236-B-C515.dwg

Λ	\backslash				
$\langle \rangle$	A				
, //	MA.				
// /		À			
///	",///	B			
, //	$\langle , $				
	, NN (
$\lambda / $]/ ']]				
Å	/ ///,		\backslash		
``	E J]//	1//////////	A		
	Þ	()) • ////, ///	\mathbb{K}		
	ł	$\mathbf{A}^{(1)}$			
			A		
		×			
		EJ///	AIII + IIII +		
		FI//	H + , 	\setminus	
				FOR	CONSENT
	Client		AND TRANSPO		
	Project		N 11 RP350/3.9		
	Title		URCH SOUTHE PLAN - SHEET		AT STAGE 2
be inless			62236-B-		Rev: 0
		514.1.1.9 110.			

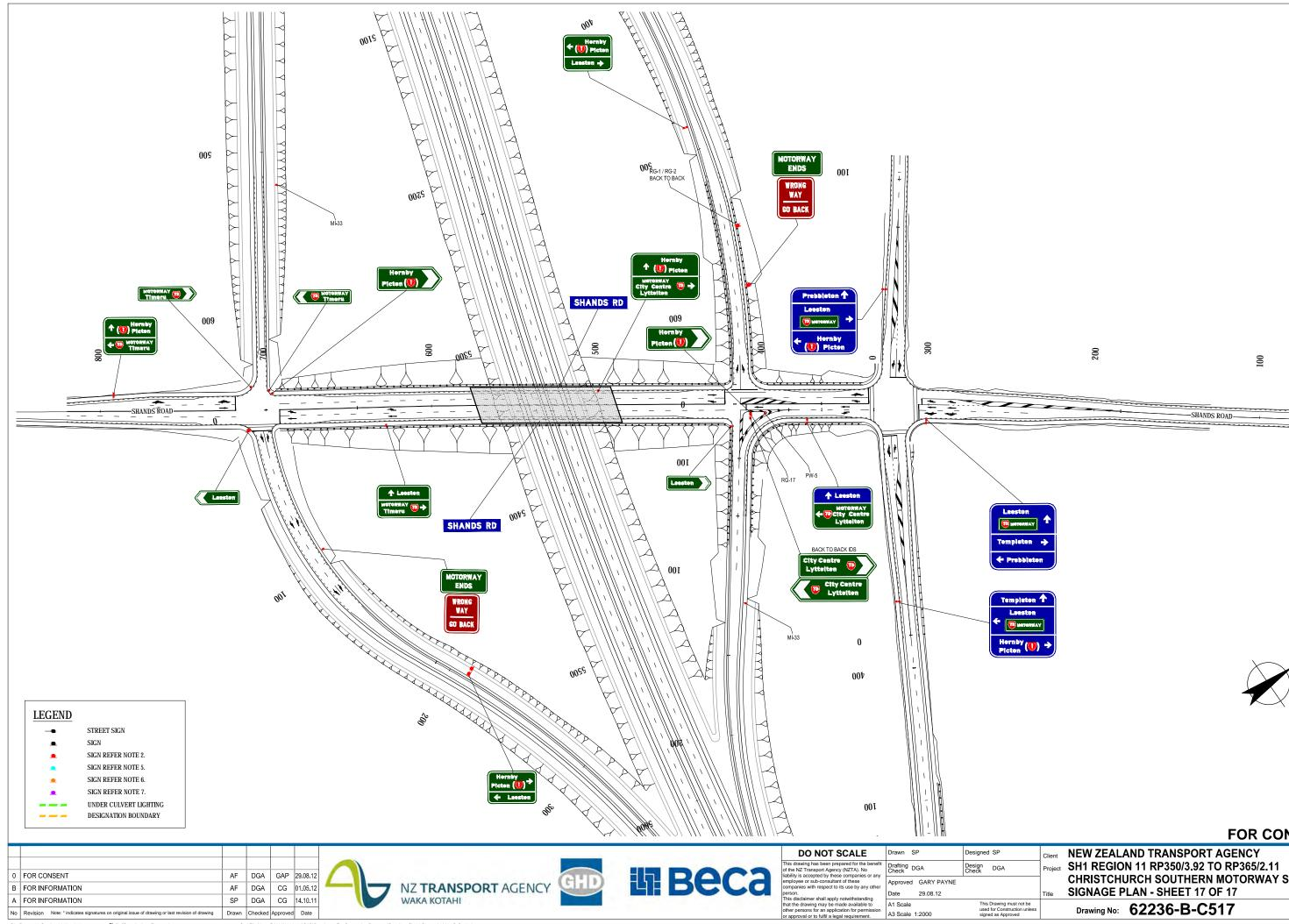


	\sim	=
1		
		-

FOR CONSENT

	Client	NEW ZEAL	AND TRANSPORT AGENCY	
	Project	SH1 REGIO	N 11 RP350/3.92 TO RP365/2	.11
		CHRISTCH	JRCH SOUTHERN MOTORW	AY STAGE 2
	Title	SIGNAGE P	LAN - SHEET 16 OF 17	
e less		Drawing No:	62236-B-C516	Rev: 1

700



Plotted by: Andrew Francombe Plot Date: 17 October 2012 - 4:40 p.m.

Cad File No: P:\339\3390691\CAD\Drawings - For Consenting Purposes\Drawings B\500 Signage\62236-B-C517.dwg

			FOR CC	DNSENT
	Client	NEW ZEAL	AND TRANSPORT AGENCY	
	Project	SH1 REGIO	N 11 RP350/3.92 TO RP365/2.11	
		••••••••	JRCH SOUTHERN MOTORWAY	STAGE 2
	Title	SIGNAGE P	LAN - SHEET 17 OF 17	
t be unless		Drawing No:	62236-B-C517	Rev: 0

200

100

.